

REFERENCES

Architective 2015. Building Construction Standards for South Africa. 1st ed.

Architecture Sans Frontieres International (updated July 31, 2012.). Discrimination & Theoretical Frameworks. In Challenging Practice: Essentials for the Social Production of Habitat (chapters 2 & 9).

Awan, N, Schneider T & Till, J. 2011. Spatial Agency: Other ways of doing architecture. Routledge Press

Bader, V. S. 2014. From Italy to Brazil: From Vernacular Building to Modern Architecture. Lina Bo Bardi 100.

Berlin: Hatje Cantz Verlag

Ballard, R, Hamann, C, Joseph, K, Mkhize, T. 2019. Social Cohesion in Gauteng. Gauteng City-Region Observatory (GCRO).

Becerra Santacruz, A. 2010. Architecture of Scarcity. PhD thesis: University of Sheffield.

Calame, J & Charlesworth, E. 2009. Divided Cities: Belfast, Beirut, Jerusalem, Monster, and Nicosia.

Philadelphia: University of Pennsylvania Press.

Chalmers University of Technology & University of Pretoria. 2020. ukuDoba Methodology.

City of Tshwane 2007. Guidelines for the design and costruction of water and sanitation systems. Pretoria: City of Tshwane.

City of Tshwane 2018. Regionalized Municipal Spatial Development Framework: Region 6. Pretoria: City of Tshwane.

Climate-Data 2021. Climate of Pretoria, South Africa. Accessed via https://en.climate-data.org/africa/south-africa/gauteng/pretoria-154/

Cordell, T. 2019. Retrospective Peter Barber. *The Architectural Review,* (6):98-108.

Daoud, A. 2010. Robbins and Malthus on scarcity, abundance, and sufficiency: the missing sociocultural element. The American Journal of Economics and Sociology, 69(4):1206-1229.

Dodman, D., Leck, H., Rusca, M. & Colenbrander, S. 2011. African Urbanisation and Urbanism: Implications for risk accumulation and reduction. International Journal of Disaster Risk Reduction, 26:7-15.

Du Plessis, C. & Peres, E. 2013. The threat of slow changing disturbances to the resilience of African cities. *Proceedings: CIB World Building Congress*, 5-10 May, Brisbane, Australia.

Friedman, Y. 2012. *Architecture without building*.

Chatou: cneai=.

Guba, E.G. & Lincoln. Y.S. 1988. Do inquiry paradigms imply inquiry methodologies? In D.M. Fetterman. (ed.) Qualitative approaches to evaluation in education: The silent scientific revolution: 89-115, London, Praeger.

Guedon, J. 1977. Michel Foucault: the knowledge of power and the power of knowledge. *Bulletin of the History of Medicine*, 51(2):245-277.

Hamann, C. 2015. Socio-spatial change in the post-apartheid City of Tshwane Metropolitan Municipality, South Africa. Masters Dissertation: University of Pretoria.

Hamdi, N. 2010. The place-maker's guide to building community. 1st ed.

London: Earthscan.

Harries, K. 1982. Building and the terror of time. *The Yale Architectural Journal*, 19:59-69.

Harvey, D. 2008. The Right to the City. *New Left Review*, 53(5):23-40.

Heidegger, M. 1993. Building Dwelling Thinking. *Basic Writings*: 343-364.

Herr, C. M. 2017. Action Research as a Research Method in Architecture and Design. Department of Architecture, Xi'an Jiaotong-Liverpool University.

Hillgren, P, Seravalli, A, Emilson, A. 2011. Prototyping and infrastructuring in design for social innovation. *CoDesign*, 7(3-4):169-183.

Horn, A. 2020. Growth, exclusion and vulnerability: evaluation of the sociospatial transformation of post-apartheid Pretoria-Tshwane (South Africa). Boletín de la Asociación de Geógrafos Españoles, (87).

Howard, Z. & Somerville, M. M. 2014. A comparative study of two design charrettes: implications for codesign and participatory action research. *CoDesign*, 10(1):46-62.

Janse Van Rensburg, A. 2009. Comparing altars and agendas - using architecture to unite?. *SAJAH*, 24(1):33-49.

Jordaan, J. 2015. Constructing Place: towards a phenomenological framework for architecture in the twenty-first century. PhD thesis: University of Pretoria.

Katumba, S, Cheruiyot, K, Mushongera, D. 2019. Spatial Change in the Concentration of Multidimensional Pverty in Gauteng, South Africa: Evidence from Quality of Life Survey Data. Social Indicators Research, 145:95-115, Springer Nature.

Kivunja, C. & Kuyini, AB. 2017. Understanding and Applying Research Paradigms in Educational Contexts. International Journal of Higher Education 6(5)26-41.

Landman, K. 2004. Gated communities in South Africa: The challenge for spatial planning and land use management. TPR, 75(2):151-172.

Landman, K. 2006. Privatising public space in post-apartheid South African cities through neighbourhood enclosures. GeoJournal, 66:133-146.

Lee, Y. 2008. Design participation tactics: the challenges and new roles for designers in the co-design process. CoDesign, 4(1):31-50.

Lèfebvre, H. 1968. Le droit a la ville. Paris: Anthropos.

Lianto, F. 2019. Grounded Theory Methodology in Architectural Research. Journal of Physics: IOP Conference Serries, 1179 012102.

Martens, D. M. 2015. Research and Evaluation in Education and Psychology. 4th Edition. Los Angeles: Sage. Mashika, _. 2019. _____

Mehrotra, R. 2020. *Kinetic City*. ORO Editions.

Mollard, M. 2019. Revisit Aranya low-cost housing. The Architectural Review, (6):114-123.

Moreleta Park Integration Project. 2020a. Moreletapark Integration Project_ Phase 1 -Community Mapping. Pretoria: University of Pretoria.

OMM Design Workshop. 2007. The Sophia Grey Lecture. Architecture South Africa, 2007, (1):14-21.

Pallasmaa, J. 2000. Hapticity and time: notes on fragile architecture. The Architectural Review, 207(1239):78-84.

Peberdy, S, Harrison, P, Dinath, Y. 2017. *Uneven Spaces: Core and Periphery in the Gauteng City-Region*. Gauteng City-Region Observatory (GCRO).

Philip, K. 2014. A History of Townships in South Africa, from Mahajan, S, ed. 2014. Economics of South African Townships: Special Focus on Diepsloot. World Bank Studies. Washington, DC: World Bank: 31-49.

Pieterse, E. 2011. Rethinking African urbanism from the slum. Cities, health, and well-being conference Hong Kong, November 2011.



Republic of South Africa, 1993. Occupational Health and Safety Act, Act 85 of 1993.

Republic of South Africa. 1996. Constitution of the Republic of South Africa, Act 108 of 1996.

Richard, H. 2019. What Kind of Research is Research through Design? The International Association of Societies of Design Research Conference 2019, Manchester School of Art.

Salat, S. 2011. Cities and Forms: On Sustainable *Urbanism*. Trieste: Graphart Printing. Urban Morphology Laboratory.

Saldana, J. 2013. The Coding Manual For Qualitative Researchers. SAGE Publications Ltd.

SANRAL 2013. Drainage Manual. 6th ed. Pretoria: SANRAL.

Schneider, T. & Till, J. 2009. Beyond Discourse: Notes on Spatial Agency. Footprint, 4:97-111.

Schulze, N.E., Maharaj, M., Lynch, S.D., Howe, B.J. and Melvil-Thomson, B. 2001. South African Atlas of Agrohydrology and Climatology. CSIR. Accessed via: http://fred.csir. co.za/project/tmg/agrohydrology atlas/atlas toc.htm

Sennet, R. 2009. The craftsman.

London: Penguin.

Simone, A. 2005. The Right to the City. Interventions, 7(3):321-325.

Strauss, M. and Liebenberg, S. 2014. Contested spaces: housing rights and evictions law in post-apartheid South Africa. Planning Theory, 13(4):428-448.

Till, J. 2014. Scarcity and Agency. Journal of Architectural Education, 68(1):9-11.

United Nations Human Settlements Programme, 2003. The Challenge of Slums: Global Report on Human Settlements

Vaajakallio, K. & Mattelmaki, T. 2014. Design games in codesign: as a tool, a mindset and a structure. CoDesign, 10(1):63-77.

Veikos, C. 2014. The Hands of the People: Sesc Pompeia. Lina Bo Bardi 100.

Berlin: Hatje Cantz Verlag

Williams, R. J. 2009. Brazil. 1st edition. London: Reaktion.

Xenos, N. 1989. Scarcity and Modernity. 1st ed. London and New York: Routledge.



LIST OF FIGURES

Figure 0.1: (cover page) Architecture of Scarcity (Author 2021).

Figure 0.2: (background) Activate the wall (Author 2021).

Figure 0.3: (above) Position and Situation (Author 2021).

Figure 0.4: (right) Summary of Issues (Author 2021).

Figure 0.5: (previous page) collage of theoretical exploration (Author 2021).

Figure 0.6: (right) Theoretical sketch of architectural approach (Author 2021).

Figure 1.0.1: (right) Boundary wall in Cemetery View, Moreleta Park (Author 2020).

Figure 1.1.1: (below) View of gated communities from Plastic View informal settlement, Moreleta Park (Kriek 2021).

Figure 1.2.1: (below) Poetry displayed on the wall of a home in Plastic View, Moreleta Park (Herbst 2021).

Figure 1.3.1: (below) Claim street in Johannesburg under violence by allegedly Zuma supporters (Muchave 2021).

Figure 1.3.2: (right) The relationship between scarcity and the making of our cities (Author 2021).

Figure 1.3.3: (right) Sophiatown removals (Schadeberg b. 1931; printed in 1999).

Figure 1.3.4: (far right) Standard pattern sequence of division (Author 2021, after Calame & Charlesworth 2012:205-236).

Figure 1.3.5a: (below) Sectarian division lines in Belfast (Calame & Charlesworth 2012).

Figure 1.3.5b: (below) The Israeli 'security fence' in East Jerusalem (Calame & Charlesworth 2012).

Figure 1.3.5c: (below) The Green Line in Nicosia, Cyprus (Calame & Charlesworth 2012).

Figure 1.3.5d: (below) Boundary wall in Cemetery View, Moreleta Park (Author 2020).

Figure 1.3.6: Locating Pretoria, the divided city (Author 2021).

Figure 1.3.7: (above) Graph comparing City of Tshwane's gini-coefficient to the averages of three unequal countries: South Africa, Brazil, Zimbabwe. South Africa has the highest gini-coefficient, an indicator of inequality, in the world (Author 2021, after Gauteng Provincial Government 2021).

Figure 1.3.8: (right) Women gather in a street in Plastic View, Moreleta Park (Kriek 2021).

Figure 1.3.9: A timeline of the City of Tshwane's development - with reference to the standard division pattern sequence (Chalame & Charlesworth) and the Social spatial Heuristic (see fig. 1.3.11 on page. 24) (Author 2021).

Figure 1.3.10a: (far left above) Apartheid City (redrawn after davies, as adapted by Napier et. al 1999, & Landman 2006).

Figure 1.3.10b: (left above) Gated communities and the new apartheid city (redrawn after Landman 2006).

Figure 1.3.11: (left) Right: A socio-spatial heuristic for assessing conceptions of power and scarcity with respect to social constructs (paradigm, world-view) legislation (political paradigm, policy, frameworks) physical constructs (architecture, urban morphology) (Author 2021 after Wildavsky 1957:6).

Figure 1.3.12: (right above) Gated communities in Pretoria east (Author 2021, adapted from author in Moreleta Park Integration Project 2020).

Figure 1.3.13: (left above) Houses in Woodhill Golf Estate, Moreleta Park (Kriek 2021).

Figure 1.3.14: (left) Socio-spatial heuristic broadly displaying the social, political, and spatial values that manifest gat-

ed communities and informal settlements (Author 2021 after Wildavsky 1957).

Figure 1.3.15: (above) Houses in Plastic View informal settlement, Moreleta Park (Kriek 2021).

Figure 1.3.16: (far left) Key values and intentions of relevant policy and legislation (author 2021).

Figure 1.3.17: (far left) Preamble to the Constitution of the Republic of Sourth Africa No 108 of 1996 (RSA 1996).

Figure 1.3.18: (left) Gumpole roof and support structure in Plastic View, Moreleta Park (Kriek 2021).

Figure 1.3.19: (left) Gated community and informal settlement in Moreleta park, site plan sketched (De Bruin & Katranas (author) & Kriek 2021)

Figure 1.3.20: (right) Locating Moreleta Park (Author 2021, adapted from author in Moreleta Park Integration Project 2020).

Figure 1.3.21: (left) Chosen site indicated in red, De Villebois Mareuil Road, Moreleta Park (Author 2021, Google Earth Image).

Figure 1.3.22: (pg 40-41) Scarcity in Moreleta Park (Author 2021 after Moreleta Park Inte-

graton Project 2021).

Figure 1.3.23: (pg 42-43) Site photographs, De Villebois Mareuil Road, Moreleta Park (Author 2021, Kriek 2021, De Bruin 2021)

Figure 1.4.1: (below) A spazashop window in Plastic View, Moreleta Park (Kriek 2021).

Figure 1.4.2: (right) Excerpt from 'A Socio-Spatial Lexicon for the Future City' showing the hyper-optimisation of space, as well as threshold and boundary conditions (Author in Moreleta Park Integration Project 2021).

Figure 1.4.3: (left) The tower of Babel (Breugel the Elder 1564).

Figure 1.4.3: (right and below) Architecture as domicile in space, and boundary condition (Adapted from author 2020).

Figure 1.4.4a: (far right) Locating spatial agency discourse (Author 2021 after Wildavsky 1957).

Figure 1.4.4b: (far right) Locating phenomenology in architecture discourse (Author 2021 after Wildavsky 1957). Figure 1.4.4c: (below) Locating the ecological paradigm (Author 2021 after Wildavsky 1957).

Figure 1.4.5: (right) The Adaptive Cycle (Author 2020 after Holling 2001).

Figure 1.4.6: (far right) A Nicely Built City Never Resists Destruction (Kentridge 1995).

Figure 1.4.7: (above) Site Plan (De Bruin & Katranas (author) & Kriek 2021).

Figure 1.4.8: (right) Schematic diagram of street and programme application (Author 2021

Figure 1.4.9: (above) Site exploration and analysis (Author 2021).

Figure 1.4.10: (below) Capabilities aproach (CA) (Author 2021 after ASF 2012:104-5).

Figure 1.4.11: (left) Locating the research paradigm (Author 2021).

Figure 1.4.12: (right) Locating the research methodology (Author 2021).

Figure 1.4.13: (above) Engagement during the prototyping phase (Zorn 2021).

Figure 1.4.14: (right) An architectural methodology for the Scarce City (Author 2021 after Saldana 2013, Howard & Somerville 2014, Jordaan 2015, Mang et. al 2016).

Figure 1.4.15: (pg 54-55) *The emancipation of the boundary* (Author 2021).



Figure 1.4.16: (left) Plastic View Streetscape (Ramsey 2020).

Figure 1.4.17: (above) Summarized conceptual approach (Author 2021).

Figure 2.0.1: (right) A DStv satelite dish spotted above a roof made covered with plastic sheeting in Plastic View (Kriek 2021).

Figure 2.1.1: (below) The plastered brick front facade of a Plastic View spaza-shop, with timber eaves that awaits roof sheeting for shading (Author 2021).

Figure 2.1.2.a: (right, above) An example of an activated street-facing threshold space in Plastic View, taken in 2020 (Moreleta Park Integration Project 2020).

Figure 2.1.2.b: (right, below) The same activated street threshold exactly one year later (2021), now built of brick. The timber from the tree that used to feature is now used as part of the roof strucutre (Moreleta Park Integration Project 2021).

Figure 2.1.3: (far left, below) Interior of a classroom at Gando Primary School, Burkina Faso, designed by Fancis Kere (Duchoud 2009).

Figure 2.1.4: (top left) Sol Plaatjie University by Wilkinson Architect, Norther Cape, South Africa (Wilkinson Architects 2014).

Figure 2.1.5: (left middle) Concept Sketch by 26'10 South Architects (Deckler 2020).

Figure 2.1.6: (bottom, middle) Scarpa's courtyard seen from the lower level, with its steel frame acting as a clerestory, bringing light down to surrounding spaces ('Ambiente' Exhibition; period photograph 1968).

Figure 2.1.7: (bottom, far right) Timber detailing in Peter Zumthor's Caplutta Sogn Benedegt (Stani 2020).

Figure 2.1.8: (above) Colourful isometric sketch, characterising and contextualising Plastic View Informal settlement (Katranas & De Bruin 2020)

Figure 2.1.9: (far right, below) Diagram contextualising the research output of the Moreleta Park Integration Project honours students 2020, with QR codes that link to the respective open source content (Katranas 2020).

Figure 2.1.10: (top) South Africa context brochure prepared for prospective reality studio group members (Kriek 2021, featuring sketches by De Bruin 2020 and Jordaan 2020)

Figure 2.1.11: (left) MArch students from the University

of Pretoria and Chalmers University of technology involved in the Participatory Action Research (PAR) process, as well as the names of honours students involed (Moreleta Park Integration Project 2021).

Figure 2.1.12: (above) Diagram summarising the various stakeholders and researchers involved in the Moreleta Park Integration project since February 2020, highlighting various outputs alongside a timeine (Author 2021).

Figure 2.1.13: (above) Reality Studio virtual Miro exhibition (Moreleta Park Integration Project 2021).

Figure 2.1.14: Moreleta Park Integration Project Framework Methodology (Diagram by Author 2021; Adapted from Howard and Somerville 2014, Sanders and Stapers 2014, Saldana 2013).

Figures 2.1.15a-f: Photographs from the numerous site visits, during the field research process between February and June in Plastic View (Moreleta Park Integration Project 2021).

Figure 2.1.6: (page 82-83) Two community leaders play a boardgame outside of the community initiatied office in Plastic View (Zorn 2020).

Figure 2.2.1: (left) Isometric map of Moreleta Park, the case study area (Author 2020)

Figure 2.2.2a: (left) 2016 Population distribution according to race in City of Tshwane - indicating lack of socio-spatial integration (De Bruin 2020).

Figure 2.2.2b: (left) Major transport routes in the City of Tshwane (De Bruin 2020).

Figure 2.2.2c: (left) Apartheid spatial planning model superimposed onto a map layer indicating patterns of development in City of Tshwane (De Bruin 2020).

Figure 2.2.2d: (left) 2016 Population Density in City of Tshwane (De Bruin 2020).

Figure 2.2.3: (above) Superimposed map layers (see figures 2.2.2.) locating Plastic View and Cemetery View (De Bruin 2020).

Figure 2.2.4: (above) Alongside 2.2.3. for comparison, locating gated communities and urban informality in City of Tshwane (Author 2021).

Figure 2.2.5a: (left) Contextual meso map layer (Katranas 2020).

Figure 2.2.5b: (left) City of Tshwane Region 6 zoning (Katranas 2020, adapted from CoT RSDP 2018).

Figure 2.2.5c: (left) City of Tshwane Region 6 nodes and corridors (Katranas 2020, adapted from CoT RSDP 2018).

Figure 2.2.5d: (left) Amenities within a 1km-5km radius of Plastic View (Katranas 2020).

Figure 2.2.6. (above) Superimposed meso map layers (see figures 2.2.5.) locating the Moreleta Park case study area (Katranas 2020).

Figure 2.2.7: (above) Alongside 2.2.6. for comparison, locating gated communities and urban informality in City of Tshwane Region 6 (Pretoria East) (Author 2021).

Figure 2.2.8a: (left) Contextual micro map layer (Katranas 2020).

Figure 2.2.8b: (left) City of Tshwane Region 6 - Moreleta Park and Wingate Park nodes and corridors (Katranas 2020, adapted from CoT RSDP 2018).

Figure 2.2.8c: (left) micro context land parcels and ervens (Author (Katranas) 2021).

Figure 2.2.8d: (left) External job opportunities from the perspective of Plastic View and Cemetery View (Katranas 2020).

Figure 2.2.8e: (page 91)

Servitudes and infrastructure reticulation (Katranas 2020)

Figure 2.2.9. (above) Superimposed micro map layers (see figures 2.2.8) locating the Moreleta Park case study area (Katranas 2020 & 2021).

Figure 2.2.10: (above) Alongside 2.2.9. for comparison, locating gated communities and urban informality in Moreleta Park (Author 2021).

Figure 2.2.11: (left) Series of isometric maps highlighting the dominant urban morphological characteristics of the Moreleta Park study area: Nolli map, figure ground, and ortho-photo topography map (Author 2020 & 2021).

Figure 2.2.12: (right) Series of isometric maps high-lighting the environmental considerations and characteristics of the Moreleta Park study area: seasonal wind-rose and sun angles, fluvial systems and green areas, and orthophoto topography map (Author 2021).

Figure 2.2.13: (page 98-99) A Socio-spatial Lexicon for the Future* City (Author 2021).

Figure 2.2.14: (top left) Extract from the Moreleta Park Integration Project Website (Moreleta Park Integration Project 2021) Figure 2.2.15: (left) Group members involved in each mapping stream, with the Socio-spatial lexicon consisting of Delani and Alexia from the University of Pretoria, and Lina from the Chalmers University of Technology (Moreleta Park Integration Project 2021).

Figure 2.2.16: (above) Spatial Lexicon for the Future City Methodology (Author 2021, Adapted from Saldana 2013).

Figure 2.2.17: (left) The inherent act of hyper-optimisation (Kriek 2021).

Figure 2.2.18: (left) Third spaces and places (Kriek 2021).

Figure 2.2.19: (left) Safety, surveillance, and (in)security (Kriek 2021).

Figure 2.2.20: 1:500 Sketch of urban conditions at the entrance of Plastic View (Katranas, Kriek, De Bruin 2021).

Figure 2.2.21: 1:250 Sections of urban conditions at the entrance of Plastic View (Author 2021).

Figure 2.2.22: 1:500 Sketch of urban conditions at the Taxirank South of Plastic View, on the corner of Wekker Rd and Brabham Street (Katranas, Kriek, De Bruin 2021).

Figure 2.2.23: 1:500 Sketch of urban conditions on either side of de Villesbois Mareuil Dr, North of Plastic View, including Woodlands Lifestyle estate (Katranas, Kriek, De Bruin 2021).

Figure 2.2.24: 1:500 Sketch of urban conditions on the Southern site of Plastic View, depicting a Sunday morning soccer match on the soccer field, the netbal field, the ECD, and neighbouring dwellings (Katranas, Kriek, De Bruin 2021).

Figure 2.2.25: 1:500 Sketch of urban conditions on the Southern site of Plastic View, depicting the busy intersection of De Villesbois Mareuil Drive and Garsfontein Road, as well as the hard-edged boundaries of Woodhill Golf Estate, Woodlands Lifestyle Estate, and Woodlands Boulevard Mall (Katranas, Kriek, De Bruin 2021).

Figure 2.2.26: Isometric map highlighting Plastic View and Woodlands Lifestyle estate, and indicating the site of interest in yellow (Author 2021).

Figures 2.2.27: Site photographs conveying key insights on boundary, hyperoptimisation of space, and third spaces in Moreleta Park (Moreleta Park Integration Project 2021).

Figure 2.3.1: (left above) Locating the physical and socio-spatial context of the works of Lina Bo Bardi (Author 2021).

Figure 2.3.2: (left below) Interior stage and audience space of the Teatro Oficina - blurring the boundary between actor and audience; embodying a literal theatre of the everyday (Bujedo Aguirre).

Figure 2.3.3: (left above) Drawing of the MASP (Author 2021).

Figure 2.3.4: (above) Street entrance to the Teatro Oficina (Bujedo Aguirre).

Figure 2.3.5: (right) Sketch Explorations of various works of Lina Bo Bardi (Author 2019).

Figure 2.3.6: (left above) Street condition at the Sesc Pompeia (Bujedo Aguirre).

Figure 2.3.7: (left) Interior public space at the Sesc Pompeia (Bujedo Aguirre).

Figure 2.3.8: (above) Teatro Oficina (Bujedo Aguirre).

Figure 2.3.9: (left above) Locating the physical and socio-spatial context of the works of Balkrishna Doshi (Author 2021).

Figure 2.3.10: (left below)

Aranya Housing in the 90's (SANGATH).

Figure 2.3.11: (Right) Aranya Housing conceptual sketch (Vastushilpa Foundation).

Figure 2.3.12: (below) Photograph of Aranya from a rooftop in the early 90's (Vastushilpa Foundation).

Figure 2.3.13: (right above) Aranya Housing kit of parts (Vastushilpa Foundation).

Figure 2.3.14: (right below) Aranya Housing base-plan (Vastushilpa Foundation).

Figure 2.3.15: (far right below) Aranya Housing conceptual sketch (Vastushilpa Foundation).

Figure 2.3.16: (left above) Locating the physical and socio-spatial context of the works of Cohen and Garson Architects (Author 2021).

Figure 2.3.17: (left below) Courtyard at UMP Student Residences (Cohen and Garson Architects).

Figure 2.3.18: (Right) UMP Student Housing design principles (Author 2021, after Cohen and Garson Architects).

Figure 2.3.19: (left above) UMP Student Residence elevations (Cohen and Garson

Architects).

Figure 2.3.20: (left middle) ground floor plan (Cohen and Garson Architects) indicating organisation of private, semi-private, circulation, and courtyard spaces (Author 2021).

Figure 2.3.21: (left below) ground floor plan (Cohen and Garson Architects) indicating vertica circulation and service spaces (Author 2021).

Figure 2.3.22: (far above) Seven Houses (Cohen and Garson Architects).

Figure 2.3.23: (above) Seven Houses plan (Cohen and Garson Architects) indicating organisation of private, semi-private, circulation, and courtyard spaces (Author 2021).

Figure 2.3.24: (immediate left) Comparitive study pf an 800m² portion of land in Woodlands Lifestyle Estate and Plastic View, indicating organisation of private, semi-private, circulation, and courtyard spaces (Author 2021).

Figure 2.3.25: (left above) Locating the physical and socio-spatial context of the works of Peter Barber (Author 2021).

Figure 2.3.26: (left below) Upton Village Proposal sketch (Peter Barber).

Figure 2.3.27: (left above)

Excerpt from notes taken on Peter Barber (Author 2018).

Figure 2.3.28: (left below) Entrance to council home in lichester road (Peter Barber).

Figure 2.3.29: (Ibelow) Section and plan of Ilchester road project (Peter Barber).

Figure 2.3.30: (right) Ilchester road project, view from street (Peter Barber).

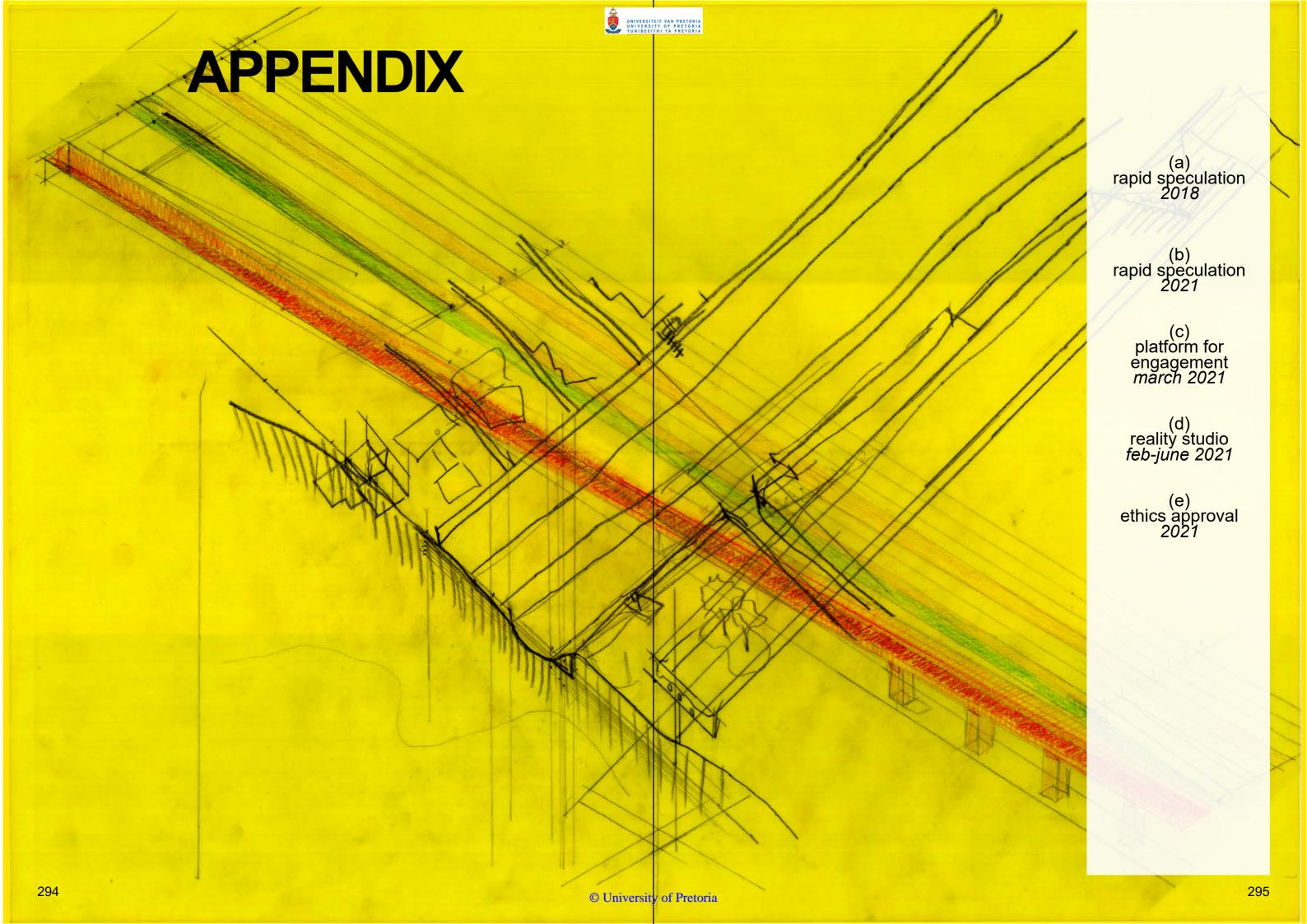
Figure 2.3.31: (right) Ilchester road project, view towards street (Peter Barber).

Figure 4.1.1: (previous spread) Exploring the in-between dwelling spaces as part of the iterative design process (Author 2021).


Figure 4.1.2: Non-built support functions can be designed by architects, an excerpt from Architecture without Building (Friedman 2012).

Figure 4.1.3: Reflecting on the architecture (Author 2021).

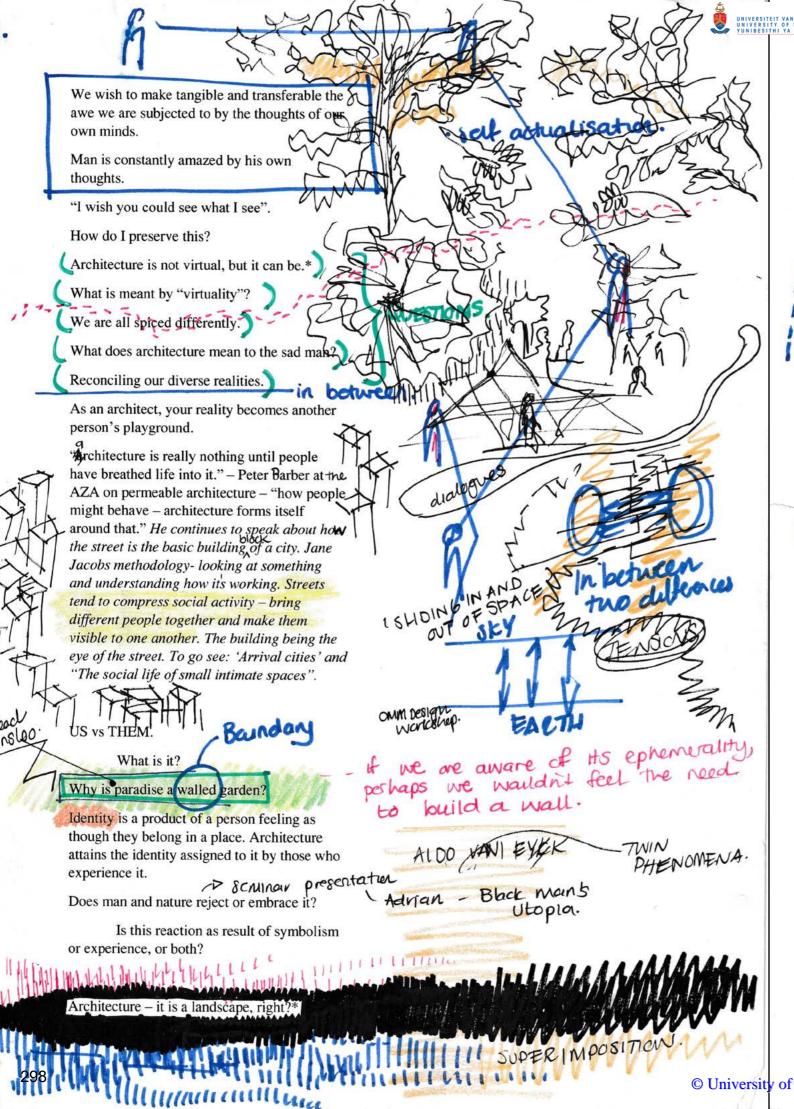
Figure 4.1.4: Excerpt from rapid speculation (Author 2018).







(a)
rapid speculation
2018



TRANCENDS TIME TEMPORARY PECPLE TEMPORARY ARHITECUL What distinguishes it from people and nature? TEMPORARY ARCHITECTURE What is something that is artificial compare to Materials manipulated by man? Yes, But artificial as its connotative meaning (which tends to surpass its literal meaning) resides in our minds, is negative.) It's plastic straws. It's an 'un-decomposable' object - it is an obsolete waste of space and It compromises life in its inability to cooperate with systems and cycles within and around it. It is abandoned and shoved aside until it grows into an unavoidable ghost that haunts our contemporary, living conditions. We know we are obsolete, but we don't care?* We only care for the repercussions.* We build a wall around ourselves because we know that our paradise is another man's Our paradise, or rather our position in Do you want to die gracefully and peacefully, or do you want to fight the world, killing pieces of its innocence and identity until it may finally overcome your challenge and kill Save you from your own Death will save you from obsolescence. Ideas, symbols, and memories are stronger when they exist in the manifestation of other Reproduction: biologically our sole purpose?

299

It is artificial.

perhaps.

resources.

you?

things.

obsolescence.

contested space. Dystopia.

What is artificial?

that which is natural?

3.

PERFORMANCE PROBRAMME temporary (permanent) expression.

Maybe we do fear obsolescence?*

Maybe the meaning of life is to make more life and not overstay your welcome by preserving the idea of your existence in an attempt to live vicariously through objects your rudely render obsolete, by possessing them with your cursed obsolescence.

The act of trying to preserve the idea of oneself physically is an attempt to ease one's mind of the uncertainty following death with the myth of material permanence.

PERMANENCE IS A MYTH.

You may only live on through breathing life into new or other life. Anything is alive if it is aware of its unavoidable approaching demise.

The mere instinct "to survive", present at birth, shows that one is psychologically aware of the risk or possibility of their own death before they can conceive or attach an image to what "death" or "to die" looks like.

You rob architecture of the opportunity to live if you do not consider the inevitability of its death.

The clay brick is constantly in the process of returning to dust. It is dying.

The building wishes to return to dust so that it may become reborn.

The physical body is not afraid of death.*

Death is the only thing it is sure of.

Aging and death is what drives rebirth and life! Time promises Life, Death. Everything is in a constant state and process of dying.

Only the conscious mind attempts to refuse death of an individual.

When the physical body instinctively resists death – natural selection – it attempts to preserve the collective conditions of life.

Are we Born alone. Do we Die alone.

Are – cannot control, it is. Do – subject to action, *choice*?

I am because you are.

You live through me, gracefully, because my death will propagate new life.

Is religion allegoric?

Transient identy.

GLAUBER ROCHA

FUA Estétia da Farre

Linaves visible -> those people
that the middle dorsses fear the
most.

To reiterate,

Why the damn, wall?

If I deny that I Am through virtue of you, that all which I deposit into the world is the new conditions from which I withdraw – then You and I become mutually exclusive in the perceptions of My mind – and for Me to have means to deprive you of.

For you to have means for me to have lost.

You become the ghost of my own obsolescence.

Us vs Them.

I am because you're not.

Day and night; 1's and 0's.

To grant me Utopia, is to subject you to Dystopia.

I contest you, and you contest me.

The world and nature contests me

I need to impose my right to Paradise and enclose it to protect it from the "Terror of Time".

I conspire to protect my memory from the world.

If only I could see, my memory is the world.

In dying, I am living; in living, I am dying.

life is not the antithesis of death.

(to be or not to be?) To have meaning or not to having meaning?

Instead of Imagining an architecture instead of Imagining an architecture in which the past that been simply crased, finitalism assume that the when inothers but

One hundred years of Abundar

can the world be shared?

30

University of Pretoria

There is a thin line between the act of "having meaning" and the act of "having no meaning at all".

Is "to be meaningless" not to assign meaning? Is the idea of meaning not a meaningless construct?

Same same but different but same.

Matter allows symbols and ideas to manifest. Matter is not the idea or symbol. Do not treat it like one. ?

Let it house your ideas, but do not expect that it will eternally perpetuate your ideas.

What is "Your Idea" anyway?

Isn't it just a manifestation of all ideas.

HEATRE What makes your ideas, yours?

Your idea is not a "thing" or an "invention". It is subject to things.

"the thingness of things."*

You do not need to know what death looks like. Death is not an image.

My ideas are the memory of the ideas of those before me, through living the life they left behind, and using the same language of words they used to understand the same (different) world. * and ho

These words of people live through me. I do not recite them word for word. If I did so, it would be obsolete and void of meaning.

Change in life and representation breathes into ideas.

A symbol is a mere representation of an idea. Do not mistaken it for a reservable preservable meaning.

I write because you wrote.

"Male an appeal to

collective social life,

making pulotic space

Much a part

concrete

his now socal

building

9/955

© University

Actually!

In essence, I am you; and you are me. But only because we manifest differently.

My reaction to a thing is as much a thing as the thing is.*

If I love the world, the world loves you, and it loves me.

A building is an opportunity to engage with endless people, to love them, so that they may love the world. To offer a "gift" of your ideas so that people may "marvel in it", but your ideas are really everyone's same ideas and amazement at the world, anyway.

These ideas should never be reliant on perpetuating the manifestation of the symbols you assign to it; the words which assist you to

conceptualise it.

All meaning is the same, everyone assigns different symbols to this meaning, and it manifests itself into a multitude of truths. ?

A truth can have many meanings and manifestations.

AT 15 7 UTT: A meaning can have many truths and manifestations.

A manifestation can have many truths and meanings.

There is hardly a hierarchy here in So why the Hierarchy? sight.

Maybe its us assigning things to things, understanding what meaning means to us, how manifestations... manifest. (teches)

Hierarchy isn't universal. But maybe the act of assigning hierarchy is.

"UNINTERESTED CURTAIN WALLS

LIBELATIED

RUILDERS

ECHITECTURE THROUGH THE DIGNATION OF THEOLOGY ACTIVE PARTICIPATION IN COLECTIVE ARTISTIC COMMUNICATION, OF TH COLECTIVE

DEVELOPED


STEUCTURE

FINAL

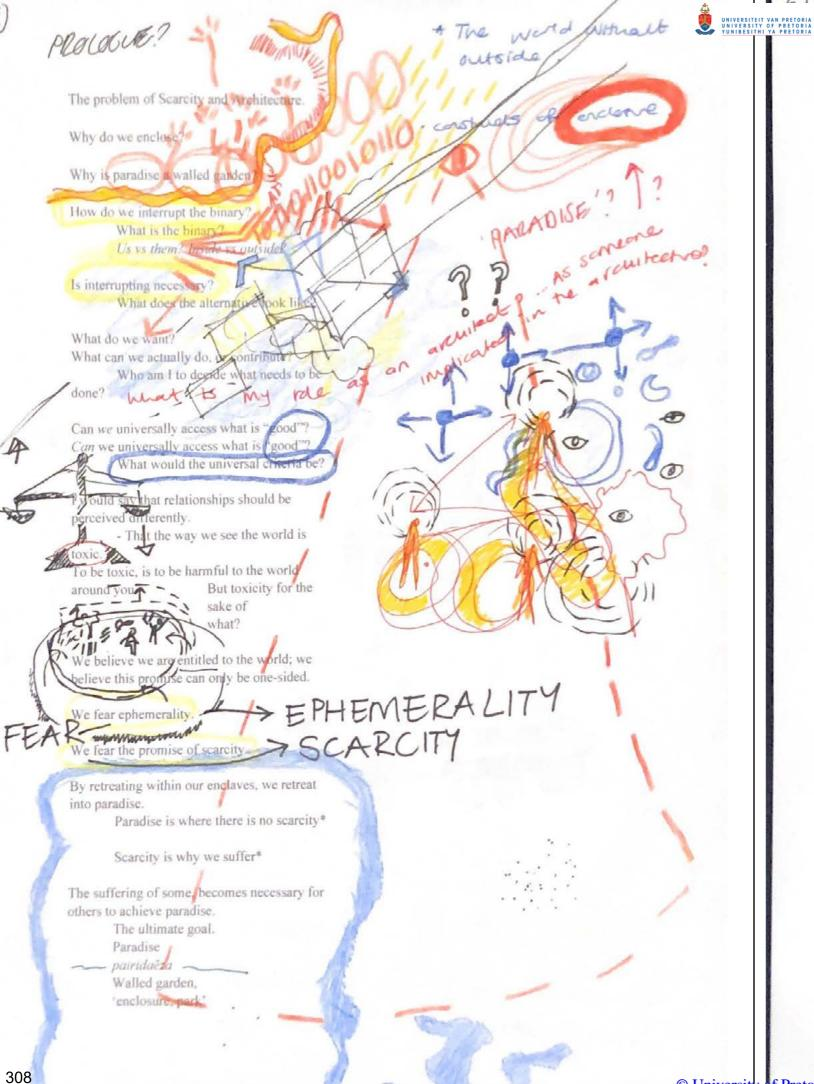
302

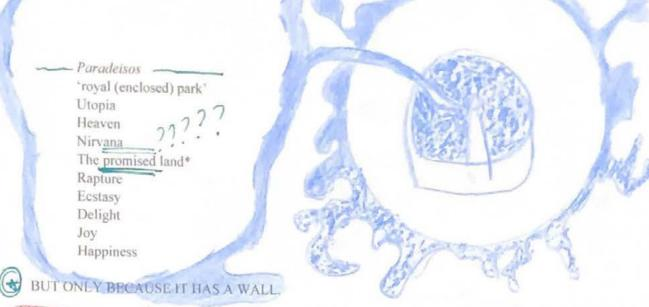
MANAGEMENT OF ENOWLEDGE, OF THE ELECTUL domicile in space is recognised by tast to pravide us with air most arenitects, but its second task in mediating aw "All things fall and are COURTINE MANAGEMENT OF epheneal dimension of time is usually disregarded. "L Pallasmaa, 1999: Justitu ENOWLEDGE OF A CEPATION and those that build them Why do we ask, "why"? OF A COLECTIVE > ONCE And in general, depending on who hears it, the again are gay. "WB YEATS word IDENTITY meaning which is received is different anyway Why? CINA BARDI because words are symbolic, and my symbols -Anke Marais LAPIS LAZULI are not your symbols. (but perhaps this makes It helps us understand ourselves. Justify againtage, she that it more Meaningful?) ourselves in order to live with ourselves. sharing communicate that which 15 tuis 6ap really a wall? or it is (why?) post was known as monumental. perhaps a street that we percieve Why are we then striving for homogeneity? Maybe this is my truth. Section of south as a wall... Perhaps we are trying to bridge a gap missed apportunities.... A manifestation of your truth. That Heterically between our understandings of symbols. olurs WHL Do symbols and manifestations LINA'S MANIFESTATION IN 's the wall evil? Which we interpret as change, but life essentially stays the same?** ARCHITECTURE. or vice versa??? misunderstandings. These are the original moreus of the earthy But this imposes once again a sort of --- also, a random observation ---In which invested, as spares in fire, "disharmony" with life (and death) and time They will produce a green weath tappling , and CHANGE and the fact that I've noticed that much of the sameness/constant/uniform representation as a A trick they do by dying, by decay ... architectural readings or anything related to means of asserting uniform meaning is not conceptualising stuff - always begins with a Howard Nemerov possible; it is a Myth. brief historical background. Without it, we A Cabinet of Constructs aren't real; it finds life in how it would have no idea of what the writer is Geed's Displayed rde as an 80, what is my reacting or responding to. manifests in the Everyday. Architect? Without context it is meaningless 1 strangeress of What is to come, is the past. It represents all Alexia, 07.09.'18. use of technical that has happened. It is the past and the present Nov 6 people = dwellers Maring words art of Given me the and the future. Barfield through architect = person + specialized trailedge? context. strangeness. expectation staved upon me by society: The future is a projection of the past. CHANGE OF Prinsloo as meaning not necessarilly Perhaps this is how time can be transcended. CONSCIOUSNESS To help people realize the - anyone can (although this thought is even subjected to it.) letuge / paradise / utopia they "When trinking of these moments, or Terrifying Excess make longing for them, this 'ex situ' appropriation To transcend time, you must first be a part of But we wish to of lardscape is always poets, time or subject to it. But this also implies that because a memory always involves a They need us to preserve make (complex it must be a simultaneous relationship that has permanent things felt change of conciaisness and Fortify, this to truly and always will exist as to not be subjected to - Prinsloo (2015) dwell, to feel content we chase after symbols indicative (There's nothing The selfish Gant wrong with this! The run. (1888) Osar Wilde. this "contentness Strangeness = poetic --- back to the context thing --children. "sorsof strangeness" If I were to say, pretty much anything (Exam so, the architect still has less power!) in this writing extravaganza, in isolation ... it Because it may be confusing and have no meaning. Stands" against QUESTIONS THIS ISN "A poetre experience within we liquid landsceppe MORE THAN The context assigns the meaning. (ha-ha, in Questions are more waild therefore require a moment of in which certainty = this sense, the architect has less power than CONSTRUCT important than secunty previously implied.) part of what is is not security through people don't really need Building as landscape - what about "Erosion of forts, because Similarly, to put the same words in a different we do not thust the dwell. architects to thety context, may result in it projecting a different intentions of people and "MYSTAC meaning. How can I make dwelling of experience. oncerned nature's forces. attaining paradise "At best, The walled garden can remind us that we long for Paradise by more accessible / attainable intovotos as we are about rendering our desire for it unfulfilled. This in itself is poetic, for other we Art & preserving our claimed pieces of it minds of people. 304 or the garden gate and aux experience becomes merely phenomenological, "
strangely we long for a place bound the walk; strangely we to experience usehousethingersity ARCHITECTURE IS LITERALLY NOTTHE ANSWER dimensions of our human condition 305 of all its bourty, in all its againess OF SCARCIFY (Prinsloo, 2015)





(b)
rapid speculation
2021





We teat scarcity, but abundance is organity as BUILDING AND THE TELLE OF TIME

(HARRIES)

INEVITABLE

PRESENVATION

ENTITLEMENT

SUPULVAL

We fear the inevitability of time's transience. We believe in the inevitability of earth's scarcity.

Paradise, through abundance, is inherently

ephemeral. Let architecture be the timeopposing, artificial barrier I protect myself and worldliness from.


An act of self-preservation. To dwell.

"Architecture's task to provide us with our domicile in space is recognized by most architects, but its second task in mediating our relationship with the frighteningly ephemeral dimension of time is usually disregarded." (Pallasmaa 1999:79)

It can be further argued, that Architecture's current attempts at satisfying the latter task, results in a system whereby the "other" is defined, and is deprived even of the former task.

SCARCITY POSTULATE1 ****

1: Xenos (1989) describes this "Scarcity Postulate" as the belief that our needs are unlimited, and that the unavoidable, absolute existence of scarcity is what restricts the satisfaction of these needs. (Excerpt from essay).





Why do we build?

Is architecture driven by fear?

Is fear the prerequisite of survival? Is to live, to survive?

We design for immediate scarcity; we design for eventual scarcity.

By designing for excess, we create scarcity.

Therefore. Is it really abundance?

Is it simulacra of abundance?

To tackle the issue of scarcity, we must tackle the goal of abundance.

The gated community is as much a phenomenon as the informal settlement.

What do these physical gestures say?

How are they different?

How are they the same? How are they successful?

How do they harm?

What is the relationship?

Do they have to be static?

-diagram sketch dance-solo-

ARCHITECTURE MATERIALITY

DWELLING

APLHITECTURE What interns this manife-station / body longuage?

What interns this manife-station / body longuage?

"Your conception

OF SPACE, MATERIALITY

Whereap)?

"OUniver

LIMITIME

ARCHITECTURE

UNLIMITED

MEADISE

LIMITING FACTOR)

TIME - ASENCY

SLACUTY

CMATERIALTY -

DWELLING

UNDARY / IN-RETWEEN

To dwell is to actively seek paradise; an assertion of agency over the unpredictable outside.

To have, is to survive?

What drives us to exist?

What do we value?

How do we assign value?

Everything is perceived.

To exist, is to perceive, and be perceived.

Life is defined by your lens. Life defines your lens.

What does it tell us about our deeds?

-about what architecture's role could

MIL

Can architecture interrunt socib-spatin dichotomies instead of preserve their legadies?

CAN THE WORLD BE SHARED?

Architecture tells us what our spatial need

understand ourselves. Understand the lens through which we view the world beyond ourselves is to understand the things we build.

o see/perceive.

ARCHITECTURE MAKES THINGS VISIBLE.

Can architecture be honest, without being destructive?

Sometimes architecture becomes a visual tool for preserving meaning.

How honest is this to the everyday experience?

I suppose it is honest to the lens/ideology it attempts to celebrate.

Is it inherently wrong to want to preserve ideas through architecture?

BUSTAINABLE LIVELIHOUS FRAMEWORK (SLF) DFID RESILENCE FRAMEWORK LIGHTS BASED APPROACH (RBA)

CAPABILITY APPROACH (GA)

311

310

© University of Pretoria

UNIVERSITEIT VAN PRETORIA UNIVERSITY OF PRETORIA

I suppose the keyword is "preserve".

---to come back to the question of 'what is "good"?'---

...it becomes important to acknowledge that nobody can assume the authority to know what is good.

Especially not a singular, 'hero author'

Especially not the lone architect; With all her thoughts, All her ideas;

Her furious hand...

Nothing is static.

Architecture's sole purpose should not be artefact.

Architecture is dwelling. Architecture is agency.

Needs, thoughts, and ideas are constantly in flux.

But still, we are scared of time.

We are scared of change.

Especially when we are in the process of grasping onto what little piece of paradise we were able to muster.

We seek paradise by accumulating commodified materials; drawing territories through space; building enclaves around ourselves to preserve the simulacra of abundance against time's uncertainty.

The only certainty is death.

The idea of 'end' or 'death' is terrifying, and subsequently, our relationship with time's ephemerality is turbulent.

To dwell is to be greedy.

To acquire abundance is to steal from the world: the outside.

To have, is to subject the world outside, to not have.

The lower has is to

be redge-contrict.

If we insist on

demorranting, i

then lot us begin

from the

outside.

The abstraction of a los ence

The authorics of those what is this condition?

11/1/1/

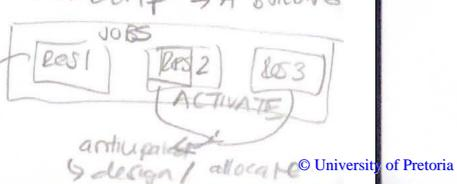
SNEI:

CONDITION

EXPERIENCE

Bunoney

SLALE 2: THE BUILDING/ PERSEMMINE EDGE/ OVERLAP > A BUILDING



We are living on borrowed space, borrowed materiality, borrowed time.

We violently assert power and assume control over these elements to secure survival.

We violently shape and build our world around our needs.

We deprive others of this agency because we see it as a threat to our own agency.

To have agency is to see paradise within one's reach.

When agency, dwelling, and time is transactional -

The more you have, Is the more you have, to lose.

TERRIFYING EXCESS.

I build walls to ease this suffering.

The fear of my impending suffering.

The hunger, deficit I see/perceive around me, qualifies this suffering

(the fear of my impending suffering).

I build walls to ease this suffering.

But the higher the wall, the more violent its demise.

Would architecture, then, be fulfilling its role, if the wall is still what man needs?

A wall fails when it becomes obsolete.

The world fails, until the wall becomes obsolete.

Are we building the world we wish to dwell in?

What makes the world I build today so toxic?

What drives us?

How to we judge our success?

Why does monument accompany accumulation and abundance?

mOHP)

LEPUSTUE

DISCOURSE

EMERSENCED

NORMALISME,

· CRITICAL

partial INCREMENTAL?

out at CONSERVATIVE

ginoung. AGAINSTEANSE

FOR CHANGE CIBELAL LAWCAL

LAPID?

STABIUM.
INSTABIUM.
residents as experts of
Their own living condition.

pane

What is the "Metal residue"?

Who is the "matal residue"?

(1)

UNIVERSITEIT VAN PRETORIA UNIVERSITY OF PRETORIA YUNIBESITHI YA PRETORIA

Architecture's language is greedy

To assume the outside to be dangerous is to acknowledge your own toxicity.

"it's a dog eats dog world"

By actively avoiding conditions of 'scarcity', we build systems which create conditions of scarcity. By living in a simulacra of abundance. we fulfil the prophety we fear.

Architecture, the dwelling, and the in-between, is absolutely a way of navigating scarcity.

Instead of protecting paradise/abundance from its impending ephemerality, a cause and product of the outside deficit we perceive and fear -

Maybe

architecture could be a means of barnessing "deficit" so that it no longer threatens survival/dwelling/domicile.

Making something from nothing

By seeing the something that exists in socially constructed nothing,

And letting our reframed perceptions filter through to our intentions; to our architecture - how we shape our interface with the outside world.

Rescripting architecture; agency; dwelling.

Engaging the ephemerality, the scarcity, we fear - by leveraging the full potential of making:

As and ongoing process that evolves, as needs shift Emerge

And die.

No losers, because there are no winners. No dwelling in paradise through the unequal distribution of space, resources, and power.

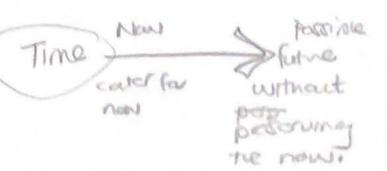
No fearing the would-be deficit you create, enclosing yourself from eventuality, change, and time.

TO POSSESS SHOULD NOT MEAN TO DEPRIVE

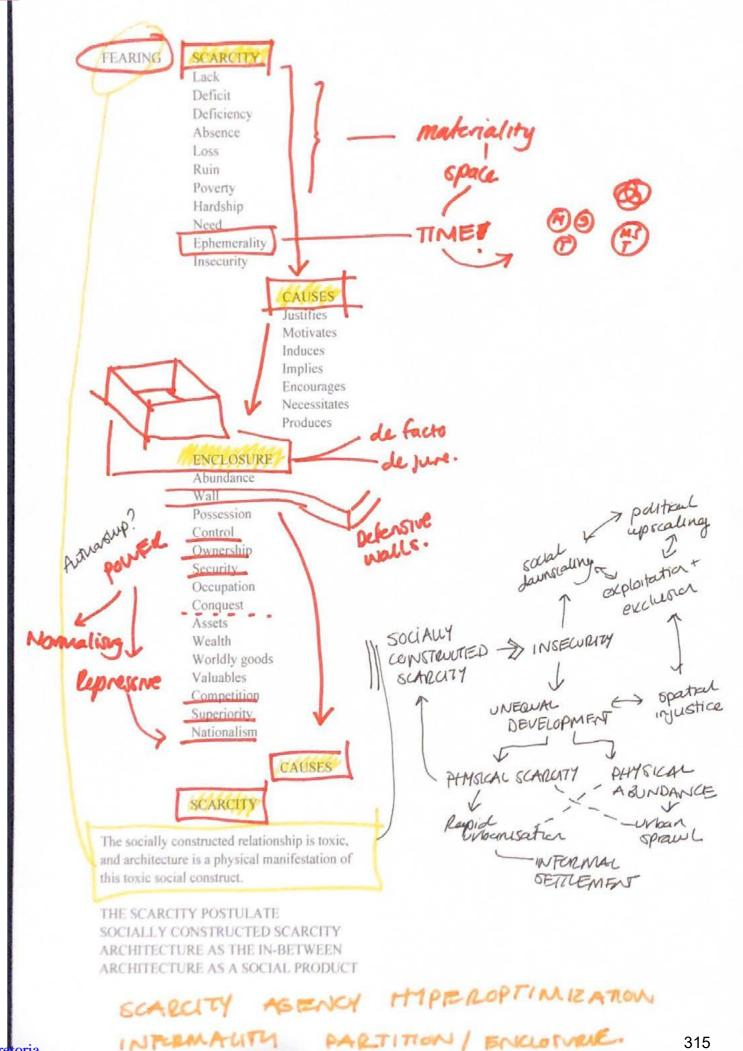
AUTHORSHIP BOUNDARY

POWER

TEACLOSUR Time I unabolity



remenas - demarcate.



M. STURIO



UNIVERSITEIT VAN PRETORIA UNIVERSITEIT VAN PRETORIA UNIVERSITY OF PRETORIA VUNISESITHI VA PRETORIA GATED COMMUNITIES.

Scarcity is seen to limit agency.

What if scarcity could induce agency?

Scarcity has already shown the potential to catalyse massive change

Scarcity has already shown itself to promote the subsequent ingenuity necessary for survival.

Architecture can successfully provide the need for domicile in wake of socially constructed, as well as physically manifested conditions of scarcity. But can architecture better engage our turbulent relationship with time?

If architecture does not fear and oppose time, ...then maybe change (by making or breaking) does not have to be as violent.

"All things fall and are built again, and those that build them again are gay." eats . -

Architecture that dies, is architecture that is reborn.

To dwell, we must live and let die.

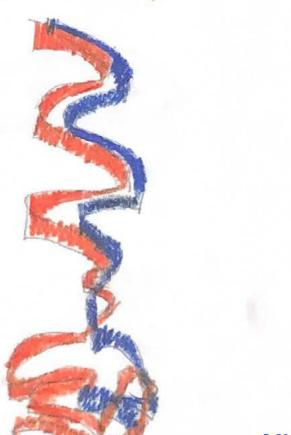
SCARCITY IS A MYTH SCARCITY IS A SOCIAL CONSTRUCT

Reframing the way we see the world, and the way we shape it, may emancipate us from our own violence and toxicity.

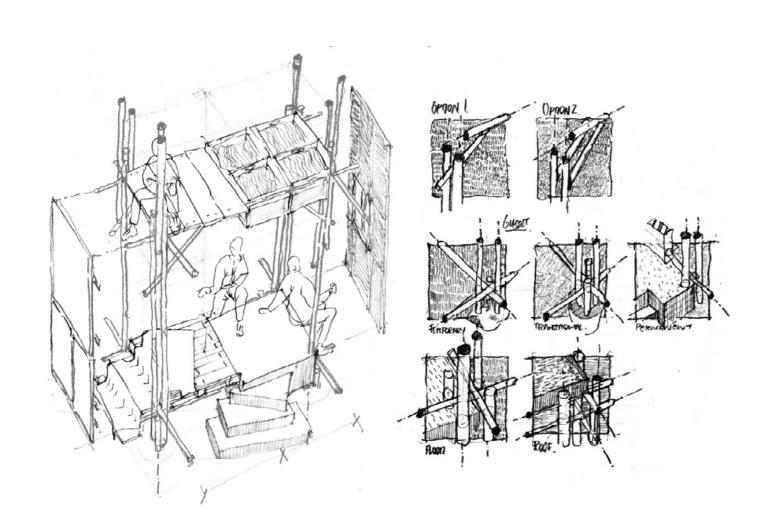
The opportunity of Scarcity and architecture.

"A construct isn't real; it finds life in how it manifests in the Everyday."***

Alexia, 12.05.'21.







(c) platform for engagement

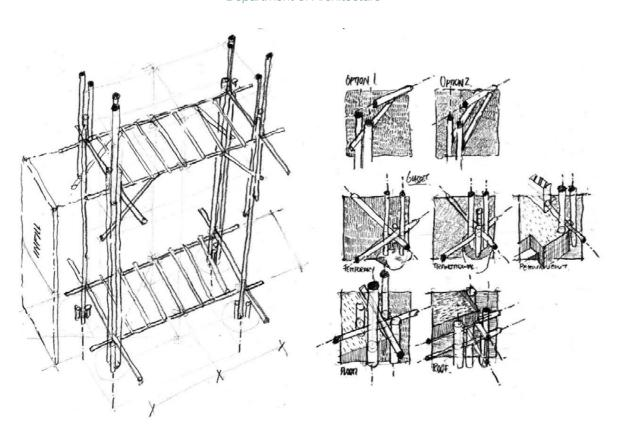
april 2021





Faculty of Engineering, Built Environment and Information Technology UNIT FOR URBAN CITIZENSHIP

Department of Architecture



Architectural Research Prototype

The Honours and Masters students from the *Unit for Urban Citizenship, Department of Architecture, University of Pretoria*, as well as two students from the *Reality Studio, Chalmers University of Technology* - are embarking on an Architectural Research Prototype within Plastic View informal settlement, Pretoria.

The build outcome will take the form of a 1.5 m x 2.5m *temporary structure* with a structurally sound second storey, pinned to the ground by planted columns.

Conceptualized as a "Platform for Engagement" - supported by the discourse of Spatial Agency, and guided by Participatory Action Research (PAR) (Howard & Somerville 2014) and Community Action Planning (CAP) (Hamdi 2010) methodologies - the purpose of the structure and the associated engagements can be understood in terms of three main roles:

- A designed **response** to the contextual conditions outlined through our ongoing mapping process of the settlement. These ideas are constructed into a live prototyping exercise by students.
- To enable, to "encourage open dialogue and explore ideas primarily through the act of making by drawing or prototyping" (Smith 2012, in Howard & Somerville 2014). The resulting temporary structure is to be erected on site and serve as a platform for dialogue between the university and community, where reciprocal knowledge transfer may take effect.



University of Pretoria

Faculty of Engineering, Built Environment and Information Technology UNIT FOR URBAN CITIZENSHIP

Department of Architecture

To support agency (Awan, Schneider & Till 2011), whereby the production of a flexible, easily
adaptable structure, promotes future appropriation by the community according to their
needs.

The proposed placement of this temporary structure is alongside or within close proximity to the community Centre, located across from the SA Cares For Life ECD centre.







Faculty of Engineering, Built Environment and Information Technology UNIT FOR URBAN CITIZENSHIP

Department of Architecture



We have begun our construction process off site at the University of Pretoria, and wish to begin the process of preparing the groundwork for the temporary structure on Thursday 22 April, and for the full assembly to take place on Friday 23 April. This assembly will be followed by a workshop whereby the community is invited to participate in discussions surrounding the prototype so that the research by design process can be set in motion. Our existing networks of connection with various individuals and leaders on site, as well as with the affiliated external stakeholders, will form an important foundation for this engagement process.

We hope to establish shared ownership of the prototype with the community for the remainder of the 2021 academic year, during which we will continue the research and design process with an emphasis on knowledge and skill transfer. The documentation of this process, within a variety of subsequent research booklets and dissertation projects, is aimed at further supporting the notion of knowledge transfer, beyond the scope of the community and research team.

The conclusion of this process will mark the official transition of ownership to the community, with a transference of agency. This transfer may take place through the initial design response, which intentionally placed emphasis on designing for appropriation. In addition to designing for agency, the set-up of a platform which enhances community participation will assist in achieving the "community partnership" recommended for successful project implementation and handover, as outlined in the UISP (SA 2009).

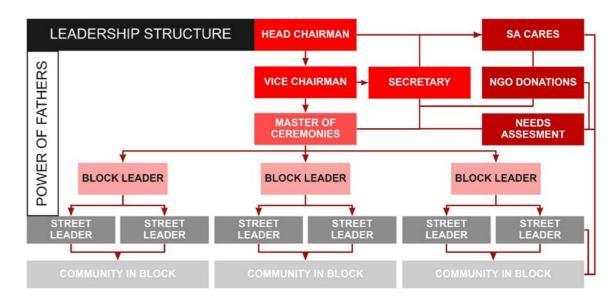


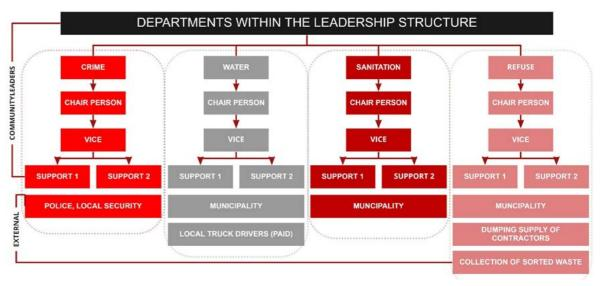
University of Pretoria

Faculty of Engineering, Built Environment and Information Technology UNIT FOR URBAN CITIZENSHIP

Department of Architecture

The leadership structures identified in Plastic View are indicated in the tables below. Our engagement on site is with respect to these networks.





Below are photographs of the process thus far, as well as some preliminary construction drawings. Please note that no concrete or permanent construction materials and techniques will be used for this project.





Faculty of Engineering, Built Environment and Information Technology UNIT FOR URBAN CITIZENSHIP

Department of Architecture



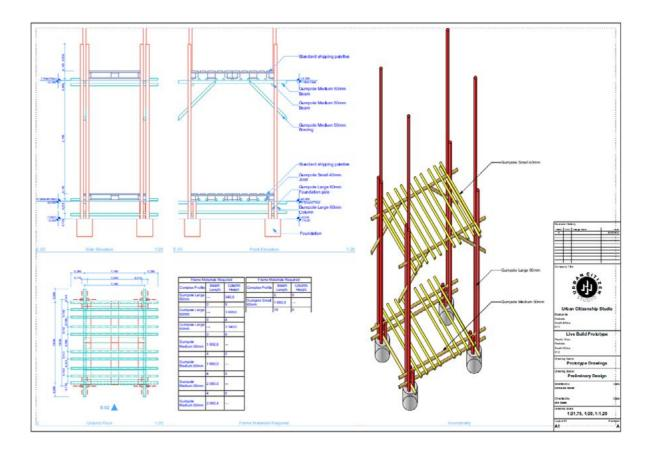




University of Pretoria

Faculty of Engineering, Built Environment and Information Technology UNIT FOR URBAN CITIZENSHIP

Department of Architecture



We believe that there is immense strength in exploring the process of full-scale prototyping towards a continued partnership that both the university and community can benefit from. The research findings and lessons learnt from the process may contribute to the wider discourse on informal settlement upgrading and community engagement, whilst providing a hyperlocal case-study which sets the stage for the discovery of unique and innovative responses to some of our most pertinent urban challenges.

REFERENCES

Awan, N, Schneider T & Till, J. 2011. Spatial Agency: Other ways of doing architecture. New York: Routledge Press.

Hamdi, N. 2010. The Placemaker's Guide to Building Community. London: Earthscan.

Howard, Z. & Somerville, M. M. 2014. A comparative study of two design charrettes: implications for codesign and participatory action research. CoDesign, 10(1):46-62.





Faculty of Engineering, Built Environment and Information Technology UNIT FOR URBAN CITIZENSHIP

Department of Architecture

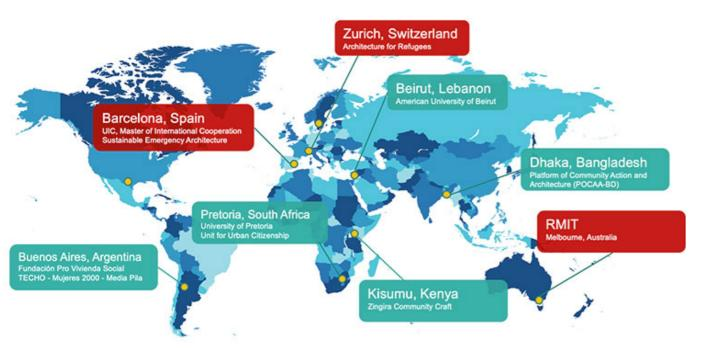
South Africa. 2009. Department of Human Settlements National Housing Code: Upgrade of Informal Settlements Programme. Volume 4: Part 3. Available at

http://www.dhs.gov.za/sites/default/files/documents/national_housing_2009/4_Incremental_Interventions/5%20Volume%204%20Upgrading%20Infromal%20Settlement.pdf. Accessed 21 April 2021.



(d)
reality studio
feb-june 2021





REALITY STUDIO 2021 - 'Cross-Cultural Collaborations: Extreme Environments during Pandemics'

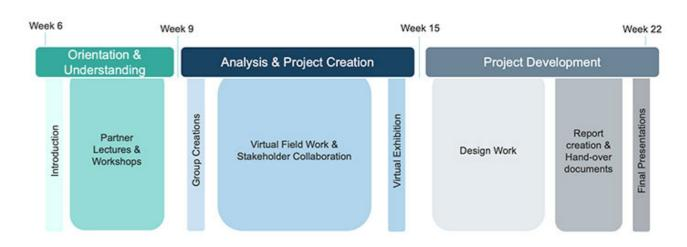
Reality Studio is an international educational platform in the Master Program Design and Planning Beyond Sustainability (MPDSD), at Chalmers University Architecture and Civil Engineering Department.

The mission of the studio is for the students, through their coursework, develop and plan for the implementation of resilient, culturally appropriate, healthy and innovative design solutions that support dignified human everyday life. These design solutions are situated in real-world extreme environments (often in a challenging foreign context), and co-created through collaboration with local communities, NGOs, universities, governmental institutions and other organisations.

Reality Studio aims to bring students into close contact with a range of global perspectives, and to learn and co-create spatial design approaches and methods to deal with challenges such as urban poverty, injustice, climate adaptation among others. The topic for Reality Studio 2021 is 'Cross-Cultural Collaborations: Extreme Environments during Pandemics' dealing with the message of 'Designing for Dignity'.

With the point of departure of the global Covid-19 pandemic, this year's Reality Studio is carried out as a collaboration between the 21 Chalmers students and local partners and stakeholders around the world (including several Universities and NGOs). The Reality Studio 2021 is working within five different contexts: Pretoria (South Africa), Dhaka (Bangladesh), Kisumu (Kenya), Beirut (Lebanon) and Buenos Aires (Argentina).

During the first 3 weeks of the course, all students and teachers from Reality Studio and the other partner universities involved (in some cases, over 70 people simultaneously connected), worked together in 5 iterations of 2-days intensive workshops about each of the contexts. Collaborative distance-based research about each context's main socio-economic and spatial characteristics and challenges was here made in dialogue with local partners digitally connected through Zoom and Miro. After that, and during 6 weeks, in a Virtual Field Study, smaller project teams of students have been working together in different assigned contexts and in collaboration with the respective stakeholders. This has been a period for developing and applying methods and tools for distanced-based communication between partners and organizations, as well as for the collection of specific information and data about the contexts and communities. This has helped to fine-grain the definition of the topics and focus for the work on the coming project proposals that will try to address specific identified challenges locally. The Virtual Field Studies will be closed with a public and online exhibition of the worked produced, to be launched on April 9th. In the last 8 weeks of the Reality Studio, the students will continue their global collaborations towards the design of their project proposals to be handed over to the respective communities and partners for eventual implementation or further development.



Below is the link to an article at UIC Barcelona, with more details about Chalmers and Reality Studio's involvement in the Beirut-case collaboration. Together, students from Chalmers, UIC Barcelona, AUB and RMIT are currently working on the planning and design components of a post-disaster recovery and reconstruction plan in Bourj Hammoud after the August 4, 2020 port explosion in Beirut, Lebanon.

Link to article at UIC Barcelona

Main partner organizations:

country	city	organizations
South Africa	Pretoria	Univerity of Pretoria NGO: Play Africa
Bangladesh	Dhaka	NGO: Platform of Community Action and Architecture (POCAA-BD)
Kenya	Kisumu	NGO: Zingira Community Craft (Zingira)
Lebanon	Beirut	American University of Beirut (AUB) Universitat Internacional de Catalunya (IUC)
Argentina	Buenos Aires	NGO: TECHO (roof) - "roof for my country" NGO: Fundación Pro Vivienda Social (FPVS)



- Department of Architecture at the University of Pretoria
- Platform of Community Action and Architecture (POCAA) in Bangladesh
- Zingira Community Crafts in Kisumu, Kenya
- Masters Programme in International Cooperation and Sustainable Emergency Architecture at the UIC Barcelona
- American University of Beirut (AUB) in Lebanon
- TECHO in Argentina
- Fundación Pro Vivienda Social (FPVS) in Argentina

Other organisations involved:

- Master of Disaster, Design and Development (MoDDD) at RMIT
- Architecture Sans Frontières International (ASF-Int), ASF-Portugal and ASF-Sweden
- Architecture for Refugees, AfR and AfR-Switzerland
- Göteborgs Stad och Västra Götalandsregionen (**Child Perspective**)
- other expert-lecturers, and several NGOs, CBOs and communities in the different contexts of collaboration

FACEBOOK and INSTAGRAM updates:

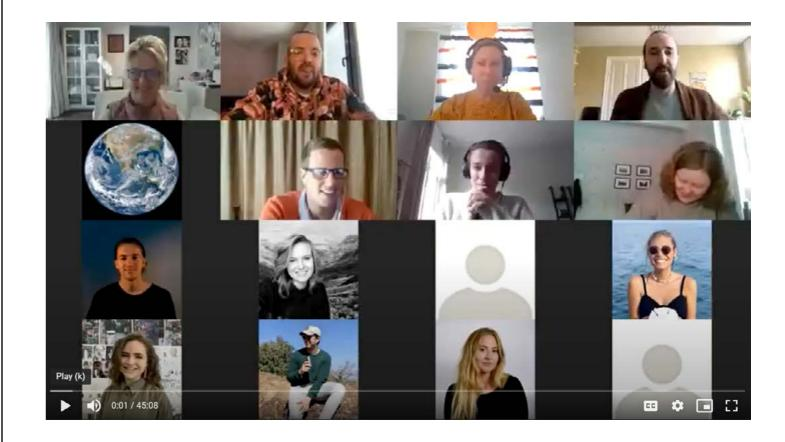
All students have started working with their respective contexts since last week. For each week day, 1 context/project is being reporting 1 update from their work in progress.

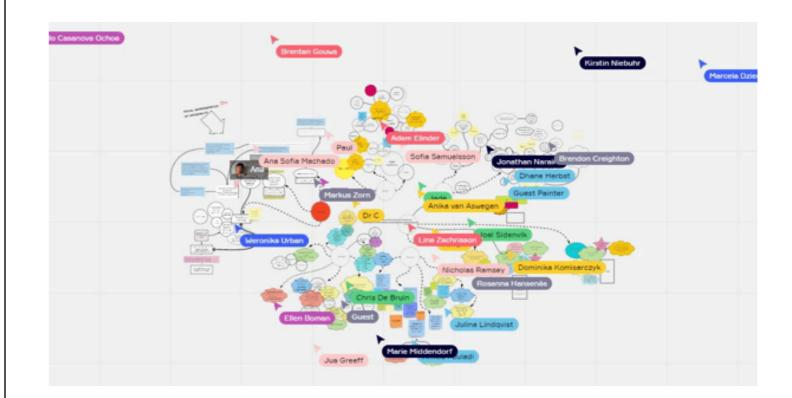
Facebook: https://www.facebook.com/RealityStudioMPDSD Instagram: https://www.instagram.com/reality_studio_mpdsd/

The teaching team from ACE:

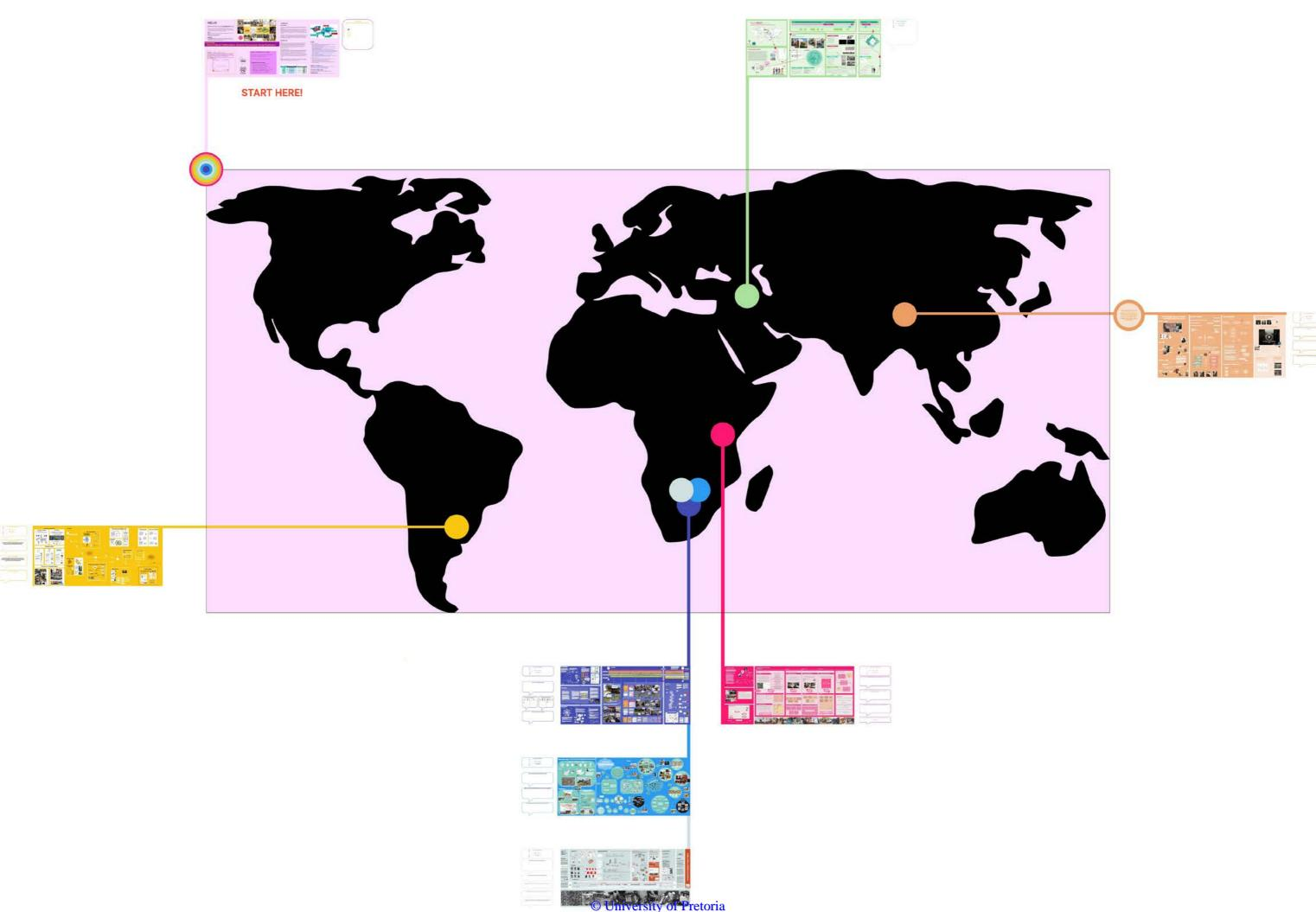
Emilio Brandao, **brandao@chalmers.se** (examiner) and Shea Hagy, **shea.hagy@chalmers.se** (coordinator)

Liane Thuvander, Catarina Östlund, Larry Toups, Jonathan Edgardo Cohen











(e)
ethics
approval
2021





Faculty of Engineering, Built Environment and Information Technology

Fakulteit Ingenieurswese, Bou-omgewing en Inligtingtegnologie / Lefapha la Boetšenere, Tikologo ya Kago le Theknolotši ya Tshedimošo

9 June 2021

Reference number: EBIT/79/2021

Ms A van Aswegen Department: Architecture University of Pretoria Pretoria 0083

Dear Ms A van Aswegen

FACULTY COMMITTEE FOR RESEARCH ETHICS AND INTEGRITY

Your recent application to the EBIT Research Ethics Committee refers.

Conditional approval is granted.

This means that the research project entitled "Masters Professional Mini-Dissertation in Architecture, Landscape Architecture and Interior Architecture (Group / Blanket)" is approved under the strict conditions indicated below. If these conditions are not met, approval is withdrawn automatically.

Conditions for approval

This application is approved based on the summaries provided.

Applications from each student (including application forms and all necessary supporting documents such as questionnaire/interview questions, permission letters, informed consent form, etc) will need to be checked internally by the course coordinator/ supervisor. A checklist will need to be signed off after the checking.

All of the above will need to be archived in the department and at the end of the course a flash disc / CD clearly marked with the course code and the protocol number of this application will be required to be provided to EBIT REC administrator.

No data to be collected without first obtaining permission letters. The permission letter from the organisation(s) must be signed by an authorized person and the name of the organisation(s) cannot be disclosed without consent. Where students want to collect demographic the necessary motivation is in place.

This approval does not imply that the researcher, student or lecturer is relieved of any accountability in terms of the Code of Ethics for Scholarly Activities of the University of Pretoria, or the Policy and Procedures for Responsible Research of the University of Pretoria. These documents are available on the website of the EBIT Ethics Committee.

If action is taken beyond the approved application, approval is withdrawn automatically.

According to the regulations, any relevant problem arising from the study or research methodology as well as any amendments or changes, must be brought to the attention of the EBIT Research Ethics Office.

The Committee must be notified on completion of the project.

The Committee wishes you every success with the research project.

Prof K.-Y. Chan

Chair: Faculty Committee for Research Ethics and Integrity
FACULTY OF ENGINEERING, BUILT ENVIRONMENT AND INFORMATION TECHNOLOGY



Faculty of Engineering, Built Environment and Information Technology

Fakulteit Ingenieurswese, Bou-omgewing en Inligtingtegnologie / Lefapha la Boetšenere, Tikologo ya Kago le Theknolotši ya Tshedimošo

339

Reference number: EBIT/259/2020

Dr C Combrinck Department: Architecture University of Pretoria Pretoria 0083

Dear Dr C Combrinck

FACULTY COMMITTEE FOR RESEARCH ETHICS AND INTEGRITY

Your recent application to the EBIT Research Ethics Committee refers.

Conditional approval is granted.

This means that the research project entitled "Urban Citizen Studios: Public Interest Design" is approved under the strict conditions indicated below. If these conditions are not met, approval is withdrawn automatically.

Conditions for approval

Conditional approval on the understanding that:

- Applications from each student (including application forms and all necessary supporting documents such as questionnaire/interview questions, permission letters, informed consent form, researcher declaration etc) will need to be checked internally by the supervisor. A checklist will need to be signed off after the checking.
- All of the above will need to be archived in the department and at the end of the course a flash disc / CD clearly marked with the course code and the protocol number of this application will be required to be provided to EBIT REC administrator.
- Any personal and demographic data (eg gender, income, education) have provided the motivation that is acceptable based on the supervisor's evaluation.
- Students using organizations data not publicly available or collecting data from employees have the permissions in place
- No data to be collected without first obtaining permission letters. The permission letter from the organisation(s) must be signed by an authorized person and the name of the organisation(s) cannot be disclosed without consent.
- Images and observation of people will require consent. Images and observation of minors are prohibited.

This approval does not imply that the researcher, student or lecturer is relieved of any accountability in terms of the Code of Ethics for Scholarly Activities of the University of Pretoria, or the Policy and Procedures for Responsible Research of the University of Pretoria. These documents are available on the website of the EBIT Ethics Committee.

If action is taken beyond the approved application, approval is withdrawn automatically.

According to the regulations, any relevant problem arising from the study or research methodology as well as any amendments or changes, must be brought to the attention of the EBIT Research Ethics Office.

The Committee must be notified on completion of the project.

The Committee wishes you every success with the research project.

Prof K.-Y. Chan

Chair: Faculty Committee for Research Ethics and Integrity
FACULTY OF ENGINEERING, BUILT ENVIRONMENT AND INFORMATION TECHNOLOGY



For office use only			
Assigned EBIT tracking number	EBIT/	/	
Date received			

UNIVERSITY OF PRETORIA

FACULTY OF ENGINEERING, BUILT ENVIRONMENT AND INFORMATION TECHNOLOGY FACULTY COMMITTEE FOR RESEARCH ETHICS AND INTEGRITY

(EBIT Ethics Committee)

APPLICATION FOR APPROVAL OF A RESEARCH PROJECT

This application form must be read with the relevant UP regulations, as documented in the Code of Ethics for Scholarly Activities, and the Policy and Procedures for Responsible Research. By completing and submitting this form, you declare that you have read these two documents and understand the regulations.

Important: Each item must be completed.

Complete the form in your word processor. Forms completed in handwriting are not accepted.

Where applicable, underline the correct answer (e.g. Yes or No).

1. RESEARCHER DETAILS: (Please include your Supervisor details in this section if you are a student)				
Applicant details:		University of Pretoria supervisor details:		
Initials and surname:	C Combrinck	Initials and surname:	C Combrinck	
Title:	Dr	Title:	Dr	
Email:	Carin.Combrinck@up.ac.z a	Email:	Carin.Combrinck@up.ac.z a	
Phone:	012 420 6536	Phone:	012 420 6536	
Employee/student number:	05075718	Employee number:	05075718	
Department:	Architecture	Department:	Architecture	
Are you a student (yes or no):	No		No	

2. RESEARCH PROJECT TITLE (use a descriptive title)

Urban Citizen Studios: Public Interest Design in South Africa

3. RESEARCH PROJECT DETAILS

- **3.1 Provide a complete but concise description** (no more than 5000 characters, including spaces) of the study objectives and study design, so that the relevant ethical aspects can be identified.
 - From this, please identify the aspects clearly that you believe require ethics clearance.
 - Please note: do NOT submit a complete research proposal. The Ethics Committee will not consider this, but will only consider the
 documents required for submission of an application.

The Urban Citizen Studios are situated in the Honours (NQF Level 8) and Masters (NQF level 9) level of the UP Department of Architecture. A requirement of these studios is for the students to engage with specific networks of communities that have an established relationship with the department that has existed for more than five years in the Mamelodi East area as well as Moreleta Park as part of their introduction into the field of Public Interest Design. Following on the successful conclusion of the NRF/STINT project "Stitching the City: From Micro data to Macro views", a methodological framework was developed for the collection, management and sharing of data that may continue to inform work done in these studios. This methodology is reliant on face-to-face and on-line engagement with a variety of stakeholders, that includes the following research instruments: Unstructured interviews; Workshops; Transect Walks; Surveys; Visual Journals; Observation. Data is then captured on platforms such as: Maptionnaire; Kobo Toolbox; Aerial or drone imagery; GIS and archives.

From this data, students are expected to develop Community Action Plans in collaboration with the stakeholders, followed by CoDesign processes that may include the physical implementation of prototypes. In support of these studios, students will also participate in the project documenting Public Interest Design in South Africa. The project proposes the cinematic documentation of selected architectural interventions in South Africa since 1994 that represent a paradigm shift towards Public Interest Design. In reference to Kim's (2018) Conceptual Taxonomy, nine episodes are proposed, in which the following themes will be used to categorise the work:

- Design as Political Activism
- Open-source Design
- Advocacy Design
- Social Construction
- Collective Capability
- Participatory Action Research and Practice
- Grassroots Design Practice
- Pro Bono Design Services
- Architect-Facilitator

Interviews with the architects and project team members, clients and affected communities are proposed, with specific attention to the processes that governed the inception, implementation and consequence of the interventions. Documentation of the contextual circumstances and tangible quality of these interventions will be undertaken by students enrolled for their professional Honours and Masters degrees in Architecture, Landscape and Interior Architecture, in collaboration with a professional team of documentary film-makers. Interviews with architects that have undertaken significant projects in other parts of Africa will be included to contextualise progress in the discourse on a continental level.

Why is this important? Despite the radical political transformation promised in the democratic elections of 1994, the people of South Africa remain adversely affected by the socio-spatial legacies of a segregated urban landscape. The contributions by architects to address these challenges go largely unnoticed and remain marginalised, even within the mainstream profession. The purpose of this project is to bring to the fore the significant and important work that has been done in this space, which may be seen as establishing a basis for the promotion of Public Interest Design as a legitimate and potentially mainstream pursuit of the architectural profession in this country.

The objective is to document projects that have been implemented in South Africa since 1994, to foreground the value of an emphasis on Public Interest Design, thereby establishing a sound platform for including this in mainstream architectural education and praxis. The series of documentary films will explore and illustrate how these projects were undertaken and how they have impacted on their communities over time.

Yes No

If Yes, please answer the next question. If No, ignore the next question.



 Please submit your questionnaire, survey questions or interview questions with your application. This will be a separate file that should be submitted as a pdf file, using this filename format: Questionnaire.pdf or Survey.pdf 3.2.1 Does your questionnaire/survey include any personal questions? (including ANY of the following: name, address, email address, any other information by which a respondent can be identified, gender, age, race, income, medical status)? 	Yes	No
 3.3 Are employees of a firm, organisation or institution questioned as informant in this study? If Yes, please submit letter(s) of permission from this entity to carry out this study. It should be clear that the person giving permission is authorised to do so and should be on a company letterhead and should include the date and that person's signature. Where required, your application cannot be considered without this permission. This letter should be submitted as a pdf file, using this filename format: CompanyPermissionLetter.pdf 	Yes	<u>No</u>
 3.4 Will you be surveying or questioning UP students or UP personnel in this study? If Yes, you need to submit a letter or email from the Dean that provides permission for you to include UP personnel or students as participants in your study. Where this is required, your application cannot be considered without this permission letter. This letter should be submitted as a pdf file, using this filename format: DeanPermissionLetter.pdf 	Yes	<u>No</u>

4. RESEARCH PARTICIPANTS		
Does the project involve people as participants, either individually or in groups?	Yes	No
If Yes, please answer questions 4.1 to 4.7. If No, continue to section 5.		
4.1 Does the study involve people as informants, or does it involve		
<pre>people as research subjects? Informants are people of whom you require an opinion, e.g. people that are interviewed or that</pre>	<u>Informants</u>	Subjects

Research subjects are people that actively take part in research, e.g. where biological measurements are made (e.g. heart rate) or where people take part in behavioural tasks (e.g. listening tasks)

4.2 Describe possible safety and health implications that participation in the project may pose.

4.3 What is the expected duration of participation of people in the project?

People will participate intermittently on a voluntary basis. The duration of the studios extends over the academic year.

4.4 Describe the manner in which confidential information will be handled and in which confidentiality will be assured.

No geographic or personal references (name, address, ID, occupation, age, income etc) that may accidentally imply the identity of the interviewees will be included in the interview/ survey/ focus group discussion. Interviewees or survey participants will be asked to give consent to be surveyed, interviewed, recorded or quoted. If they request that certain parts of the interview cannot be made known, it will be deleted and not used in the study.

4.5 Please explain how and where data will be stored. It should be clear that data will be appropriately protected (e.g. password protected in encrypted files).

Data will be stored on a password secured electronic devices.

4.6 Is remuneration offered to subjects for participation? If yes, please expand.

No

None foreseen

4.7 INFORMED CONSENT/ASSENT

Informed consent is a requirement for *all* studies. All participants need to provide individual informed consent, which the researcher should keep on record. An example for an informed consent form appears on the website, but this should be adapted to be very specific about your study and what you will require of participants.

Please submit your informed consent form (an example of the form that you will use) with your application. This should be submitted as a pdf file, using this filename format: InformedConsent.pdf

4.7.1. Please describe what you will do to obtain informed consent/assent from your participants (or their caregivers in the case of underage participants).

We will explain the research project to the interviewee and ask their permission to be surveyed, interviewed, recorded and/or quoted. If they request that certain parts of the interview cannot be made public or published, it will be deleted and not used in the study. We will explain that they will remain anonymous, that the data will be securely stored and that some information might be used for publication purposes. All discussions will include translation to ensure that communication is clear.

4.7.2 Detail the measures you will take to ensure that participation is voluntary.



We will explain to the interviewees/ survey participants that they may refrain from participation or stop the interview/ survey if they do not feel comfortable at any stage. All discussions will include translation to ensure that communication is clear.

5. ENVIRONMENTAL IMPACT and HAZARDOUS MATERIALS

SI EITTEN TENTAL EITT ACT UND TIALEARD COST TATEREALS		
5.1 Does the project have a potentially detrimental environmental impact, or	Yes	No
are hazardous materials used in the project?	163	140

- If Yes, you will need to submit a letter of approval from the Department of Facilities and services, Occupational Health and Safety division, before the Ethics Committee can consider your application.
- If section 5 (this section) is the only aspect of your project for which you require clearance from the Ethics Committee (i.e. no people or animals are included in your study), you should not apply to the Ethics Committee, but should apply for clearance directly to the Occupational Health and Safety division.
- If No, continue to section 6.

6. DISSEMINATION OF DATA

6.1 How and where will your results be published and/or applied?

Through architectural filmmaking, it is proposed that the dynamic field of Public Interest Design may be conveyed not only to those within the architectural profession but also to the public at large. In addition, through the publication of a printed and e-book, the academic rigour supporting the documentary film may become widely available and recognised as an educational and practice resource.

7. **DECLARATION** (Tick the relevant boxes)

- I accept and will adhere to all stipulations pertaining to ethically sound research as locally, nationally and internationally established.
- I will conduct the study as specified in the application and will be principally responsible for all matters related to the research.
- I shall communicate all changes to the application or any other document before any such is executed in my research, to obtain the necessary permissions from the Ethics Committee.
- I will not exceed the terms of reference of the research application or any other documents submitted to the Ethics Committee.
- I confirm that I'm not seeking ethics clearance for research that has already been carried out.
- I affirm that all relevant information has been provided and that all statements made are correct.
- I have familiarised myself with the University of Pretoria's policy regarding plagiarism

 http://www.aibrary.up.ac.za/plagiarism/index.htm. Plagiarism is regarded as a serious violation and may lead to suspension from the University.

Please submit the completed Declaration By The Researcher form with your application.

Please submit this as a pdf file with this filename format: Declaration.pdf

8. SUBMISSION CHECKLIST

Each item to be submitted should be submitted as a separate pdf file, using the naming convention given earlier in this document or below.

8.1 Have you submitted confirmation that the research proposal has been approved?		No	
Please submit as a pdf file with this filename format: Confirmation.pdf			

Please submit as a pdf file with this filename format: Confirmation.pdf

© University of Pretoria

345

8.2 Have you submitted your application form (this form)? Please submit as a pdf file with this filename format: ApplicationForm.pdf	<u>Yes</u>	No	
8.3 Have you submitted your survey questions, questionnaire or interview questions (where applicable)? Please submit as a pdf file with this filename format: Questionnaire.pdf	Yes	No	N/A
8.4 Have you submitted the <i>Declaration by the researcher</i> form? Please submit as a pdf file with this filename format: Declaration.pdf	<u>Yes</u>	No	
8.5 Have you submitted the <i>Informed consent form</i> ? Please submit as a pdf file with this filename format: InformedConsent.pdf	<u>Yes</u>	No	
8.6 Have you submitted permission letters from firms, institutions or organisations where required? Please submit as a pdf file with this filename format: CompanyPermission.pdf	Yes	No	N/A
8.7 Have you submitted a permission letter from the Dean where required? Please submit as a pdf file with this filename format: DeanPermission.pdf	Yes	No	N/A





ETHICS APPLICATION: DEPARTMENT OF ARCHITECTURE

URBAN CITIZEN STUDIOS PUBLIC INTEREST DESIGN IN SOUTH AFRICA

APPENDIX A

SECTION A: URBAN CITIZEN STUDIOS

Observation and physical mapping:

- 1. Social networks & nodal points of energy
- 2. Building fabric density and typology
- 3. Position, size and impact of Institutions of learning, churches, health facilities
- 4. Prevalence and reach of NGO's
- 5. Street, sidewalks and public accessibility
- 6. Security: Tangible and intangible systems
- 7. Retail stratification: Informal trade, SSME's, franchises, large retail outlets, central markets, food distribution networks
- 8. Densification, infill and anchoring strategies to redefine, revitalise and support distressed and isolated urban neighbourhoods
- 9. Intersection of formal and informal sectors as it relates to shelter, health, commerce and cultural activities
- 10. Opportunities for the production and processing of food (Food sovereignty)
- 11. Access to potable water, sanitation, electricity
- 12. Condition and functionality of soft and hard infrastructure
- 13. The role of green infrastructure in shaping environments: biodiversity, water management and harvesting, climatic conditions

Open interview/ focus group questions in support of observations and mapping:

- 1. Spatial perception questions:
 - a. Do you visit this part of the city regularly?
 - b. What are reasons for you to come to this area?
 - c. How do you feel about the city of Tshwane in general? Please elaborate
 - d. What activities do you typically enjoy to partake in general? Why?
 - e. Please describe the quality of the amenities you use; School, church, sport, shopping, clinic: eg. Well maintained, poor condition, easy to use, safe, scary?
 - f. What are your impressions of this space?
 - g. Have you noticed changes to this space over time? Please explain





ETHICS APPLICATION: DEPARTMENT OF ARCHITECTURE

URBAN CITIZEN STUDIOS PUBLIC INTEREST DESIGN IN SOUTH AFRICA

APPENDIX A

- h. On a scale of 1 to 10 how will you rate these spaces? Please explain why you say so
- i. Which qualities of the space do you find pleasant? Why?
- j. Which qualities do you not enjoy/ would you like to change? Why?
- k. Do these spaces remind you of anything specific? Please elaborate
- I. Which features stand out for you? Please describe them
- m. Do you feel safe in this space? Explain
- n. Do you enjoy this space? Explain
- 2. Transport related questions:
 - a. Please describe the route between your home and amenities: School, church, sport, shopping, clinic
 - b. Please describe the route you travel between home and work.
 - c. Please describe the type of transport you use: How far (how many hours) do you walk every day/ bicycle/ car/ bus/ train?
- 3. Social network-related questions:
 - a. Please describe the groups you are connected to and how often you meet, such as: family; school (friends and parents); sport clubs; church; savings groups; support groups; residents' committees; NGO's or NPO's; arts & crafts groups; any other?
 - b. Please explain your use of the internet: Do you use your cellphone or computer? How many hours a day are you connected? How do you acquire data?
 - c. Where do you prefer to do your shopping for food/ clothes/ furniture/ electronics? Please explain why you choose these places?
- 4. Expenditure related questions:
 - a. How do you manage your monthly income? What are the things that you spend your money on and what do you do when you run short?
 - b. Do you own your home/ pay rent/ informal dweller?
- 5. In the case of home-run businesses:
 - a. Do you conduct any type of business from your home? How did you decide to choose this type of business?







ETHICS APPLICATION: DEPARTMENT OF ARCHITECTURE

URBAN CITIZEN STUDIOS PUBLIC INTEREST DESIGN IN SOUTH AFRICA

APPENDIX A

- b. What are the benefits of running your business from home?
- c. Have you made any additions to your home to accommodate your business? Please explain.
- d. Did you make use of an architect/ builder/ quantity surveyor or anyone else to help you?
- e. Did you need to have plans approved for any of the changes?
- f. Would you be interested in moving to another premises, if so why and where to?
- 6. In the case of informal trade:
 - a. How did you decide to choose the place where you trade?
 - b. What type of produce do you sell and why?
 - c. How do you manage your business?
 - d. What type of profit do you hope to make?
 - e. What improvements have you made to your trading stall and what are you still planning to improve?
 - f. Do you need any type of permission to trade in this place? How do you have to apply?
- 7. More business-related questions:
 - a. Who are your main suppliers? Where are they situated and how often do you buy stock?
 - b. Who are your customers?
 - c. What times of the day do you trade?
 - d. How long has your business been operational?
 - e. How many people do you employ and how do you manage them?
 - f. Is your business registered or informal?
 - g. Is your business part of a network, savings scheme, co-operative or buying group? Please explain.
 - h. What are the biggest problems facing your business? How do you usually deal with these problems?
- 8. Food security questions:
 - a. Do you plant your own vegetables? Explain where/ how/ why/ how much?





ETHICS APPLICATION: DEPARTMENT OF ARCHITECTURE

URBAN CITIZEN STUDIOS PUBLIC INTEREST DESIGN IN SOUTH AFRICA

APPENDIX A

b. Do you keep animals on your property for food? Explain where/how/why /how much?

SECTION B: PUBLIC INTEREST DESIGN

- 1. Processes that governed the inception of the project
 - a. How were you involved or included into the project?
 - b. What role did you undertake in the decision-making processes?
 - c. What is your design background?
 - d. How transparent were the power relations governing the project?
- 2. Implementation and consequence of the intervention
 - a. How has the intervention impacted you?
 - b. How has the intervention impacted your social networks?
 - c. How significant is this project to its socio-economic, cultural or material context?
- 3. Contextual circumstances and tangible qualities that are significant
 - a. Please describe any aspects of this project that have been significant to your experience of it.





Informed Consent Form (Form for research participant's permission)

1. Project Information

1.1. Title of research Project:

Urban Citizen Studios: Public Interest Design in South Africa (Research Focus: Moreleta Park Integration Project).

1.2. Researcher's details:

Dr. C Combrinck, Department of Architecture, University of Pretoria.

1.3. Research study description:

This research inquires into contextual factors, historic evolution, social construction, and typology within the Moreleta Park / Pretoria area. From this data, students are expected to develop Community Action Plans in collaboration with the stakeholders, followed by CoDesign processes that may include the physical implementation of prototypes. The conversation will be recorded and data will be stored securely. Some of the results may be published and although participants will remain anonymous, some of their answers might be quoted in the publications. If it is requested that certain parts of the interview cannot be made public or published, it will be deleted and not used in the study.

Inforn	ned Consent		
2.1.	I,my permission for participation in the project as exresearcher.	hereby voluntarily grant plained to me by the	
2.2.	The nature, objective, possible safety and health in explained to me and I understand them.	mplications have been	
2.3.	I understand my right to choose whether to participe the information furnished will be handled confident results of the investigation may be used for the put	ially. I am aware that the	
2.4.			
	 I give permission for the interview to be recorded I give permission for notes to be taken: Y / N 	ed: Y/N	
	Signed:	Date:	
	Witness:	Date:	
	Researcher:	Date:	

