

Revitalised Intersections, VOL. 1

By YP Mudaly

Conclusion

09.

Reflecting on the final dissertation

9.1. Introduction

According to Diedrich, Dahl and Babette who wrote about port-city theory in a volume of the Portus Journal (2020: 1); they contributed towards the dissertations normative position regarding port and harbour transformation. The authors scripted that port-cities are meant to be understood as "as complex human- environment systems" (2020: 1), meant to reflect the sustainable requirements for the 21st century city and create contemporary landscapes and unique urban enclaves in the city which add value to harbour industry. The dissertation focused on the Port of Durban and the adjacent Point Waterfront which, through dereliction and devolvement, has required an adaptation of the historic fabric in order to conserve and transform the area into a valuable long-standing environment benefiting both the Transnet National Port Authority and the city of Durban. The intention was to mediate the ownership of land parcels on Mahatma Gandhi Road and create an architecture which brought in users to a mixed use space which served port operations as well as considered recreational activity for waterfront users.

Reflection on Normative 9.1.1. **Position**

Challenges facing the competitiveness of South Africas Eastern Ports shifted the traditional Durban Harbour handing of coal and hard commodities to the Richards Bay Port and the newly designed Southern Basin (Rodrigue, Cooper and Merk 2014, Barradas 2018), as such the new language of the Durban Port with the emergence of KZN shippings deal with MSC centred around a tourism hub and business district. The opportunity to uplift existing infrastructure and add value space would contribute to the old sailor town narrative of the Durban Port (Lee 2012).

Reflection on Design Investigation

This dissertation was conditioned through two positions. First, the historical and current ownership of land parcels and management of facilities and infrastructure in the Point Waterfront district. The investigation lead to how the mismanagement and inefficiency of the port produced the current mismanagement and inefficiency and this was addressed to create a resident adaptation of the urban context which

This dissertation was generated as a quintessential port-city transformation scheme, questioning the notion of how ports are run in order to determine programmatic requirements for spatial insertion and identify the nature of the current landscape and operational spaces between the city and harbour boundaries. By occupying a site which was situated on the periphery of the city boundary and harbour boundary, the dissertations intention was to develop an approach to a successful transformative urban scheme which utilised theory from HenrI Lefebvre's (1991) 'La production de l'espace'. The

would result in the architecture. Secondly,

adaptability of building space and the

chosen site depended on the reuse

the urban context was analysed through the

potential of its form, layout and context and

relation to programmes around it such as

system. In order to grasp the requirements

of space and contribute to the context of the

the uShaka marine world with the canal

city, investigations were guided by such

anchor infrastructure and analysed through the common rituals and buildings around the chosen site. This research stream was done concurrently with writings concerning the current affairs of the port and its infrastructure capacity (Maharaj 2013) and precedent works regarding international port frameworks and their operational nature with such intersecting boundaries to

anchor & proximity theory existing significant sites to enrich a grander area of space which, from this strategy, focused on bringing in the urban quality of space into the built form through programme or supported civic routes through circulation of site. This created an identity of a new metropolitan contemporary space derived from a tabula rasa pertaining to the condition of space in the Durban harbour and alchemy of user requirements to contribute to an urban and architectural place making in the newly designed Point Waterfront.

the city.

9.1.3. Reflection on Design and **Technological Intentions**

The intention of the architectural design monumentalised the original building facades of the site and was inspired by the design approach of the precedent of the Chippendale Brewery Yard (Archdaily 2015). The new design approach was a sensitive approach to add the spatial logic of the existing space whilst allowing a new format in context which structures technology and new programme such as retail and office offerings.

At the end of the day, the main goal of the architecture is to combine all layers of continuity into a space which celebrates

9.1.4. Fulfilment of research into architectural field

The body of the dissertation focused on themes of resilience, identity and governance which guided the design approach of incorporating different spaces to satisfy all end users and stakeholders. Port-cities have the capacity to not only be centres for economic and ergonomic success but also contexts which enrich threshold to and from city through sea networks and overseas trading routes. This

innovation and progression through a discourse of identity. This architecture then becomes resilient because the ruin doesn't only survive, but it adapts for new use, through the emergence of circulation and the spatial interaction with people and the landscape.

The technical approach emphasised the juxtaposition between the old facade and new materials/space by contrasting materiality and catering for new materials such as water in the scheme through the canal and drainage. The new materials introduced include steel and concrete

identity shapes the way a city like Durban was founded (Transport 2021) and how its identity is changed through modern intervention and requirements.

The urban study reviewed the capacity of the region and morph its decay and derelict nature to reflect abundance and virtuosity through adaptive space reuse which consolidated the resilience through change.

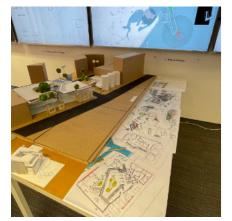
structures, resting adjacent to the old parts by complementing old masonry walls whilst respecting the linear threshold of the ruins.


Conclusion

The dissertation fundamentally promotes cooperation of landowners and governing bodies to reconcile transformation on the urban to architectural scale through amplifying existing character of space and reconnecting urban remnants of the past to relocate regenerative potentials in context.


Conclusion Conclusion

9.2. Final Presentation

















vi. Images of final crit (Author 2021)














Figure Captions

Fig. i. Macro to Micro map analysis diagram (Author 2021)				
Fig. ii. Port operational management diagram pertaining to Durban Harbour and scale of operations (Author 2021)				
Fig. iii. Urban framework map outlining current handing of port import/export and colour coded locality. (Author 2021, Mapbox 2021)				
Fig. iv. Diagram of neoliberal interface parties (Author 2021)	6			
Fig. v. New faces of harbour cities adaptation diagram (Dündar et al. 2014)	7			
Fig. vi. Durban point waterfront diagram (Autho 2021)	or 8			
Fig. vii. Co-operation between port handling an identity diagram (Author 2021)	nd 9			
Fig. viii. Diagram of Durban Port (Author 202	1)			
Fig. ix. Port precedent typologies. (Mapbox 2021)	17			
Fig. x. Port interface diagram (Author 202	1) 19			
Fig. xi. Architecture relation to water body (Author 2021)	21			
Fig. xii. Interview results diagram (Author 202	1)			

Fig. xiii.Ingredients for a good port city. A -

interface. (Author 2021)

proximity. B - transit oriented access. C - public

Fig. xv. Adding recognisable figure in landscape (Author 2021) 28
Fig. xiv. Port as it exists without recognisable figure in landscape (Author 2021) 28
Fig. vii. Durban Port, East coast of KZN. (Mapbox 2021)
Fig. i. Images from CONTI, A. 2012. Puerto Madero, Buenos Aires, Evolution of a Warehouse Area. ICOMOS, 54, p.134-139.
Fig. xvi. Puerto Madero (Author 2021, Mapbox 2021) 31
Fig. i. Images from MEURS, P. 2012. Rotterdam: from Port City to Harbor Landscape. ICOMOS, 54, p.109-112.
Fig. xvii. Port of Rotterdam (Author 2021, Mapbox 2021) 33
Fig. xviii. Existing port operations - Durban Port. Map exited from (Author 2021, Mapbox 2021)35
Fig. xix. History of the Durban Port 1945-2048 onwards (Lumby 1992: 110-111, Transnet 2019: 31, Author 2021)
Fig. xx. Alove: Layering of Transnet development plan (Transnet 2019:31, Author 2021) and City Plan (Openstreetmap 2021) 37
Fig. xxi. Existing Map of Point Waterfront (GoogleMaps 2021) 40
Fig. xxiv.Below: Anchor infrastructure (Author

2021)

27

Fig. xxiii. Right: Existing Map of Point Waterfront (Author 2021, GoogleMaps 2021) 42					
Fig. xxii. Left: Durban Port anchor infrastructure (Author 2021, Openstreetmap 2021) 42					
Fig. xxv.	Urban ambitions of site (Author 20	021) 44			
•	Fig. xxvi. Precinct allocation plan for Point Waterfront (Allopi 2021) 45				
•	Right: Arial drawing of Point Author 2021)	47			
Fig. xxvii.Le (Author 202	eft: Site selection process diagram 1)	1 47			
Fig. xxix.	Images taken on site (Author 20	021) 48			
Fig. xxx.	Images taken on site (Author 20	021) 49			
Fig. xxxi.	Images taken on site (Author 20	021) 50			
Fig. xxxii.	Images taken on site (Author 20	021) 51			
Fig. xxxiii. Climate analysis of Durban and entrance threshold to port (Author 2021, Mapbox 2021)					
Fig. xxxiv. S Openstreetr	ite analysis map (Author 2021, map 2021)	53			
Fig. xxxv. Si	te analysis map (Author 2021, map 2021)	54			

Fig. xxxvi. Site analysis map (Author 2021, Openstreetmap 2021)	55
Fig. xxxvii. Site analysis map (Author 2021, Openstreetmap 2021)	56
Fig. xxxviii. Site analysis map (Author 2021, Openstreetmap 2021)	57
Fig. xxxix. Site analysis map (Author 2021, Openstreetmap 2021)	58
Fig. xl. Site analysis map (Author 2021, Openstreetmap 2021)	59
Fig. xli. Left: Arial drawing of Point Waterfront (Author 2021)	63
Fig. xlii. Right: Proximity diagram of Point Waterfront (Author 2021)	63
Fig. xliii. Left: UEM Sunrise urban development plan (Company 2021)	nt 65
Fig. xliv. Right: Analysis of UEM Sunrise urban development plan (Author 2021)	65
Fig. xlv. Existing Site and Harbour (Author 20	21) 66
Fig. xlvi. Bottom Left: Fish breeding typology canal (Author 2021)	in 68
Fig. xlvii. Bottom Right: Gondola activity in car (Author 2021)	nal 68
Fig. xlviii. Canal exploration diagram (Author 2021)	69
Fig. xlix. Below: Canal maquette (Author 20	21) 69

Fig. I. Images from AIVP. 2015. Plan the city with the port: guide of good practices. Available: https://www.aivp.org/wp-content/uploads/2021/01/AIVP-guide-of-good-practices-english_adherent.pdf [Accessed 2 June 2021].70				
Fig. li. Exp 2021)	loration diagram of precedent (Au	ithor 71		
Vigo [Onli Available:	ages from NOUEL, A. J. 2007. Port ne]. Paris: Ateliers Jean Nouel. http://www.jeannouvel.com/en/ ort/ [Accessed 28 April 2021].	of 72		
Harbour B Available: hasle-harb white?ad_	ages from PINTOS, P. 2019. Hasle tath / White [Online]. Archdaily. https://www.archdaily.com/53596bour-bath-source=search&ad_medium=searects [Accessed 2 July 2021].			
Fig. liv.Ex (Author 20	ploration diagram of precedent 021)	75		
Fig. lv.	Literation 1 Urban map (Author 2	2021) 76		
Fig. lvi.	Iteration 2 urban map (Author 2	2021) 78		
Fig. lvii.	Iteration 3 urban map (Author 2	2021) 80		
Fig. lviii.	Iteration 4 urban map (Author 2	2021) 82		
Fig. lix. Be 2021)	elow: Heritage ruins diagram (Auth	or 86		
Fig. lx.Rig	ht: Production of space diagram	86		

Fig. lxi. Belo	ow: Material strategy diagram (Autl	nor 88
Fig. lxii. Rigl (Author 202	ht: Architectural intention diagram 1)	88
Fig. lxiii. Co 2021)	ncept sketch of building (Author	92
Fig. lxiv.	Existing site (Author 20	21) 93
Fig. lxvii. Le 2021)	ft bottom: Silo diagram (Author	94
Fig. lxvi.	Left top: Steel diagram (Author 20	21) 94
Fig. lxv. Rig	ght: Iteration 2 concept (Author 20	21) 94
Fig. lxviii. lte	eration 1 concept section (Author	96
•	nterial and existing structure (Author 2021)	97
Fig. lxx. Her (Author 202	itage interface in structure diagrar 1)	n 97
Fig. lxxi.	Site block exploration (Author 20	21) 98

Fig. lxxii.Building manifestation exploration

Fig. lxxiii.lteration 2 concept section (Author

Fig. lxxiv. Iteration 2 concept 3D section (Author

(Author 2021)

2021)

Conclusion



Fig. lxxv. Iteration 2 Maquette 1 (Author	or 2021) 101	Fig. lxxxvi.Right: (Author 2021)	Iteration 3 new site plan
Fig. lxxvi. Programme diagram (Autho	or 2021) 102	Fig. lxxxv. Above space (Author 202	: 3D views of building in model 21) 112
Fig. lxxvii. Below: Iteration 2 ground floor concept (Author 2021)	plan 104	Fig. lxxxvii.Buildi (Author 2021)	ing concept diagram iteration 4 114
Fig. lxxviii. Right: Iteration 2 concept (Aut 2021)	hor 104	Fig. lxxxviii.	Final site plan (Author 2021) 116
Fig. lxxix. Iteration 2 maquette 2 (Author	r 2021) 106	Fig. lxxxix.3D dia (Author 2021)	agram Southern elevation
Fig. lxxx. Iteration 2 maquette 2 (Author	r 2021) 107	Fig. xc. 3D diagram 2021)	m Northern elevation (Author 119
Fig. vii. Co-operation between port handli identity diagram	ng and 107	Fig. xci. 3D diagra 2021)	am Southern elevation (Author 120
Fig. lxxxi. Images from ARCHDAILY. 2015. The Brewery Yard / Tzannes [Online]. Archdaily. Available: https://www.archdaily.com/770027/		Fig. xcii. 3D diagra 2021)	am Northern elevation (Author 121
the-brewery-yard-tzannes [Accessed 2 July 2021].		Fig. xciii.	Section A-A (Author 2021) 131
Fig. lxxxii. Precedent breakdown diagram (Author 2021)	109	Fig. xciv. Left bot	ttom: Section B-B (Author 2021) 133
Fig. Ixxxiii. Images from PINTOS, P. 2019. Student Residence REGA Exterior Landsca	•	Fig. xcvi.	Perspective 1 (Author 2021) 138
Ontwerpbureau Pauwels [Online]. ArchDa Available: https://www.archdaily.com/926 student-residence-rega-exterior-landscape ontwerpbureau-pauwels?ad_medium=ga	354/ e-	Fig. xcv. 3D Diagram of building for perspective (Author 2021)	
[Accessed 9 August 2021]. Photographs: \$ Chloki.	-	Fig. xcviii.	Perspective 2 (Author 2021) 140

Fig. c.	Perspective 3 (Author 2021) 142
Fig. xcix. 3D Diag (Author 2021)	gram of building for perspective 142
Fig. cii.	Perspective 4 (Author 2021)
Fig. ci. 3D Diagra (Author 2021)	m of building for perspective 144
Fig. civ.	Perspective 5 (Author 2021)
Fig. ciii. 3D Diagr (Author 2021)	ram of building for perspective 146
Fig. cvi.	Perspective 4 (Author 2021
Fig. cv. 3D Diagra (Author 2021)	am of building for perspective 148
Fig. cviii.	Perspective 4 (Author 2021
Fig. cvii. 3D Diag (Author 2021)	ram of building for perspective 150
Fig. cx.	Perspective 4 (Author 2021
•	ram of building for perspective 152
Fig. cix.3D Diagr (Author 2021) Fig. cxii.	

Fig. cxiv.	Pe	erspective ·	4 (Author 2	021) 156
Fig. cxiii.3D (Author 202	_	of building	for perspec	ctive 156
Fig. cxv.lma (Author 202	-	model and	d crit space	158
Fig. vii. Co-didentity diag	•	etween po	rt handling	and 159
Fig. cxvi.Lef (Author 202		nvestigatio	n elevation	163
Fig. cxvii.Al (Author 202		rial investiç	gation on si	te 163
Fig. cxviii.		Elevation	s (Author 2	021) 165
Fig. cxix. Matechnificatio		•	diagram for	166
Fig. cxx. ☐	echnical pa	arti diagrar	n (Author 2	021) 167
Fig. cxxi.lm Park: The No urbanNext. A park/ [Acces	orth Zurich Available: h	Parkscape https://urba	[Online]. nnext.net/ı	
Fig. cxxii.Le (Author 202		1 of Gree	n facade	170
Fig. cxxiii.R (Author 202	•	er of Green	facade	170
Fig. cxxiv.	Concept o	f duct deta	il (Author 2	021) 172
Fig. cxxv. Fro			etail in the	173

Fig. cxxvi. Fresh water canal section (Author 2021)	174
Fig. cxxvii. Iterations of Northern Facade deta (Author 2021)	ail 175
Fig. cxxviii. Iterations of Northern facade deta (Author 2021)	ail 176
Fig. cxxix. Iterations of Northern facade detail (Author 2021)	il 177
Fig. cxxx. Northern facade 3D detail (Author 2021)	178
Fig. cxxxi. Northern facade section (Author 2021)	179
Fig. cxxxii. Rainwater harvesting area diagram (Author 2021)	ns 182
Fig. cxxxiii. Rainwater harvesting 3D diagram shared office and market space to steel hollow section (Author 2021)	
Fig. cxxxiv. Plan of rainwater flow from fresh water canal, to courtyard to silo 1 (Author 202 184	21)
Fig. cxxxv. Water yield and demand calculation (Anon., Municipality 2003, Climatemps 2017) 185	
Fig. cxxxvi. Images of final crit (Author 20	021) 194





Faculty of Engineering, Built Environment and Information Technology

Fakulteit Ingenieurswese, Bou-omgewing en Inligtingtegnologie / Lefapha la Boetšenere, Tikologo ya Kago le Theknolotši ya Tshedimošo

Ethics clearance letter

9 June 2021

Reference number: EBIT/79/2021

Ms A van Aswegen Department: Architecture University of Pretoria Pretoria 0083

Dear Ms A van Aswegen

FACULTY COMMITTEE FOR RESEARCH ETHICS AND INTEGRITY

Your recent application to the EBIT Research Ethics Committee refers.

Conditional approval is granted.

This means that the research project entitled "Masters Professional Mini-Dissertation in Architecture, Landscape Architecture and Interior Architecture (Group / Blanket)" is approved under the strict conditions indicated below. If these conditions are not met, approval is withdrawn automatically.

Conditions for approval

This application is approved based on the summaries provided.

Applications from each student (including application forms and all necessary supporting documents such as questionnaire/interview questions, permission letters, informed consent form, etc) will need to be checked internally by the course coordinator/ supervisor. A checklist will need to be signed off after the checking.

All of the above will need to be archived in the department and at the end of the course a flash disc / CD clearly marked with the course code and the protocol number of this application will be required to be provided to EBIT REC administrator.

No data to be collected without first obtaining permission letters. The permission letter from the organisation(s) must be signed by an authorized person and the name of the organisation(s) cannot be disclosed without consent. Where students want to collect demographic the necessary motivation is in place.

This approval does not imply that the researcher, student or lecturer is relieved of any accountability in terms of the Code of Ethics for Scholarly Activities of the University of Pretoria, or the Policy and Procedures for Responsible Research of the University of Pretoria. These documents are available on the website of the EBIT Ethics Committee.

If action is taken beyond the approved application, approval is withdrawn automatically.

According to the regulations, any relevant problem arising from the study or research methodology as well as any amendments or changes, must be brought to the attention of the EBIT Research Ethics Office.

The Committee must be notified on completion of the project.

The Committee wishes you every success with the research project.

Kai-Yin

Prof K.-Y. Chan
Chair: Faculty Committee for Research Ethics and Integrity

FACULTY OF ENGINEERING, BUILT ENVIRONMENT AND INFORMATION TECHNOLOGY





Bibliography

- ADAMS, J. 2021. Interview 1 Transnet Representative. In: MUDALY, Y. P. (ed.) 1 ed. Durban: Yoshlan P Mudaly.
- AGRAWAL, V. 1993. Reading context in design. Bachelor of Architecture Graduate Thesis, Massachusetts Institute of Technology.
- AIVP. 2011. Durban: a joint future for the city and the port. Available: https://www.scribd.com/document/82865880/Durban-A-Joint-Future-for-the-City-and-the-Port [Accessed 20 March 2021].
- AIVP. 2015. Plan the city with the port: guide of good practices. Available: https://www.aivp.org/wp-content/uploads/2021/01/AIVP-guide-of-good-practices-english_adherent.pdf [Accessed 2 June 2021].
- ALLOPI, M. 2021. Interview 3 eThekweni Representative. In: MUDALY, Y. P. (ed.) 1 ed. Durban: Yoshlan P Mudaly.
- ANON. Farm Water Calculator: Additional information [Online]. Available: https://calculator.agriculture.vic.gov.au/fwcalc/information/determining-catchment-yield-for-planning-farm-dams [Accessed 12 November 2021].
- ARCHDAILY. 2015. *The Brewery Yard / Tzannes* [Online]. Archdaily. Available: https://www.archdaily.com/770027/the-brewery-yard-tzannes [Accessed 2 July 2021].
- ARCHDAILY. 2015. Paprocany Lake Shore Redevelopment / RS + Robert Skitek [Online]. Archdaily. Available: https://www.archdaily.com/775301/paprocany-lake-shore-redevelopment-rs-plus?ad_medium=gallery [Accessed 12 July 2021].
- ARCHELLO. 2021. Regeneration Of Tongyeong Dockyard [Online]. Available: https://archello.com/project/regeneration-of-tongyeong-dockyard [Accessed 28 April 2021].
- ARKARAPRASERTKUL, N. 2007. Shanghai contemporary: the politics of built form. Master of Science in Architecture Studies Graduate Thesis, Massachusetts Institute of Technology.
- BARRADAS, S. 2018. Durban port upgrade and expansion project, South Africa [Online]. Available: https://www.engineeringnews.co.za/print-version/durban-port-upgrade-and-expansion-project-south-africa-2018-04-06 [Accessed 18 March 2021].
- BOARDMAN, H. M. 2011. IBTSCoCT a regenerative prototype for the reintroduction of hydrology in the City of Cape Town. MArch(Prof) Mini Dissertation, University of Pretoria.
- BOSSELMANN, P. C. 2018. Adaptations of the Metropolitan Landscape in Delta Regions, New York, Routledge.
- CADMAPPER. 2020. Instant CAD files for any location on earth. [Online]. CADMAPPER. Available: https://cadmapper.com [Accessed 12 April 2021].
- CENTNER, R. 2009. Conflictive sustainability landscapes: the neoliberal quagmire of urban environmental planning in Buenos Aires. *Local Environment*, 14(2), p.1-21.
- CHEUNG, S. M. S. & YIP, T. L. 2011. Port City Factors and Port Production: Analysis of Chinese Ports. Transportation Journal, 50(2), p.162-175.

- CLIMATEMPS. 2017. Rainfall/ Precipitation in Durban, South Africa [Online]. Durban: Climatemps. Available: http://www.durban.climatemps.com/precipitation.php [Accessed 12 November 2021].
- COLLER, J. V., MAASDORP, G. & MAVUNDLA, K. 2007. Durban Maritime Industry. Available: http://www.durban.gov.za/Documents/Invest_Durban/Economic%20Development/2_EMA_MARITIME_SECTOR_STRATEGY_2007.pdf [Accessed 29 March 2021].
- COMPANY, D. P. D. 2021. *Master Plan Vision* [Online]. Durban Point Waterfront: Durban Point Development Company. Available: https://www.durbanpoint.co.za/master-plan/ [Accessed 15 May 2021].
- CONTI, A. 2012. Puerto Madero, Buenos Aires, Evolution of a Warehouse Area. ICOMOS, 54, p.134-139.
- CORNELLA, S. & STRETCH, D. 2014. Directional wave spectra on the east coast of South Africa. *Journal of the South African Institution of Civil Engineering*, 56**(3)**, p.60.
- CUTIERU, A. 2021. MVRDV Develops a Catalogue for Repurposing Rooftops [Online]. ArchDaily. Available: https://www.archdaily.com/963540/mvrdv-develops-a-catalogue-for-repurposing-rooftops?ad_medium=gallery [Accessed 18 June 2021].
- DAVIS, J. 2014. Port City: urban and architectural designing for resilience. Welsh School of Architecture.
- DEATON, L. 2018. NEOLIBERAL SUBJECTIVITIES: MATERIAL TRANSFORMATIONS IN URBAN LANDSCAPES THAT CHALLENGE TRADITION AND IDENTITY. *Traditional Dwellings and Settlements Review*, 30**(1)**, p.104-105.
- DEVENISH, P. G. 2012. Intersecting the Maputo Fishery Harbour: architecture as threshold between fixed and fluid. MArch(Prof) Mini Dissertation, University of Pretoria.
- DIEDRICH, C. A., DAHL & BABETTE, L. 2020. Building transformative capacities: integrating design research into port-city transformation. *PORTUSplus*, 9, p.1-21.
- DRAY, J., MCGILL, A., MULLER, G., MULLER, K. & SKINNER, D. 2006. eThekwini Municipality Economic Review 2006/2007.
- DÜNDAR, Ş. G., KARATAŞ, N., ERDIN, H. E. & LORENS, P. 2014. New Faces of Harbour Cities. *In:* WILSON-KINASZEWSKA, K. (ed.) 1 ed. Newcastle: Cambridge Scholars.
- DYER, J. A. 2014. IS DURBAN'S PORT EXPANSION REALLY NECESSARY? Master in Commerce (Maritime Studies), University of Kwa-Zulu Natal.
- ENCLOS. 2021. REVIEW CASE STUDIES [Online]. New York. Available: https://enclos.com/projects/ [Accessed 14 August 2021].
- FLYNN, T. R. 1991. Foucault and the Spaces of History. The Monist, 74(2), p.165-186.
- GREST, J. 2002. Review: Bill Freund and Vishnu Padayachee (eds) (2002) (D)urban Vortex: South African city in transition. Available: http://transformationjournal.org.za/wp-content/uploads/2017/03/trans053011.pdf [Accessed 20 March 2021].



- HARROUK, C. 2021. Foster + Partners Transforms Historic Industrial Building into Offices for Acciona in Madrid, Spain [Online]. Available: https://www.archdaily.com/957869/foster-plus-partners-transforms-historic-industrial-building-into-offices-for-acciona-in-madrid-spain [Accessed 18 March 2021].
- HEIN, C. 2012. Port Cityspaces: Town and Harbour Development in the Global Context. ICOMOS, 54, p.24-32.
- HINCHLIFFE, J. 2012. Liverpool Maritime Mercantile City World Heritage Site: Lessons for the conservation and management of port cities. *ICOMOS*, 54, p.95-100.
- HJORTSHØJ, R. 2021. KRØYERSPLADS [Online]. Available: https://coastarc.com/k-r-o-y-e-r-s-p-l-a-d-s [Accessed 2 May 2021].
- HOVEN, A. V. D. 2020. Architecture of the interface: engaging architecture in a long neglected public space: the street. MArch(Prof) Mini Dissertation, University of Pretoria.
- HOYLE, B. 2000. Global and Local Change on the Port-City Waterfront. Geographical Review, 90(3), p.395-417.
- IYER. 2012. Back of Port. Available: http://www.durban.gov.za/Resource_Centre/Current%20Projects%20and%20Programmes/Back%20of%20Port/Back%20of%20Port%20Part%201.pdf [Accessed 29 March 2021].
- IYER, N. 2021. Interview 4 Urban Planner. In: MUDALY, Y. P. (ed.) 1 ed. Durban: Yoshlan P Mudaly.
- JALLER, M., WANG, X. C. & HOLGUÍN-VERAS, J. 2015. Large urban freight traffic generators: Opportunities for city logistics initiatives. *Journal of Transport and Land Use,* 8(1), p.51-67.
- KHALIN, V. & KIELY, N. 2019. Degradation or regeneration? Prospects for developing the port-city interface in Odesa. *Urbani Izziv*, 30(1), p.129-143.
- KONVITZ, J. 1982. Spatial Perspectives on Port City Development, c. 1780-1980. Urbanism Past & Present, 7(2), p.23-33.
- KUNKEL, P. 2015. PORT Urbanism and R2 Companies Propose Plan to Revitalize Chicago's Goose Island [Online]. ArchDaily. Available: https://www.archdaily.com/769327/port-urbanism-and-r2-companies-propose-plan-to-revitalize-chicagos-goose-island?ad_source=search&ad_medium=search_result_all [Accessed 2 June 2021].
- LEE, R. 2012. The Social Life of Port Architecture: History, Politics, Commerce and Culture. ICOMOS, 54, p.33-52.
- LEFEBVRE, H. 1991. From La production de l'espace. Architecture | Theory | since 1968. London: The MIT Press.
- LUMBY, A. B. 1992. THE DEVELOPMENT OF THE PORT OF DURBAN DURING THE "LONG CAPITALIST BOOM". The Great Circle, 14(2), p.105-113.
- LYNCH, P. 2015. 5 Strategies to Improve the Urban Appeal of Port Cities [Online]. ArchDaily: ArchDaily. Available: https://www.archdaily.com/773418/5-strategies-to-improve-the-urban-appeal-of-port-cities/55f1c884e58ece3c06000144-5-strategies-to-improve-the-urban-appeal-of-port-cities-photo [Accessed 9 September 2021].
- LYNCH, P. 2017. Zaha Hadid Architects Wins Competition for Port of Tallinn Masterplan in Estonia [Online]. ArchDaily. Available: https://www.archdaily.com/878835/zaha-hadid-architects-wins-competition-for-port-of-tallinn-masterplan-in-estonia?ad_medium=gallery [Accessed 2 June 2021].

- MAHARAJ, A. 2013. Economic Development Position Paper On Port Expansion. Available: http://www.durban.gov.za/Resource_Centre/edge/Documents/Port%20Expansion%20Research%20Paper%20(Feb%202013).pdf [Accessed 28 March 2021].
- MAPBOX. 2021. Maps and location for developers [Online]. Mapbox. Available: https://www.mapbox.com [Accessed 4 April 2021].
- MEURS, P. 2012. Rotterdam: from Port City to Harbor Landscape. ICOMOS, 54, p.109-112.
- MKHIZE, F. 2010. Port of Durban's Economic Footprint. Available: http://www.durban.gov.za/Documents/Invest_Durban/Economic%20Development/3_Port_Summary_Doc.pdf [Accessed 28 March 2021].
- MKHIZE, Z. 2016. eThekwini Inner City Local Area Plan. 6 ed. Durban.
- MPUKU, V. 2018. STANDARD OPERATING PROCEDURES FOR CONTAINER TERMINALS IN THE PORTS OF DURBAN, NGQURA, PORT ELIZABETH, CAPE TOWN. Durban: Transnet SOC LTD.
- MUNICIPALITY, E. 2003. Special Zone 91 Point Waterfront [Online]. Durban: eThekweni Municipality. Available: http://www.durban.gov.za/City_Services/development_planning_management/Land_Use_Management/Town_Planning_Regulations/Special_Zones/Pages/Point_Waterfront.aspx [Accessed 11 September 2021].
- MUNICIPALITY, E. 2014. PORT AND LOGISTICS. Available: http://www.durban.gov.za/Resource_Centre/edge/Documents/EDGE11thEditionPortandLogistics.pdf [Accessed 28 March 2021].
- MUNICIPALITY, E. 2021. eThekwini Municipality GIS [Online]. Durban: eThekwini Municipality. Available: http://gis.durban.gov.za/gis_Website/internetsite/#top [Accessed 17 March 2021].
- NOUEL, A. J. 2007. Port of Vigo [Online]. Paris: Ateliers Jean Nouel. Available: http://www.jeannouvel.com/en/projects/port/ [Accessed 28 April 2021].
- OPENSTREETMAP. 2021. OpenStreetMap [Online]. Available: https://www.openstreetmap.org/#map=14/-29.8825/31.0270 [Accessed 29 March 2021].
- PALLADINI, A. C. 2012. The Old Port of Trieste: Characteristics and Specificities of the Hydrodynamic Power Station and the Warehouse District. *ICOMOS*, 54, p.88-94.
- PARDALI, A. 2008. KEYNESIAN AND NEOLIBERAL APPROACH IN THE PORT INDUSTRY. THE PORT'S INVOLVEMENT IN THE REGIONAL DEVELOPMENT: THE CASE OF PIRAEUS. *International Journal of Transport Economics*, 35(1), p.75-100.
- PARTHAB, K. 2021. Interview 2 Transnet Representative. In: MUDALY, Y. P. (ed.) 1 ed. Durban: Yoshlan P Mudaly.
- PATERSON, A. R. 2013. Le Morne world heritage site interpretation centre. MArch(Prof) Mini Dissertation, University of Pretoria.
- PINTOS, P. 2019. *Hasle Harbour Bath / White* [Online]. Archdaily. Available: https://www.archdaily.com/535966/hasle-harbour-bath-white?ad_source=search&ad_medium=search_result_projects [Accessed 2 July 2021].
- PINTOS, P. 2019. Student Residence REGA Exterior Landscape / Ontwerpbureau Pauwels [Online]. ArchDaily. Available: https://www.archdaily.com/926354/student-residence-rega-exterior-landscape-ontwerpbureau-pauwels?ad_medium=gallery [Accessed 9 August 2021].



- PUDDING, T. 2021. Human Terrain [Online]. Available: https://pudding.cool/2018/10/city_3d/ [Accessed 27 April 2021].
- RODRIGUE, J.-P., COOPER, J. & MERK, O. 2014. The Competitiveness of Ports in Emerging Markets. Available: https://www.itf-oecd.org/sites/default/files/docs/14durban.pdf [Accessed 18 March 2021].
- SCHUBERT, D. 2012. Hamburg Amphibische Stadt im (inter-)nationalen Kontext. ICOMOS, 54, p.59-60.
- SRIROJANAPINY, A. 2009. Open to the public!: a new network of communal recreation waterfront space in Bangkok. Master of Science in Architecture Studies Graduate Thesis, Massachusetts Institute of Technology.
- TNPA. 2019. NATIONAL PORTS PLAN 2019 Update. Available: https://www.transnet.net/Divisions/Documents/NPP%202019.pdf [Accessed 29 March 2021].
- TRANSNET 2008. Proposed Expansion of Container Handling Facilities in the Port of Durban. Durban: Common Ground.
- TRANSNET 2015. NATIONAL PORT PLANS. Transnet.
- TRANSNET 2019. NATIONAL PORTS PLAN 2019. Transnet.
- TRANSPORT, K.-N. D. O. 2021. *Port of Durban* [Online]. Durban: Department of Transport. Available: http://www.kzntransport.gov.za/public_trans/freight_databank/kzn/ports/Durban/index_xml.html [Accessed 21 March 2021].
- TULSIRAM, S., ARJUNAN, T., MAHARAJ, A. & THAVER, D. 2007. Economic Development Strategy. *In:* ARJUNAN, T. & KYD, M. (eds.). Durban: eThekwini Municipality.
- ULLRICH, L. G. 2020. Life in Death: Addressing Heterotopic Burial Spaces by Re-Introducing Burial Rituals into the Inner-City of Pretoria. MArch(Prof) Mini Dissertation, University of Pretoria.
- URBANNEXT. 2021. MFO Park: The North Zurich Parkscape [Online]. urbanNext. Available: https://urbannext.net/mfo-park/ [Accessed 3 September 2021].
- VENKATESH, V. 2014. INTRODUCTION NEOLIBERAL SPACES: GOING BEYOND THE GLOBAL CITY. Romance Notes, 54(1), p.3-8.
- YOUNG, J. 2020. KwaZulu-Natal's ports are shaping up to receive more ships [Online]. Available: https://www.globalafricanetwork.com/company-news/kwazulu-natals-ports-are-shaping-up-to-receive-more-ships/ [Accessed 18 March 2021].