

DECLARATION

In accordance with regulation 4[e] of the general regulations [G.57] for dissertations and theses, I declare that this dissertation, which I hereby submit for the degree of Masters of Architecture (Professional) at the University of Pretoria, is my own work and has not previously been submitted by me for a degree at this or any other tertiary institution. I further state that no part of my dissertation has already been, or is currently being, submitted for any such degree, diploma or other qualification.

Simoni Veldsman

Thank You

This book would not have been possible without the endless support that I have received this year. I hope that my journey reflected in this book inspires you as it has done for me.

To all my family and friends, I am so grateful for the support, motivation, and guidance you have given me this year. My Mom, Dad, and Arrie, for always pushing me, believing in me and jumping in when needed.

Dr. Combrink, for guiding me this year, teaching me of what architecture can become and taking me on this adventure in Mamelodi with the Hons Studio of 2019.

Prof Arthur Barker, for always going out of your way for every student. You are an inspiring teacher.

Abre Crafford for always making time to see me, teaching and reminding me of the small things that makes architecture so meaningful.

Karlien van Niekerk, I am truly blessed to have endured this journey with a beautiful soul like you. Your constant inspiration and love carried me through this year.

My fellow friends and students, thank you for taking this journey with me. The Im(Prof) team Twane, Chante and Dirk, being the spirit and soul of this journey. Karlien, Khulani, Reginald, Charnay, Rinus, Larissa, and all the many others that contributed (you know who you are) for all the assistance from motivation to model building- thank you!.

Karla, my twin sister, I do not know where to start. This has been above all our journey and walking these past few years beside you has been our adventure. Thank you for always being my support, my dreamer and constant motivator to become better.

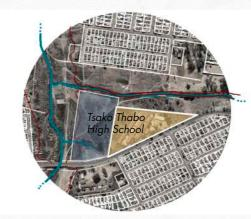


An Outward-Looking School for Social Entrepreneurship

The Knowledge Economy Submitted by: Simoni Veldsman Student Number: 14207266

Programme:

Further Education and Training for Social Entrepreneurs



Site Location:

Tsako Thabo Secondary School, Tsomo Street, Mamelodi East

GPS Coordinates:

-25.709488, 28.371560

The Client:

Tsako Thabo Secondary School, the Department of Higher Education in association with the Entrepreneurship Development in Higher Education (EDHE).

Study Field: Human Settlements and Urbanism

Study Leader: Dr Carin Combrinck

Course Coordinator: Prof Arthur Barker

Submitted in partial fulfilment of the requirements for the degree of Masters in Architecture (Professional) in the Faculty of Engineering. The Built Environment and Information Technology at the University of Pretoria, 2019.

Edited by Desre Stead



Abstract

Within this dissertation, the Knowledge Economy is explored as an educational pathway for youth in Mamelodi, investigating how the surrounding entrepreneurial activity and economy can impact the design of a school in the creation of an Entrepreneurial Education Ecosystem (EEE). It is therefore important to investigate and improve the outdated and seemingly unsuccessful spatial relationships that currently exist between educational buildings, the surrounding environment and the community it serves. It explores an alternative spatial response to education as being both didactic and economically enabling.

This dissertation investigates the potential of alternative education as a social catalyst that allows for increased diversity of educational service and socio-economic collaboration that informs the way we teach and learn. Current public service systems, such as education in South Africa, are under constant pressure to meet the demand for quality service. Research generated in Mamelodi will set out principles to follow and determine the development of architectural design proposals in remaking these typologies to adopt a new approach that recognises the power of society, local knowledge, culture as well as the high amount of entrepreneurial activity embedded in the surrounding context.

Key Words:

Knowledge-Economy, Entrepreneurship, Education, Entrepreneurial Education Ecosystems, Social entrepreneurship, Human Capital

Abstract

O1 Introduction

- 1.1 Introduction
- 1.2 Project Statement
- 1.3 Terminology
- 1.4 Site Selection1.4.1 History of Tsako Thabo Secondary School
- 1.5 Users
- 1.6 Research Question
- 1.7 Research Intentions
- 1.8 Delimitations:
- 1.9 Limitations:
- 1.10 Methodology

02

Educational Context

- 2.1 Educational Context
- 2.1.1 Unemployment
- 2.1.2 The South African Education System
- 2.1.3 The Focus Group
- 2.1.4 Financing the DHET
- 2.1.5 Education Paradox
- 2.1.6 The Knowledge Economy: Skills, Employment and Entrepreneurship
- 2.1.7 General Issues
- 2.1.8 Barriers to Education
- 2.1.9 Entrepreneurial Education:
- an outward-looking school
- 2.2 Contextualising Education
- 2.2.1 Educational Landscape of Mamelodi
- 2.2.2 The Urban Condition
- 2.2.3 The 'free-standing unit'
- 2.2.4 The Current Condition of Public Services
- 2.2.5 The Importance of Streets
- 2.2.6 Urban Issue
- 2.2.7 Urban Vision
- 2.3 Programme Intention
- 2.3.1. Context Influencing Programme
- 2.4 Study Area
- 2.5 Context
- 2.6 Programme and client
- 2.6.1 Stakeholders and Client
- 2.6.2 Programme Structure
- 2.6.3 Programatic Requirements

U

Argument

- 3.1 The Context of learning
- 3.2 The Continuum of learning environments
- 3.3 The Context of Learning in Tsako Thabo Secondary School
- 3.4 The Classroom
- 3.5 Schools in the Study Area
- 3.6 Tsako Thabo Secondary School 3.6.1 Spatial Conclusion
- 3.7 Architectural Issue
- 3.8 The Classroom Re-imagined

04

Design Development

- 4.1 Preface
- 4.2 Conceptual Intentions
- 4.3 Conceptual expression
- 4.4 Architectural intention
- 4.5 Design Response
- 4.5.1Context as a Design Driver
- 4.5.2 Entrepreneurial Spatial Principles
- 4.6 Design Development
- 4.6.1 Mediation of the existing condition:
- 4.6.2 Programme implementation as a Business Strategy
- 4.7 Design Exploration

<u>05</u>

- 5.1 Overview
- 5.1.1 Technical Intention
- 5.1.2 Contextual Condition
- 5.1.3 Technical Concept
- 5.2 Response strategies
- 5.3 Responding to Materiality
- 5.3.1 Material and Assembly
- 5.3.2 Structure
- 5.3.4 Structural Exploration and Implementation
- 5.4 Technical Precedents
- 5.5 Environmental Response strategies:
- 5.5.1 Climatic Condition
- 5.5.2 Daylighting
- 5.5.3 Natural Ventilation
- 5.5.4 The landscape as Material
- 5.5.5 Water Strategy
- 5.6 Iterative Process
- 5.7 SBAT Rating

O6 Conclusion

07

Reflection

- 7.1 Final presentation
- Floor plans
- Elevations
- Sections
- Technical details
 Perspectives
- Final model

List of Figures

References

Appendices

Introduction 1.5 Users 1.6 Research Question 1.7 Research Intentions

- 1.1 Introduction
- 1.2 Project Statement
- 1.3 Terminology
 1.4 Site Selection
- 1.5 Users

- 1.8 Delimitations:
- 1.9 Limitations:
- 1.10 Methodology

1.1 Introduction

education is regarded as a knowledge the "South African Skill Paradox" (Weeks (South African Yearbook 2017/2018:2). 2012:1). Unemployment is an evident consequence of the high dropout levels Tsako Thabo High School is situated next within the study area of Mamelodi east.

Mamelodi, a South African township to the the area, a high level of unemployment has schools in this township were constructed as part of state-provided infrastructure both to propagate beliefs in apartheid education (Maloka n.d.). Schools were divided into Literature studies reviewing factors exists that in turn affected their culture of four racial groups to implement segregation, impacting schools and learning teaching and learning (Week 2012:4). evidence of actions taken pre-1994 is environment suggests that the physical recognised in the Bantu Education Act 47 environment contributes to the ability of social and spatial patterns that affect the

Within the Knowledge Economy, higher Currently, the South African education In this study, the research aims to offer a system is governed by two national industry that produces a knowledge departments, namely the Department of contribute positively to a culture of learning foundation and employees by reinforcing Basic Education (DBE) and the Department or negatively undermine the ability of the capacity to learn and develop of Higher Education and Training (DHET). competent employees within the workforce Each of the nine provinces in South employment or entrepreneurial education. (Jimenez 2018:22,23). In South Africa, Africa has its own education departments there currently exists a failure to foster these that are responsible for implementing. The study will then identify the barriers skills and a culture of learning which in turn the policies of the national department, leaves learners vulnerable, manifesting in as well as dealing with local issues


of pupils in the South African Education to the Pienaar River that divides Mamelodi System, the inability to find employment and into east and west. Tsomo Street provides lack of work opportunities (CDE 2014:4). access to the school on the South-eastern end. The site is surrounded by zoned public open space, government-owned Northeast of Pretoria, is one such instance land, on the northern and western sides. where, despite the number of schools in The architectural typology found at Tsako Thabo Secondary School subscribes been recorded (StatSA 2018). Typically, to the idea of the 'Modern Classroom' suggested by Dudek (2000:10) and is reminiscent of a school typology under the apartheid regime as well as in the investigated in this study (see Chapter in social problems within the community. post-democratic era. Schools were used 3) and applied across the country, that Numerous South African schools reflect to implement divisions within society and affects the development of schools. multifaceted socio-educational problems

perspective on how architecture may either learners to acquire the skills necessary for

perceived and experienced by learners by using Tsako Thabo Secondary School as a case study to reflect issues apparent in the schools located

1.2 Project Statement

Spatial conditions inherent to school typologies in South Africa play a role in students' inability to complete their educational pathways (Jimenez 2018:24). The learning landscapes' physical environment contributes to the role of disjunction and spatial legacy occurring in higher education institutions as well as due to this spatial dysfunction that The schooling context is shaped by



1.3 Terminology:

a. Knowledge-Economy

The use of knowledge to create services and goods, in particular, referring to skilled workers and the idea that most employment opportunities require specialized skills.

b. Entrepreneurial Education

Entrepreneurial Education provides students with the skills, knowledge, and motivation to encourage entrepreneurial success in various settings.

c. Entrepreneurial Education Ecosystems

A structured framework to explore education environments that support entrepreneurial learning.

d. Human Capital

The knowledge, skills, and experience possessed by an individual, group or population.

e. Outward-looking

Considering the entrepreneurial activity in its context and the systematic nature of interaction beyond the boundary.

f. Social Entrepreneurship

Social entrepreneurship is an approach used by start-up entrepreneurs or companies, vary in size, aims, and beliefs, where they fund, develop, and implement solutions to issues varying from social to environmental.

(Definitions adapted from Oxford Dictionary to explain the term)

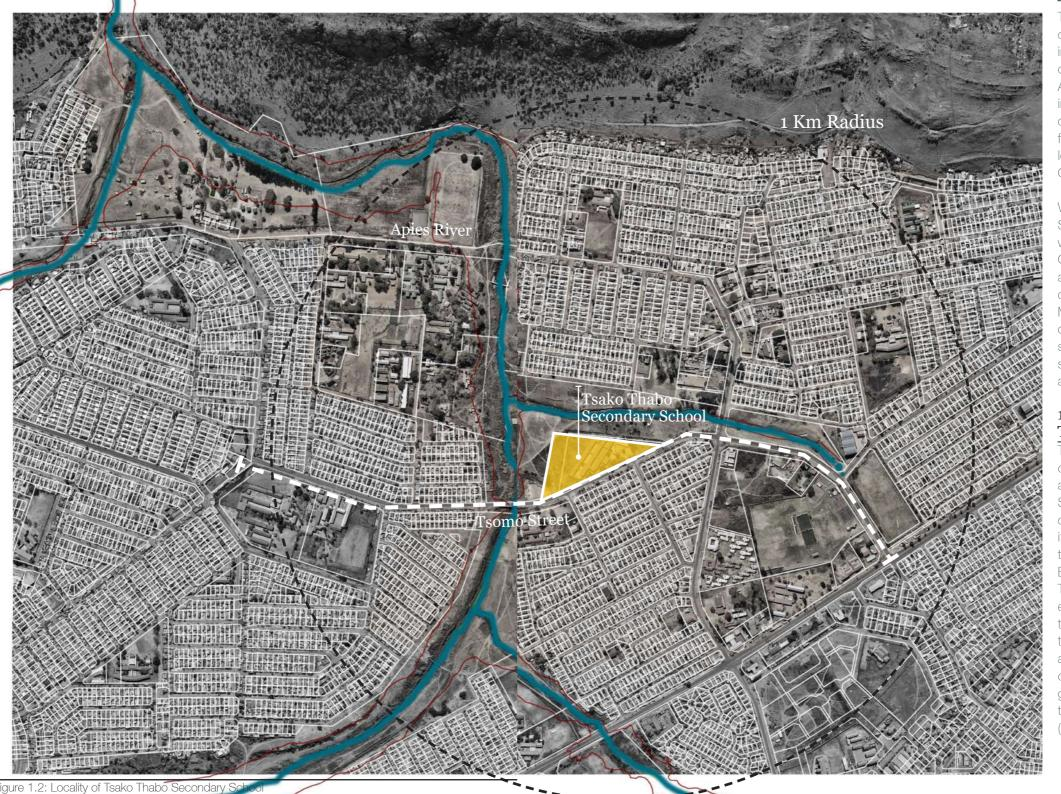


Figure 1.2: Locality of Isako Thabo Secondary S (Author 2019)

1.4 Site Selection

Tsako Thabo Secondary School has been chosen as the site for an architectural intervention. It forms part of the learning collaborative of the University of Pretoria's Architectural Department in Mamelodi, investigating "Education in township communities" and creating "strategies for ensuring the long-term success of learners in township settings" (Mamelodi Collaborative: 2017).

Within this collaborative, the Tsako Thabo Secondary school has a relationship with the University of Pretoria's Mamelodi Campus making this school accessible and valuable to investigate the importance of education within a community such as Mamelodi-east. Secondly, the Department of Architecture Honours group (4th-year students) of 2019 was involved with the school in collaborative mapping in and around Tsako Thabo High School.

1.4.1 History of Tsako Thabo Secondary School

Tsako Thabo Secondary School was originally known as Junior Secondary 3, and part of Mamelodi Junior Secondary School in Mamelodi West. It moved to its current location in 1979. It was known for its excellence in music and sports. Prior to 1994, Woodwork, Sewing and Home Economics were the main subjects taught. The Deputy Principal, also a former student explained that schools back then were built to train and not to educate and attributes the barracks-like feel of the school to apartheid. It was originally open (not fenced off), but over time, due to fear of crime, it gradually fortified itself further. However, this has not solved the security problem (Achi & Venter 2019).



Figure 1.3: School Learners of Tsako Thabo Secondary School. Photo by Morne du Bois (edited by Author 2019)

1.6 Research Question

How can the entrepreneurial Knowledge Economy contribute to space and placemaking within a high school in Mamelodieast?

1.7 Research Intentions

push the boundaries of a school design; To investigate the potential architecture has to become a device or instrument Case Study Research of knowledge, collaboration and skill transfer. Discovering ways of architectural placemaking in a rapidly changing world will be proposed.

1.8 Delimitations

This dissertation identifies opportunities in the educational system and will explore the role architecture has in the facilitation of both local and international examples of education and economic integration in are conducted to compare and discussed the scheme.

In the development of an architectural solution, the construction methods used at Tsako Thabo Secondary School will be assumed as standard building methods. The school was built in 1979. The school plastered and painted in cases. Roofs are no insulation. Roofs are constructed with I-beams or in other cases timber trusses.

Due to no formal documentation found existing context and networks. on the Pienaars river in this region, the assumed flood line for the Pienaars River Desktop Study is 40m at the mainstream running from Supporting the research question, North to South and 20m at the sub-stream theoretical premises of the site and running West to East (Department of Water surroundings are to be investigated to and Sanitation 2004).

1.9 Limitations

in this study and the design focus will be collected data.

on phase 3, in the re-imagining of Tsako Thabo Secondary to illustrate the best response to the research problem.

1.7 Methodology

To develop an appropriate architectural solution, the following methods will be The intention of this dissertation is to utilised in order to address the issues and intentions set out in this dissertation.

This research strategy is implemented to specifically focuses on Tsako Thabo Secondary School within its context. An in-depth investigation is initiated to explore the causes of underlying principles and give an understanding of the importance of theory development in the research design phase. Education facility design is not a new concept, therefore precedent analysis in this study. This will be achieved through site visits and desktop studies.

Context analysis

The proposed site will be explored and analysed through mapping, observation, visual interpretation and unstructured consists of 230mm brick walls, finished discussions to provide a well-informed with exposed brickwork, painted or architectural solution. Collaboration in research will be conducted with the mostly mono-pitched and in some cases Department of Architecture fourth year pitched, with plaster board ceilings with Mamelodi Studio of 2019 working in the same area. Desktop and fieldwork studies will be conducted to rigorously explore the education and economic realms of the

form a basis to provide a design solution. Both quantitative and qualitative forms of research are undertaken to allow for the assessment of existing data in relation to While the entire site will be included in selected theories, research objectives, the the development of a design solution, a context, and hypothesis. These methods phased approach is suggested further allow the researcher's interpretation of the

The Educational Context

2.3 Programme Intention
2.4 Study Area
2.5 Context
2.6 Programme and client

- 2.1 Educational Context
- 2.2 Contextualising Education

2.1 Background

2.1.1 Unemployment

South Africa faces a huge unemployment illustrates how the unemployment rate problem (Weeks 2012:2) which currently poses as the most pressing socioeconomic crisis (Altbeker & Bernstein 2017:i). Yet businesses and industry are confronted with significant skills shortages where people have an abundance of knowledge, experience, and skills finding themselves in a 'skills paradox', with no is governed by two national departments, opportunity to find employment with those namely the Department of Basic Education skills.

(Altbeker & Bernstein 2017:1). Figure 2.1

among youth is still high regardless of the education level (Stat SA, Q1 2019).

2.1.2 The South African **Education System**

Figure 2.2 illustrates the South African education system. The education system (DBE) and the Department of Higher Education and Training (DHET). The DBE The age group between 15–24 years is the is responsible for primary basic education most vulnerable in the South African labour and the DHET for tertiary education market as their unemployment rate was and training (GCIS, 2017/18:2). In the 55,2% in the first quarter of 2019 (Stat SA, 1996 Bill of Rights of the Constitution 2019), resulting in the inability to produce of the Republic of South Africa, point the required growth or employment within 29 declares basic education as an South Africa's economic strategy (Altbeker inalienable basic human right for all South & Bernstein 2017:i). Furthermore, nearly Africans from grade R to grade 9 (GCIS 40% of young people (aged between 2017/2018:2). The educational pathway 15 and 34 years) are not participating in for higher education from grade 9 onwards further education, employment, or training becomes limited, optional and restricted.

THE UNEMPLOYMENT RATE AMONG THE YOUTH IS HIGHER IRRESPECTIVE OF EDUCATION LEVEL Change: Percentage points Unemployment rate by education Q4:2018 to Q1:2019 level and age group, Q1:2019 15 - 24 years 25 - 34 years 35 - 64 years 34,2% Total 55.2% Less than 58,4% 41,0% matric Matric 55,0% 32,4% 31,0% Graduates Other 47,5% tertiary

Figure 2.1: The unemployment rate among youth in relation to the education level (Sats SA 2019)

2.1.3 The Focus Group

The learners of higher education institutions will be the focus group in this study due to the role knowledge plays in employment and learners being equipped for employment. From 'grade 9' learners are provided with various options to continue their studies from secondary school to higher education. These options are varied from continuing with schooling until matric, leaving school or going back into schooling at universities, technical and vocational education and training colleges, artisan training colleges, or community education and training colleges.

2.1.4 Financing the DHET

A further investigation reveals how tertiary education in South Africa is financially driven. According to the latest financial data from Statistics South Africa's higher education institutions report (Stat SA,2016), higher education institutions depend mostly on government grants to be able to function, secondly on tuition fees, finally on the third stream of income through donations and investments. This makes the dependence on Governmental input clear.



The Learner/ The Student/ The Entrepreneur

Figure 2.3: Study Focus Group (images adapted from Mamelodi Urban Vision Group Mapping (Gerber & Veldsman 2019))

Higher Education Financial statistics Source of Income

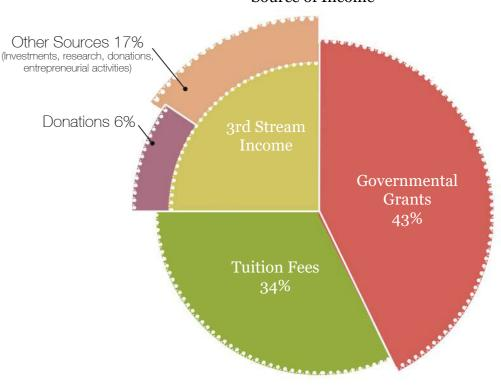
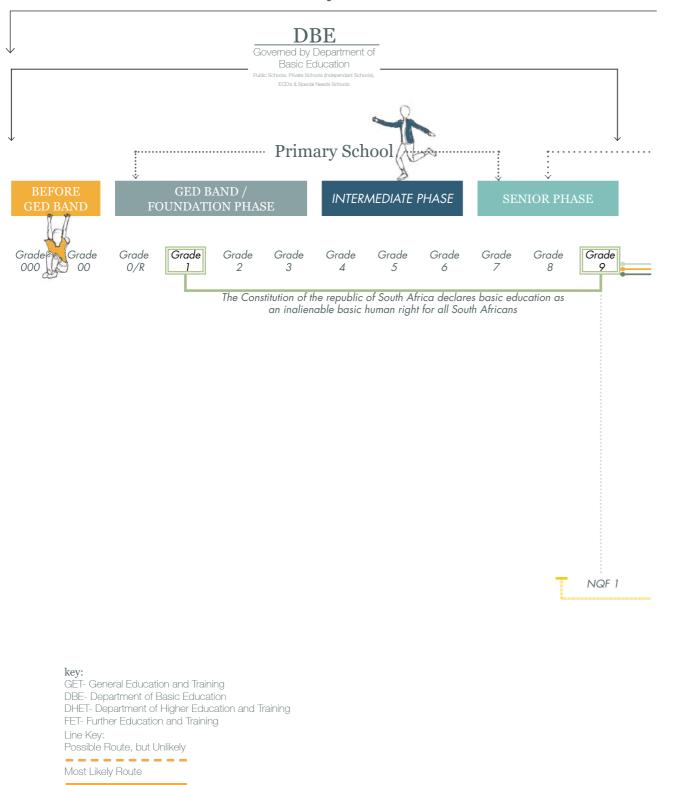


Figure 2.4: Source of Income of DHET (adapted from Sats SA 2016)

The South African Education System





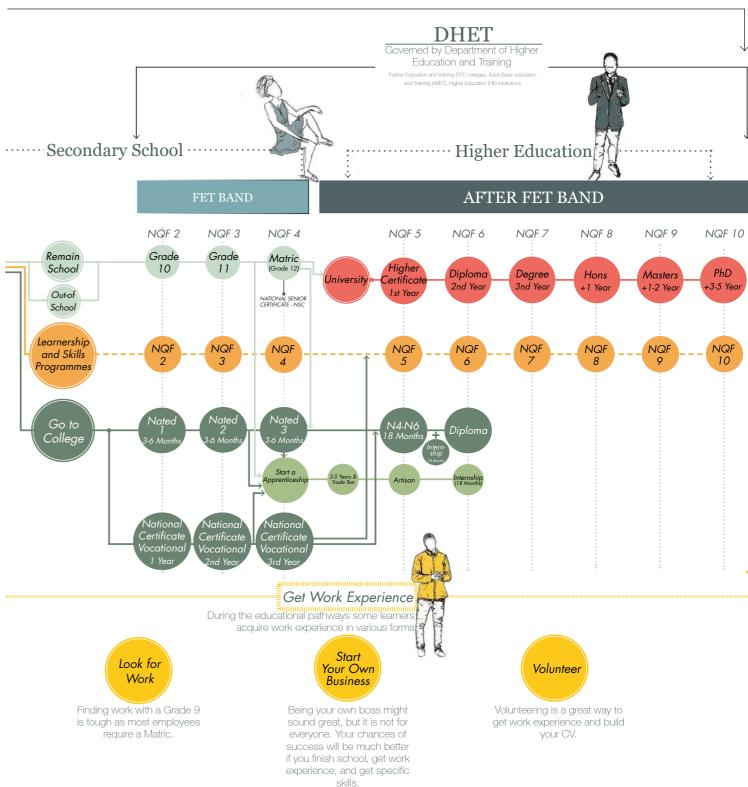


Figure 2.2: Visual illustration of the South African Education System. (Adapted from Altbeker et al 2017; GCIS 2017/18 2017; wikipedia.org 2017)

2.1.5 Education Paradox

branches, such as universities, further education and training, are the primary engine for the production of higher-level skills and talent for economic growth, technological innovation, societal leadership and the 'in-between' phase for work preparation (Jansen 2018:1). There is a perception that most who enter the system prefer a university degree to (Jansen 2018:4).

2.1.6 The Knowledge Economy: Skills, Employment and Entrepreneurship

Wit and Orvis (2010:6) suggest that learners require new skills for tertiary rapid changes that occur in a Knowledge been identified as one of the highest priorities within South African society (CDE 2017:1).

The Knowledge Economy relies and recognises intellectual assets (human capital) as a key factor in economic growth (Powell & Snellman 2004:199; Weeks 2012:2) and with inadequate skills makes it difficult for the economy to function effectively (Weeks 2012:2).

are potentially economically active in South Africa generate their own employment, entrepreneurial business or activity, usually in the form of 'informal sector' activity (CSIR

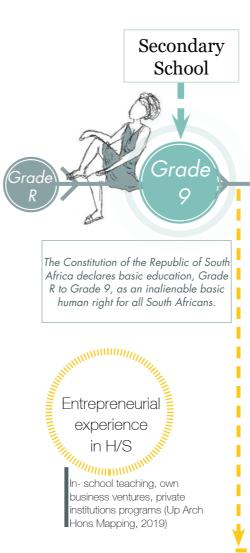
Obtaining a higher education qualification 2005:10). Being entrepreneurial has been is among the most reliable paths to a catalyst in the growth and development employment in South Africa (Altbeker & of strong economies (Greyling 2007:14). Bernstein 2017:22). Higher education This contributes in terms of job creation, employment and income that can be education, and training, as well as adult accredited to entrepreneurial businesses (Belle et al 2004:1).

The DHET established the 'Entrepreneurship Development in Higher Education' (EDHE) within the University branch of higher education, which is an intervention to make entrepreneurial education and training accessible for students, equipping them a technical and vocational qualification to successfully participate in the economy upon graduation, regardless of whether they are employed or not (EDHE 2019).

Despite the mentioned initiative in higher education, entrepreneurial learning is excluded from all other higher education branches and models previously illustrated education and careers to keep up with the in figure 2.2 such as training centers and colleges where facilities, learners, Economy. Employment generation has and economic growth can benefit from entrepreneurial learning within their own communities. It creates a limitation in the economic processes for higher education models to produce relevant skills for careers and what is required in the economy of South Africa.

2.1.7 General Issues

There exists an overall systemic disiointedness between education and economic processes that leaves educational systems unresponsive or The reality is that the majority of people who unsupportive of the relationship with the economic systems apparent in the South African Community. Unemployment is an evident consequence of this disjointedness between system and process.



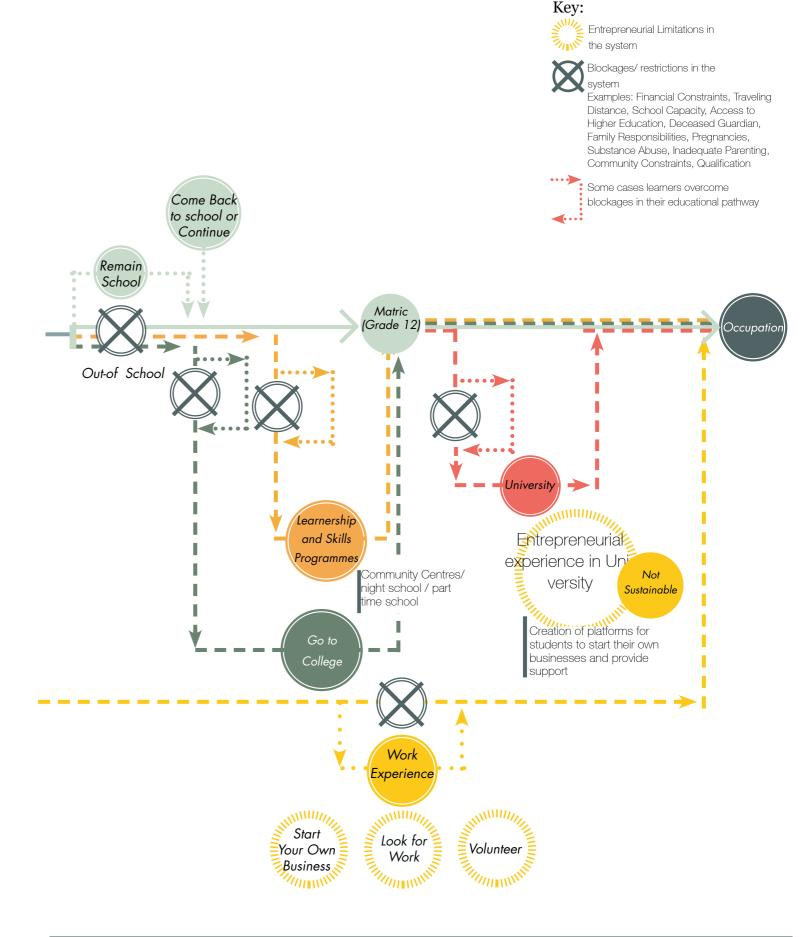


Figure 2.5: Blockages restricting Educational Pathways (Author 2019)

2.1.8 Barriers to Education

Barriers effecting and preventing education:

Apart from limitations in creating platforms to enhance the entrepreneurial activity, the education system in South Africa is challenged by many social issues. Emerging economies are regularly exposed to crime and conflict and aggravated by an at-risk social context and social origins (Ebersohn 2016:2). Many students withdraw from schooling (Muller and Toutain, 2015:7). Factors impacting this withdrawal from the educational pathways range from domestic factors such as substance abuse to systemic factors such as school capacities (CDE 2017:2; Ebersohn, 2016:2; Hammett & Staeheli 2013:323; Weeks 2012:3). Figure 2.5 illustrates the effect such barriers of education have on educational pathways.

Social barriers affecting educational blockages:

Ebersohn (2016:2) provides a risk lens in education research depicting that inadequate opportunity is associated with socially-generated risk factors that impact educational pathways. Figure 2.6 represents a 'deficit policy lense on rural education, opportunity, and inequality' demonstrating risk factors as barriers in educational pathways.

Given the above study, issues persist in educational systems that cause these barriers in education, the ability for students to complete their education or come back into learning and the limited entrepreneurial provision made by the DHET.

2.1.9 Entrepreneurial Education: an outward-looking school

The value of incorporating entrepreneurial education into higher education models can assist in developing skills and knowledge to equip people with skills to start-up, organisation and manage their own enterprises (Paltasingh 2012:233). Entrepreneurship Education (EE) is considered as one of the fastest-growing Risk factors as barriers to education

Opportunity Low

Social origin of risk:

In the school-community:

- exposure to conflict, insecurity, crime
- · lack of, distance to, and barriers to access limited services (health, welfare, transport)
- · lack of school-community participation
- high poverty neighbourhood / village

In the kinship system:

- low levels of parental education
- low household income generating based on parental occupation
- · high intergenerational poverty

Individual level (student, teacher, family of origin):

- higher risk for females
- orphanhood as risk
- higher risk of individual with a disability
- negative affect (emotions)
- · negative temperament
- low individual self-esteem

Inequality High

Figure 2.6: 'deficit policy lense: rural education, opportunity and inequality' (Ebersohn 2016;2)

fields of education globally; it is an indication for the economy of any society (Muller and Toutain 2015;6; Sirelkhatim & Gangi higher education system to develop the necessary knowledge, experience, and of unemployment to create employment the boundary. opportunities for people to manufacture, trade and provide services (CSIR 2015: 10). In this study, the focus is established Entrepreneurship Education also invites a to investigate how such a model can wide spectrum of actors from within and as well as broadening perspectives on finding creative and new ways of teaching and learning (European Commission 2010; Muller and Toutain 2015:6).

entrepreneurial learning by suggesting n.d:4). a systemic alteration in the educational system to create an educational platform that promotes entrepreneurial learning and attaches itself to a Higher Education branch, building on the term of being an "outwardlooking" school/ facility and the creation of an Entrepreneurial Education Ecosystem.

of the importance of entrepreneurship Muller and Toutain (2015:6) set out two key issues to design and implement entrepreneurial learning for an educational 2015). The possibility exists within the environment to being "outward". The first is to understand the entrepreneurial activity in its context and the second is to understand skills needed to address the challenges the systemic nature of interaction beyond

be applied to a school, Tsako Thabo outside schools to build entrepreneurship Secondary School, located in Mamelodieast spatially through architectural design and processes. Tsako Thabo Secondary school, located in Mamelodi east, similarly to other formal settlements around South Africa, it is characterised by high levels The intention is, therefore, to promote of unemployment and poverty (Maphall

> Wolff (2007:26), a well known South African Architect involved in school design, states that the education system is undergoing a fundamental transformation. One of these

suggestions is to transform secondary schools to Further Education and Training (FET) Schools and rethinking education the street edge in scale, proportions, and facilities being built, FET schools will then be more focused on skills and entrepreneurial training to equip learners to generate their buildings in the street. Hatches open to creates the opportunity for learners to own income during and when they leave school.

Two such examples occur in South Africa where attempts are made to incorporate entrepreneurial learning in Secondary Schools: Usasazo Secondary School and Jakes Gerwel Entrepreneurial School.

Usasazo

Secondary School

Jo Neoro Architects Khayelitsha, Western Cape 2004



01

This school is a conventional high school commissioned by the Department of Education of the Western Cape. The design seeks to challenge conventions associated with schools located in townships.

One of the primary issues identified in this project was to create a connection with the

the school. The one facade responds to exchange to reflect existing entrepreneurial businesses that occurs in informal the street from the classrooms along the edge to allow for trade to occur between the school and community.

02 Jakes Gerwel Entrepreneurial School Department of Education & Community Bonnievale, Western Cape 2017-2018

Jakes Gerwel Entrepreneurial School is located in Bonnievale in the Western Cape. The community is very poor and has a high demand for workers on surrounding farms. Children did not attend school due to the inadequate provision The question then arises as to how of school facilities and limited resources available in their township. Through community collaboration on donated land, equipment, and resources, Jakes Gerwel Entrepreneurial School was established to resolve issues in the community (Friedman 2017; YehBaby Digital Creatives 2018).

street due to the required compact form of The school is technically driven and acts as two schools in one. Firstly, a mainstream school with technical subjects, and secondly, a skill and training section that is vocationally focused. The school thus develop early entrepreneurial skills in their secondary education (Landbou. com:2019; Jakes Gerwel Entrepreneurial School .co.za. 2018).

> More importantly, the focus is directed on the architectural response to the schools. Literature studies on factors impacting schools suggests that the physical environment contributes to the ability of students to learn (Higgins et al, 2005:7), therefore suggesting that some of the problems associated with the current culture of learning, restrictive educational pathways and eventual employment or entrepreneurial success may be related to the spatial typology of education facilities.

> architecture affects students' capability to finish their education and secondly, how can architectural design facilitate entrepreneurial education to address unemployment and resolve inherent spatial conditions restricting learners to complete their educational pathways by incorporating an economic system into a school









Figure 2.7: Precedents of entrepreneurial Learning Incorporated into secondary schools

- (Wolff Architects 2004)
- 02. Traders Edge in Usasazo Secondary School (Wolff Architects 2004)
- 03. School under construction
- (Jgt.co.za 2018)
- 04. Image depicting first phase of school complete (Esbou.co.za 2018)

2.2 Contextualizing Education

2.2.1 Educational Landscape of Mamelodi

A second layer of literature studies are initiated to investigate how the current schooling model in terms of the built environment is affected and play out within this study in Mamelodi-east.

2.2.2 The Urban Condition

Mamelodi is located in the City of Tshwane, under the 1950s Group Areas Act, Mamelodi was classified as a township (Van der Waal 2000:1). Townships originated as residential developments segregated according to race and income with the intention of removing black people from white proclaimed areas illustrated in figure 2.8 (Dewar 2000:5; Smith 2003:23; Walker et al. 1991:11). Township planning and design pre-1994 were intended for the perpetuation of segregation on various levels (Smith 2003:23; Walker et al.1991:11) with education being one of the tools used to enforce segregation.

After the fall of Apartheid in 1994, the new government inherited economic, physical and social imbalances from the past in the provision of public services and housing (Maloka n.d). The first form of public infrastructure in Mamelodi was the Vlakfontein Industrial School (set up in 1947/8) and in 1953 the first black school, Mamelodi Model School, opened (Porter 2018).

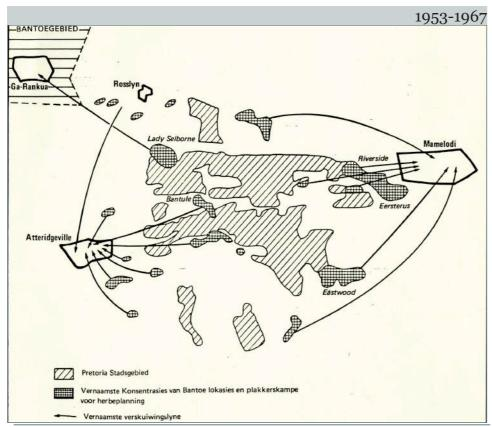


Figure 2.8: Forced Removals in Pretoria 153-1967 (Van der Waal Collection 2016)

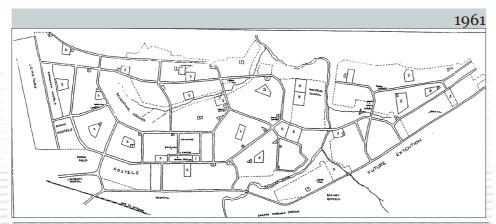


Figure 2.9: Distribution of educational facilities across the Mamelodi Landscape (Van der Waal Collection 2016)

Since then, social infrastructure is distributed across the Mamelodi landscape, figure 2.9 illustrates the distribution of educational facilities.

Teriman, Yigitcanlar & Severine (2011:173) argue that social infrastructure is crucial to create healthy communities and sustainable environments. Although the democratic government has made significant progress in meeting service delivery challenges in under-serviced areas since 1994, there are still many issues that persist in the spatial legacy left in South African educational landscapes (Hammett and Staeheli 2013:323).

As observed in mapping and engagement, public infrastructure in the built environment has not become integrated with the Mamelodi context. Infrastructure, such as for learning, worship, exchange, markets, and universities, are highly valued by society and serve as key structural elements or landmarks within communities due to its locality in urban environments and accessibility (CSIR 2005:10).

Dewar (2000:4) raises the issue that South Africa's settlement-making is dominated by the programmatic approach; shelter being the primary priority and being quantitatively



Figure 2.10: Forced Removals in Pretoria 153-1967 (Van der Waal Collection 2016)

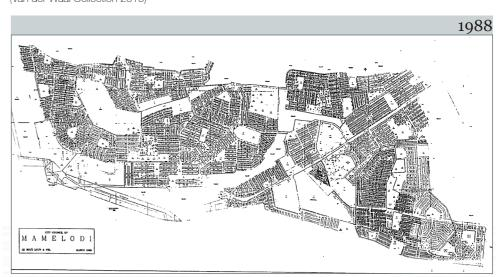


Figure 2.11: Distribution of educational facilities across the Mamelodi Landscape in 1988 (Van der Waal Collection 2016)

(for A amount of money= B amount of unit' (Dewar 2000:7) a mono-functional houses). Secondly, programmes provided are directed towards assisting individual households resulting in an X 'amount' of a legacy of dysfunction (Weeks 2012:2). residential units generating facilities such as firstly primary schools, secondary schools and commercial spaces (Dewar, 2000:4). standing buildings were set back from the In this approach, spatial requirements compete to create a balance between planning and design.

This issue has impacted the typological outcome of these public services provided, with problems associated inherent to the to the high demand. This typological previous legacy of apartheid and uncritically continued in the Mamelodi context.

2.2.3 The 'free-standing unit'

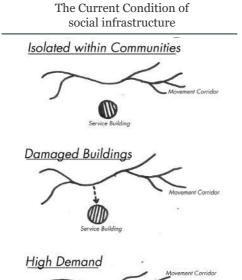
creation of the concept: the 'free-standing typological model.

2.2.3 The 'free-standing unit'

typological issue. Many schools located in disadvantaged communities had inherited Modernist ideas further shaped the urban form in planning and architecture; freestreet edge to float, separate and alone (Dewar 2000: 4; GCRO 2018:5).

Throughout the landscape institutional buildings stand isolated in communities, damaged or limited in resources due phenomenon is a pervasive occurrence in the South African education landscape in both primary and secondary schools and is an architectural typological issue that

The urban condition of public Infrastructure it s not only in Mamelodi, but Khayelitsha the condition of social infrastructure within a context has the inevitable outcome of sterility, and Soweto as well; all the schools in (Alexander et al 1977) spatial and social injustice and the these areas have the same 'free-standing'



is played out in scale, as illustrated in XX Figure 2.12: Image adapted from Pattern Language of

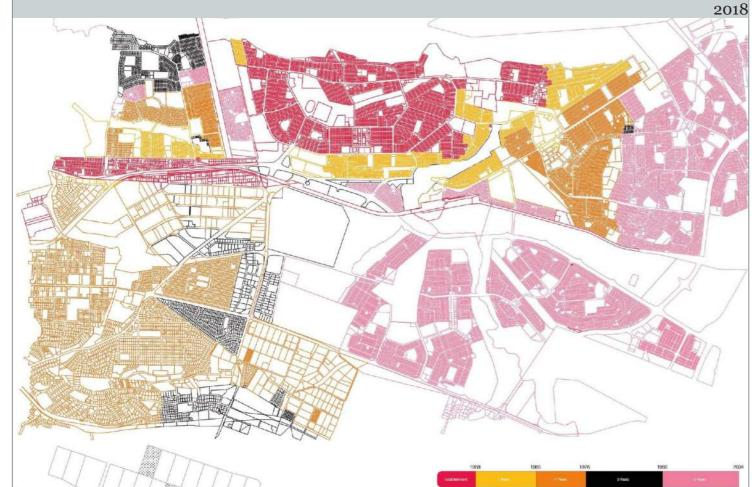


Figure 2.13: Visual representation of the Mamelodi expansion.

(Up Arch Hons History Mapping 2018)

2.2.4 The Current Condition of Public Services

To gain a deeper understanding of the Institutional challenges Mamelodi faces with regard to public services, an investigation was initiated by the 2019 Mamelodi Masters group investigating public social infrastructure through mapping.

The mapping is divided into two layers. The first is on a macro scale of the urban condition of Mamelodi and the second. specific questions were identified to determine relationships.

Layer 01

The intention of this mapping illustrated below in figure xx is to identify community energy, namely, 'Synergy nodes' that are formed where points of activity and social infrastructure overlap. This is an indication of places where there are high levels of pedestrian movement and community interaction on various scales.

Mapping explored the locality of: Education facilities; Community-oriented centers; education in relation to well-being centers; Main transport nodes in relation to density, community centers, well-being; Main transport nodes in relation to education, community centers, well-being; Informal trade that occurs along the main movement corridors in relation to density, community centers, well-being and Synergy nodes.

In summary, discoveries led to where there is concentrated social infrastructure (such as educational facilities or wellbeing centers) and where high levels of pedestrian activity occur. This result in entrepreneurial businesses and their direct relationship with public facilities along movement corridors. Consequently, due to the increased activity, passive surveillance results which have led to these spaces being safer and creating a sense of security where the community prefers to linger, gather and socialize. These form the synergy nodes of our investigation.



Soweto



Khayelitsha



Figure 2.14: "Free standing" Concept (Author 2019) Mamelodi



Figure 2.15: Mamelodi Urban Vision Group Mapping (Author 2019, adapted from Gerber & Veldsman 2019)







Figure 2.18: Mamelodi Urban Vision Group Mapping (Author 2019, adapted from Gerber & Veldsman 2019)



Figure 2.19: Mamelodi Urban Vision Group Mapping (Author 2019, adapted from Gerber & Veldsman 2019)

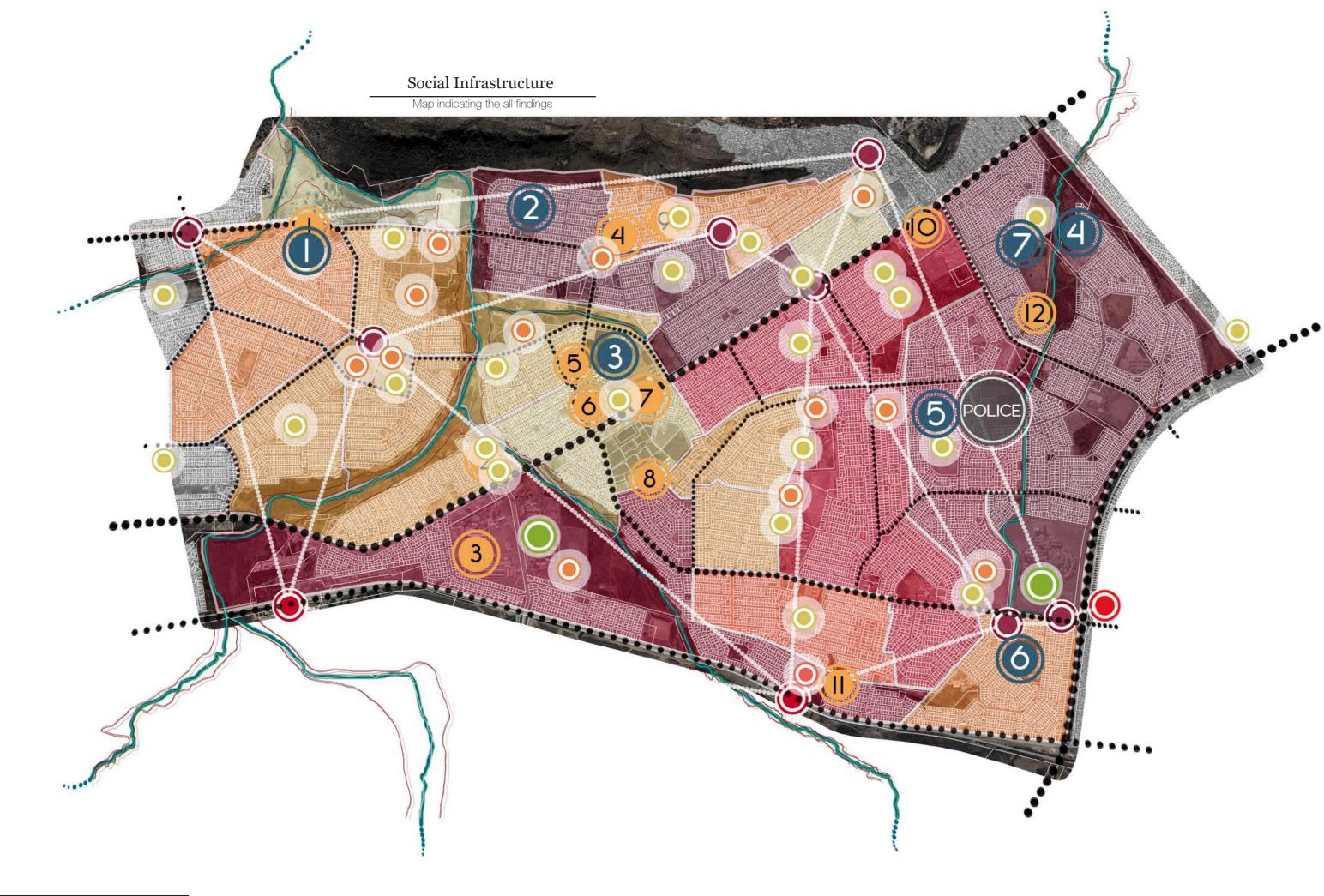


Figure 2.20: Mamelodi Urban Vision Group Mapping (Author 2019, adapted from Gerber & Veldsman 2019)

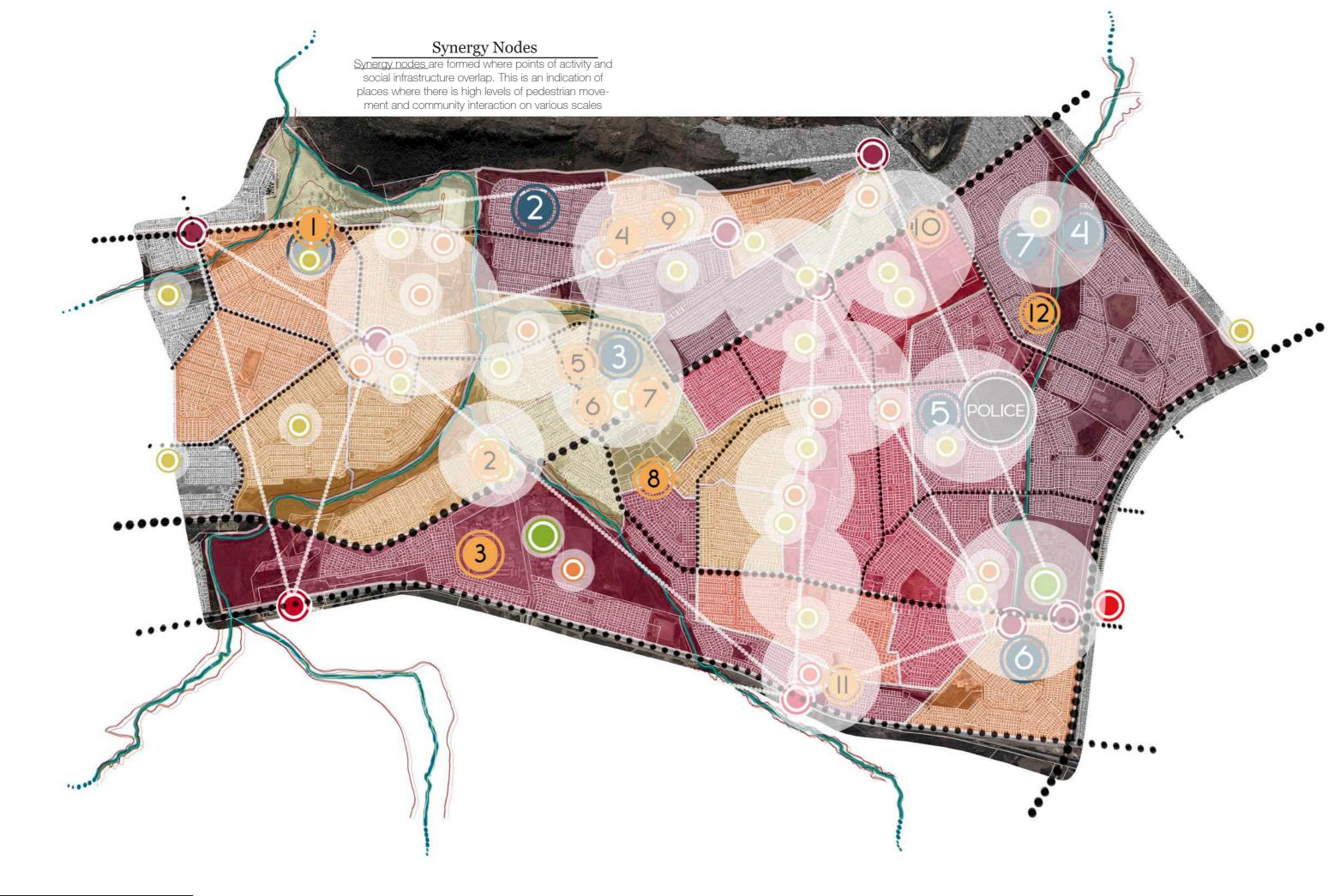


Figure 2.21: Mamelodi Urban Vision Group Mapping (Author 2019, adapted from Gerber & Veldsman 2019)

Layer 02

The second layer of mapping was A. The relationship between movement Findings: undertaken to determine specific relationships in the urban condition and the synergy nodes. This mapping aimed to investigate specific factors deemed important identified by the urban vision mapping group and formulate investigation questions.

Factors investigated such as entrepreneurial activity, the spatial importance of the edge, the value of variety in density and affordability, how education facilities play out spatially and patterns within the educational context are aspects identified within this mapping (Gerber & Veldsman, 2019).

Therefore, the following questions were

A. What is the relationship between movement corridors, transport, and education facilities?

- B. What is the relationship between residential typology and density? Why do people want to live in specific areas?
- B. What is the relationship that educational facilities entrances have with the street?
- C. What is the relationship between educational buildings and their environment?

A. Movement Synergy

corridors, transport and education facilities? Movement corridors are the main

form along main movement routes.

thoroughfare to trade as well as feed users to further understand occurrences within The findings in the mapping of layer 1 to public facilities. Informal trade becomes revealed that entrepreneurial businesses an indication of synergy nodes that occur have a direct relationship with public along main movement corridors and near facilities along movement corridors. social infrastructure and is deemed as



Figure 2.22: Mamelodi Urban Vision Group Mapping (Gerber & Veldsman 2019)

B. Density

B. What is the relationship that educational facilities entrances have with the street?

Observed in layer 01 there is a variety of density occurring throughout the landscape. Four study groups were taken from different density groups to determine why people live in specific areas and how it plays out typologically. Homes were classified into three groups: government homes (NE/51), homes that have undergone additions and alterations. A section was then taken through the landscape to see how it plays out spatially.

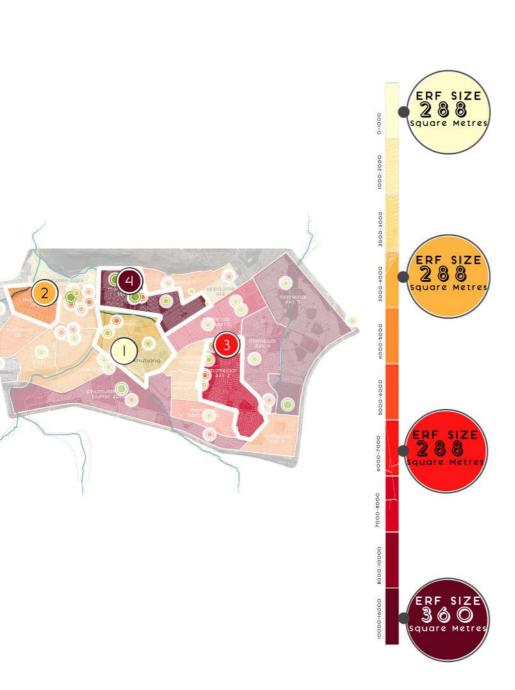
Interpretive Findings observed in the landscape:

-The lower density resulted in single structure buildings and the site is populated to its full capacity.

-The highest density consists of more than one housing structure on an erf. These erfs are also larger in square meters than the other studied areas. The structures are tightly arranged with passageways between the structures. This could be evidence of sub-letting, allowing for lower-cost housing and affordable housing options to occur.

-Most sidewalk surfaces are untreated and in poor condition, and as a result, users have to occupy the street and are unable to walk on the walkways.

-Wider sidewalks allow for informal traders to occupy the sidewalks spontaneously and users to pass. As observed more users use these wider sidewalks due to activity and self appropriation/ treatment of sidewalks by entrepreneurial activity.



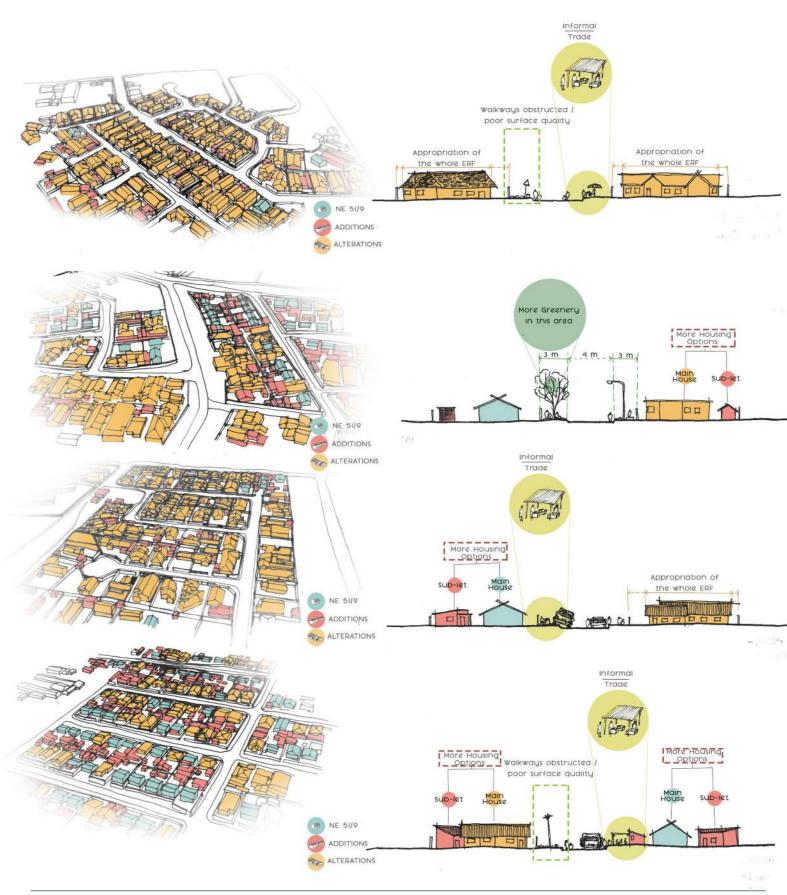


Figure 2.23: Mamelodi Urban Vision Group Mapping (Author 2019, adapted from Gerber & Veldsman 2019)

Relationships Between Service Buildings And The Urban Fabric

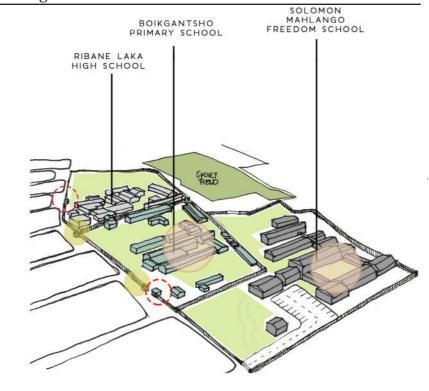
C. Schools in their context

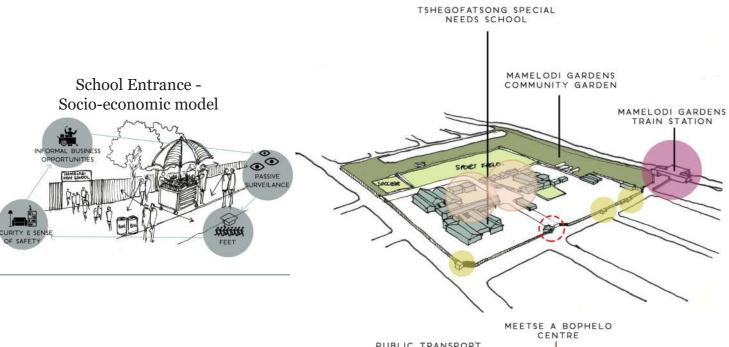
1. What is the relationship educational buildings have in their environment?

2. What is the relationship that educational facilities entrances have with the street?

Findings:

Informal trade becomes an important factor that runs in line with movement corridors and near social infrastructure. The relationship that exists between entrepreneurial business and these facilities, therefore, becomes important to entrance thresholds, as it provides passive surveillance as illustrated in the figure below. In all these examples the notion of 'safety' is highlighted through security at the entrances and boundaries.





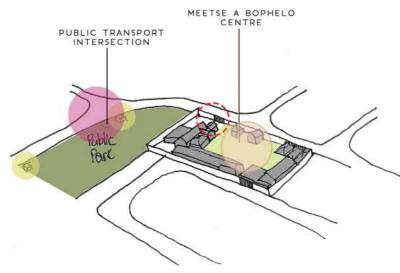


Figure 2.24: Mamelodi Urban Vision Group Mapping (Author 2019, adapted from Gerber & Veldsman 2019)

Investigating The Entrance Threshold To The Educational Facility



Figure 2.25: Mamelodi Urban Vision Group Mapping (Author 2019, adapted from Gerber & Veldsman 2019)

D. Investigating The Urban Footpath / Verge


What is the relationship of entrepreneurial activity in their context?




Figure 2.26: Urban Vision Mapping (Author 2019, adapted from Gerber & Veldsman 2019)

Key Elements Identified from Mapping Movement- The importance of streets Density Institutional disjunction Relationship between education and entrepreneurship The importance of the edge Safety Boundaries Value in Entrepreneurial Businesses

3 Informal Trade Conditions Were Identified



Structure additions to residential properties to form informal trading on the street



Nomadic street vendors near the street edge along broad pavements



Expandable/ recycled material structures on busy street comers against school fences

Figure 2.27: Urban Vision Mapping (Author 2019, adapted from Gerber & Veldsman 2019)



2.2.5 The Importance of Streets

Discoveries in Mamelodi, through the with inadequate regard for their users and Therefore, the concept of Edge City arose businesses have with the streets. for the project. Edge City symbolizes the programmatic implementation of the "Edge City" aims to build on two key project intervention.

Streets are public and have a multi- is foreclosed on the local economy. functional role of social, exchange, Secondly, it relies on the logic of control economic driver dynamic and contribute that characterizes Mamelodi in its design spatially to the creation of social spaces, and ongoing functionality that is interwoven community, and identity in Mamelodi.

public and private spaces that shape place project intervention will be explored. (GCRO 2018:41). Streets have the ability to become self-reinforced social spaces that contribute to a sense of community and act as platforms for social interaction (Human & Puren 2016:11).

particular formulated characters, social organisation, and forms (Barker 2009:115). surroundings. Figure 29 and 30 illustrates Yet, in Mamelodi, the streets are designed this effect.

mapping exercises of Layer 01 and 02 the function they serve. Investigation was and findings in the (GCRO 2018:41)led conducted to determine the relationship to the importance of the use of the street. education facilities and entrepreneurial

elements, firstly the functional differentiation of the township from the city which with the urban fabric (Human and Puren 2016:11). Further in this study how Social Cities are made up of a continuum of Entrepreneurship becomes a driver for this

2.2.6 Urban Issue

There is an anomaly between the fine-grain scale of informality and the institutional scale of educational facilities, causing a Streets are social spaces with their own breakdown on the urban edge, the urban experience and the disconnection from its

Figure 2.28: Edge City (Author 2019)

Fine grain of Informality

Entrepreneurial businesses in Mamelodi consist of a fine grain interwoven into the urban fabric. Multi-use, malleable, adaptable and informal structures are constructed spontaneously on the urban edge. Each stall adapts or applies a level of differentiation to stand out in the urban fabric.













Figure 2.29: Entrepreneurial Businesse in Mamelodi East (Author 2019)

Institutional Scale

Public buildings, such as schools, are fenced off, creating isolated institutions that do not contribute to the surrounding context. These high fences cause erosion of the urban edge condition resulting in unmaintained, unsafe, devalued barriers within these neighbourhoods.

















Figure 2.30: Images of the of Educational Facility boundaries in Mamelodi-east (Author 2019)

2.2.7 Urban Vision

As identified in the mapping and the relationship with the community. The through diversification and intensification. concept of Edge City, Mamelodi currently adoption of an extroverted approach consists of high entrepreneurial activity motivating permeability between facilities and the institutional disjunction inherent and creating a mixed approach between to institutional typologies causing the teachers, students, school and community erosion of the urban edge Thus, the aim extending facilities into the context. is to address this disparity and the effect it has on the street, in scale, program and integration. Thus, the following approach for the urban vision was taken.

'the edge', by re-evaluating edge- transport and liveability within cities (Harber street life, which requires the orientation conditions of Public Service buildings 2018:15). It is essentially a series of (such as education and health care), pedestrian pockets strung along a public to the users and transit-dependent users

Therefore, the implementation of Transit-Oriented Developments (TODs) in The success of a TOD node not only relies Mamelodi is proposed.

The intent is to re-imagine and transform TODs emphasise walkability, public needs to be paid to the creation of vibrant street interface and public land and their transit route, establishing functionality (Harber 2018:15).

Development of TODs supports density, mixed-use functionality, walkability and that occupies the streets in the context and its community, integrating boundaries connected communities (Jacobson & Forsyth 2008:52). The TODs will motivate pocket development around public facilities in Mamelodi, supporting transport and economical links.

> on transport investment but on a broader range of policy instruments. Attention of streets towards their users - particular

Precedent: Eveline Street, Windhoek

One such example where TODs were The aim of the Urban Vision is to incorporate implemented was in Namibia: Eveline Street in Windhoek, aiming to create a vibrant and well-used street that supports the informality and recognises business corridors illustrated in figure 2.31 (UrbanWorks & Sustainable Livelihoods Foundation 2017:23).

Strategy Implemented:

"Sustainable building alterations (vertical and horizontal), infrastructure adaptations, provision of shaded parking, surface treatment (paving). Public lighting and the establishment of satellite enterprise." (UrbanWorks & Sustainable Livelihoods Foundation 2017: 23).

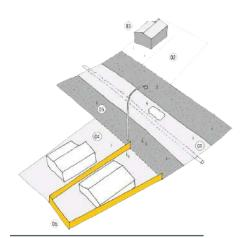
Urban Vision Strategy:

entrepreneurial businesses into public buildings such as education, health, a variety of employment opportunities adjacent to public transport interchanges to promote social transformation and to transfigure the street with both spatial and economic benefits.

Firstly, principles are set out for a urban strategy, further previous mapping in layer 01 and 02 set-out design principles. Lastely, the street edge is re-imagined by creating a urban vision.

a. First fix

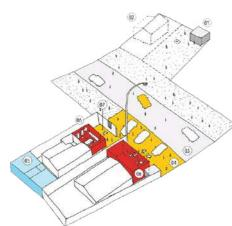
The accompanying diagram illustrates the original infrastructure that informed the properties along Eveline street.



Standard state housing is placed in the middle of the plot, streets are set back (±5,0m) and homes have privately constructed boundary walls (UrbanWorks & Sustainable Livelihoods Foundation 2017: 23).

b. Early Transformations

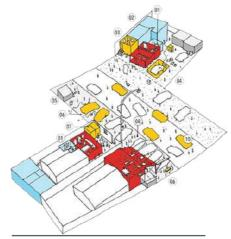
Early responses to the original infrastructure sought to optimise and appropriate wherever



Original state housing is adapted/ demolished to make way for new structures or make-shift structures. Sidewalks are appropriated through the use of surface treatments, encroachments, and objects. Backyards are optimised with new structures for residential accommodation and additions are added in front of the original structures. Observed in Eveline street, leisure businesses were the first to utilise these property extensions. Semi-permeable front vards are made between the new structure and sidewalk (UrbanWorks & Sustainable Livelihoods Foundation 2017: 23).

c. Transformed Streets

Over time, these small incremental changes result in a dramatic change to the street creating a diversity of uses.



Small residential accommodation is provided in immediate proximity to businesses. The absence of boundary walls assist in the formation of interdependent business relations. Incremental development allowed business owners to replace original houses to better suit the economic interests and have a direct relationship to the street and are small in scale (UrbanWorks & Sustainable Livelihoods Foundation 2017: 23).

With this occurrence opportunity arise smaller businesses such as car washing, car repairs and small food vendors stimulate and accommodate along the sidewalk. Further allowing the sidewalk is highly appropriated to allow for circulation, socialisation, business, and entertainment (UrbanWorks & Sustainable Livelihoods Foundation 2017: 23).

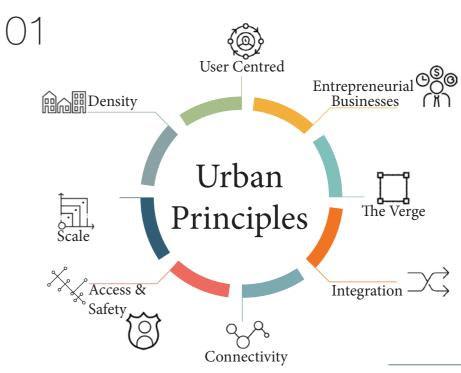


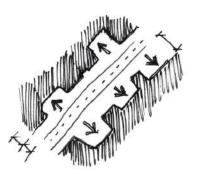
Figure 2.32: Urban Principles (Author 2019)

Figure 2.31: Transformation of Eveline Street (UrbanWorks & Sustainable Livelihoods Foundation 2017: 23).

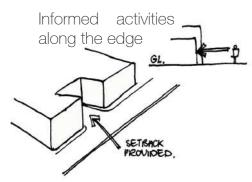
Establishing Design Principles

based on the site analysis and findings activity, breaking or permeating the street edge

Widen Pedestrian Corridors

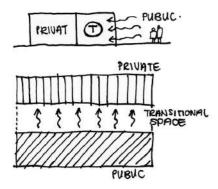


Wide pavements to allow for pedestrian movement and street vendor activity



Recess built edge to create spaces for activity and interaction


The setback from the street edge for entrances to public buildings create inviting and more comfortable thresholds



Within the transitional space the public life of buildings show their face to the street

Figure 2.33: Mamelodi Urban Vision Group (Author 2019, adapted from Gerber & Veldsman 2019) 62 | The Knowledge Economy

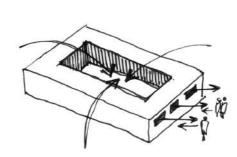
Successful Footpath / Verge



Public Space at Edge of Street

This is the center of pedestrian activity and the interface between the public and private realm. As this space is the 'in-between' space which links all things in the street. Its width is important to accommodate movement and community interaction

Accessible Public Face to the Street and The Community



infrastructure pushed against the public boundary to allow for community accessibility in terms of visibility. Yet internalised design approaches are adopted to create safe and secure spaces within the facilities.

Open Public Spaces



Green open spaces to allow for community gathering and interaction within the natural environment


Informal Trade



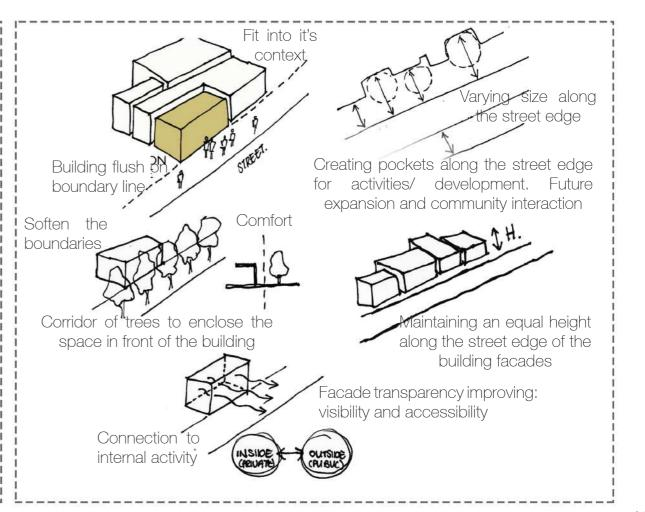
Wide pavements to allow for pedestrian movement and street vendor activity

for community interaction

Public Transport





Formalised public transport nodes which offer street furniture and social gathering spaces which will allow for informal businesses to succeed in these spaces




Create safe environments













The Current Situation Investigated the use of Large Open Spaces



unutilised spaces with little activity became dumping spaces for rubbish

pathways developed through large open spaces/fields to create shortcuts across urban blocks.

Findings: very little activity occurs in these open spaces where there is little or no shade provided by trees and there is no social infrastructure or services here, therefore less pedestrian activity within these spaces. These spaces go unused and becone dumping grounds.



2.3 Programme Intention

The intention of the programme is to boundaries and extending learning spaces introduce a new perspective to reuse and through creative use of open space and repurpose existing education facilities. The forging partnerships, fostering an economic aim is to investigate how the architectural environment within Mamelodi-east. In turn, design and processes can assist an employment projects can grow and impact existing secondary school to become the consequential role of microeconomics entrepreneurial and "outward" through in our cities. placemaking.

The programme mediates between education and entrepreneurial processes to **Programme** create an engaged higher education model The surrounding context is investigated that promotes social entrepreneurship. Figure 2.40 illustrates the conceptual outdated and seemingly unsuccessful intention of the programme. The programme spatial relationships that currently exist proposes to create educational pathways between educational buildings, the for youth in Mamelodi by providing a multi- environment and the community it serves. function platform of shared resources, skills and learning to support the surrounding entrepreneurial activity, school, and community.

architectural response to re-imagining the impacting this site.

2.3.1. Context Influencing

and used as an informant to improve the

2.4 Study Area

The study area aimed to be investigated sets out a 1km radius from Tsako Thabo The programme intends to inform the Secondary School of macro influences



Driver Education Ecosystems School Higher Local Economy The Knowledge Economy Education Morphology and Training Informal Human Capital Creative ways Economy Inside School of teaching & Learning Outside School Community - - - Entrepreneurial Learning Environment - - -Entrepreneurial Education Ecosystems(EEE) Creative Place Figure 2.40: Education and Place as Economy Entrepreneurship (Author 2019) 1 Km Radius Figure 2.41: Study Area

70 | The Knowledge Economy

• . (Author 2019)

2.5 Context

Natural Context

Tshako Thabo High School is located next to the Pienaar River that divides Mamelodi into east and west. The natural ridge is an important factor in the context, its setting suggests the expansion of Mamelodi from the West to the East. The ridge allows for pedestrian routes, access to other educational complexes, recreational provisions and as a natural context.

Mamelodi West Mamelodi East Figure 2.42: Natural Context

• ... (Author, 2019)

Education Facilities

This figure illustrates learning facilities located within this study area, there are 7 Primary schools, 6 Secondary Schools and 4 Higher Education Facilities. There exist a high concentration of education facilities in this area.



Figure 2.43: Education facilities in study area (Author, 2019)

Entrepreneurial Businesses

This figure illustrates entrepreneurial activity located and observed within the study area. They are classified into 6 groups (adapted from van der Hoven, Konstantinou, Mlabo Nolwazi. Hons 2019 Nested Systems Mapping of Mamelodi). McGraffin (2015:6) identifies these type of models as household survival strategies. These business owners consider the provision of suitable spaces less important than access to finance and customers" (McGraffin, 2015:7)

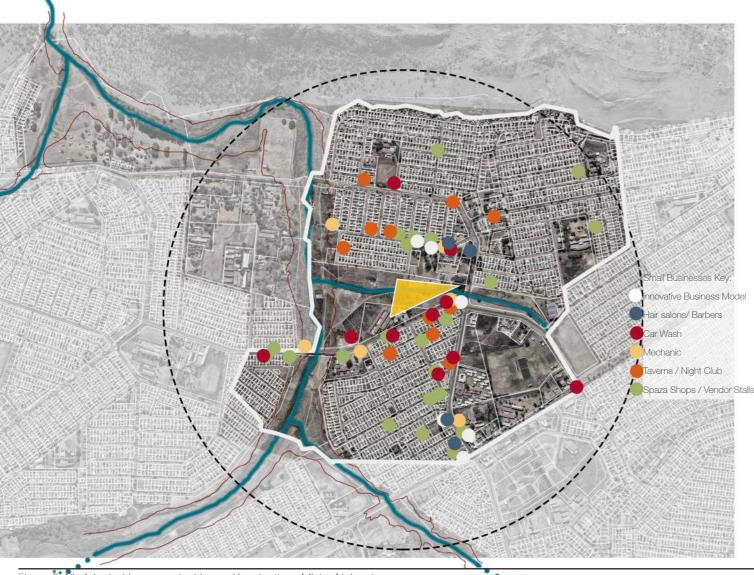
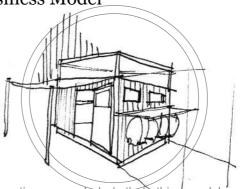
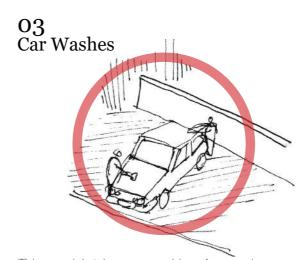


Figure 2.44: Adapted from van der Hoven, Konstantinou, Mlabo Nolwazi. Up Arch Hons 2019 Nested Systems Mapping (Author 2019)

O1 The Innovative Business Model



Observations concluded that this model was established as a result of the creation of a innovative product. These include: assistance in domestic chores, fast food or backyard rental.



This model takes ownership of an edge or extends from a household. In many cases it is observed how this model formalise the street edge and influence the edge, by cleaning up public space, co-exist programmes and forming recreational areas.

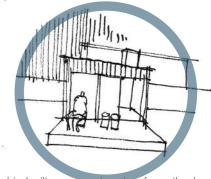
O5 Mechanic / Panel Beaters



Generation of income, apprenticeship and skill transfer. This model co-exist with other models, such as car wash to parts.

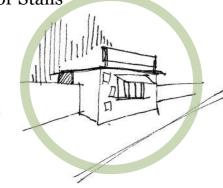
Hair Salons/ Barber/Hair Dresser

02



This model is built as an extension from the home/ yard, a source of secondary income and activates the street edge.

O4 Spaza Shops / kiosks / Vendor Stalls



Common business model that is extended from the home/ yard. Business model occurs where there is high pedestrian activity and provides passive surveillance to its context. This model is a additional source of income or full time employment.

06 Taverns/ Night Clubs



This model is an extension of households and caters for a more privatised network. This model has a relationship with the street edge and is located near high pedestrian activity.

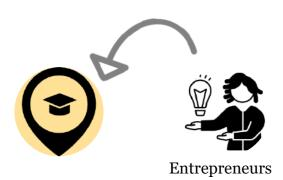
Figure 2.45: Adapted from van der Hoven, Konstantinou, Mlabo Nolwazi. Hons 2019 Nested Systems Mapping (Author 2019)

Entrepreneurial Activity in Tsako Thabo Secondary School

Investigation is initiated of the entrepreneurial activity in Tsako Thabo Secondary School is observed in 4 ways (Up Arch Hons Studio 2019):

A. Entrepreneurial Actors coming in

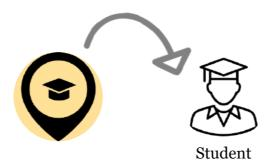
As there is no formal tuck shop on the school premises, women from the community are allowed to enter the school premises and sell their goods to the students during their break time.



B. In-School stimulation

The students are offered entrepreneurial classes in the school to encourage them to pursue their own businesses.

Entrepreneurs




C. School is hired out to about 16 churches on Sundays



D. Social Actors in Tsako Thabo Secondary School

Internally students sell good to their piers on the school grounds, such as sweets



Entrepreneurs skill is Entrepreneurs skill is passed on fom others passed on to others

Figure 2.46: Entrepreneurial Activity in Tsako Thabo Secondary. Adapted from van der Hoven, Konstantinou, Mlabo Nolwazi. Up Arch Hons 2019 Nested Systems Mapping (Author 2019)

Entrepreneurial Activity on the edge of Tsako Thabo Secondary School

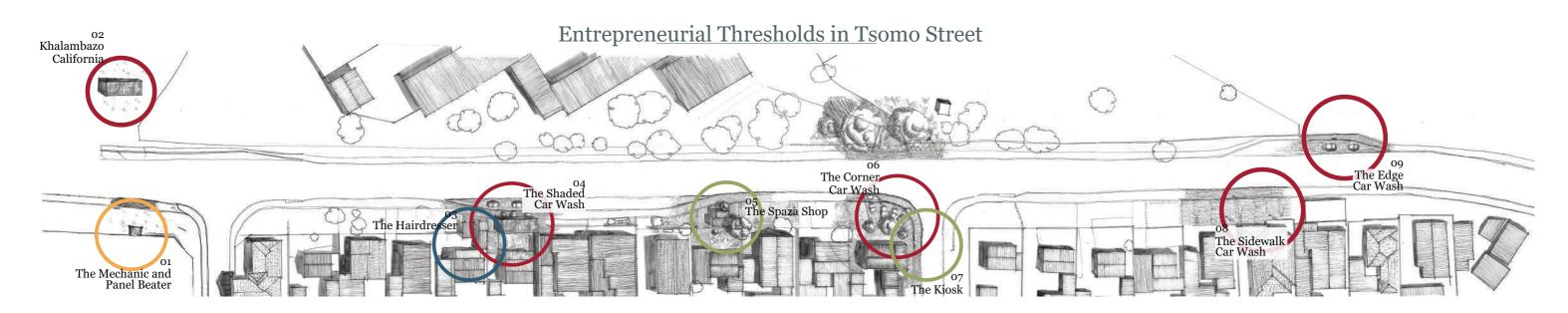


Figure 2.46: Entrepreneurial Activity in Tsomo Street (Author 2019)

The Context of Tsako Thabo Secondary School

Tsako Thabo Secondary School is located on Tsomo Street. The site slopes to the Nort-west with a clear view to the Magaliesberg Mountain Range to the north of the site.

The school is in close range to various other schools. The site has formal access only on Tsomo Street, with entrepreneurial activity in the street, other edges are fenced off.

The site consists of various desire lines of pedestrian traffic, with two car washes that are present on the site. A Main movement desire-line forms long the fenced off edges.



2.6 Programme and Client

2.6.1 Stakeholders and Client

The proposed stakeholders are Tsako Thabo secondary Schools in association with the Department of Higher Education and Training, the community secondary schools and higher education models in this region and the and Entrepreneurship Development in Higher Education. The focus is on providing skills and learning to the entrepreneurial businesses in the area.

In the creation of a social entrepreneurial school, the community and parents become the secondary stakeholder. The network of schools and higher education models strengthen and the Business School of the University of Pretoria Mamelodi Campus form part of the secondary stakeholder

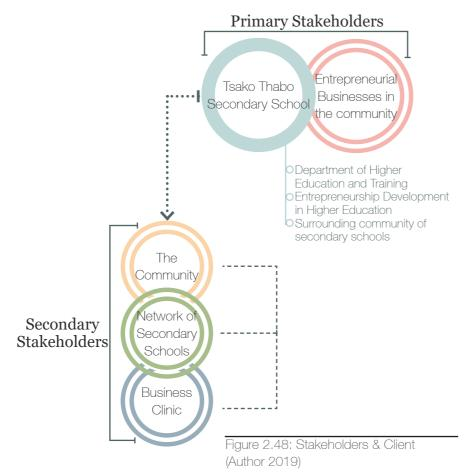


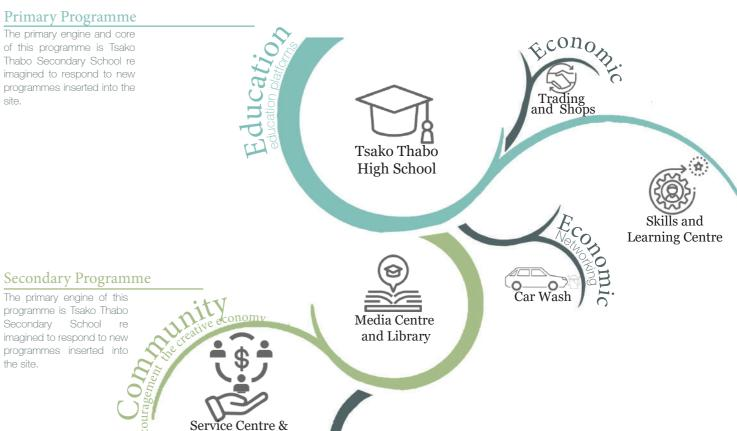
Figure 2.49: Education Ecosystem in the Context (Author 2019)

2.6.2 Programme Structure

Tsako Thabo Secondary School will be the starting point of this intervention establishing the connection between the community, education, and entrepreneurship.

Primary Programme

The primary engine and core of this programme is Tsako Thabo Secondary School re imagined to respond to new programmes inserted into the



Car Wash

Tertiary Programme

Community Banking

the site.

Tertiary programmes aim to address the edge by incorporating existing entrepreneurial businesses into the edge.

Figure 2.50: Programme Illustration (Author 2019)

2.6.3 Programatic Requirements

With Tsako Thabo Secondary School being primary focus of this study. The programatic requirements are explored based on the Department of education annexture A (2013:14-16).

Together with programatic requirements users are characterised to assist the design process in placement of programmes.

Secondary School - Core

(Department of Education, 2013:14-16 Annexure A)

(Department of Education, 2013.14 To Mintexare M)						
Function	Functional Quantity	Users	Requirements	Unit size m ²		
1. Classroom	25			48-60		
2. Technological Teaching	2-3			60-120		
3.Amblutions (ladies ans gents)				14-16 WC 4-5 Urinals 11 Basin		
4. Library	1			60-80 computer lab 100 (50 Students)		
5. Creative Teaching [E.g. Agricultural studies, Design room, Visual Arts]	-			100-120		



Figure 2.51: Programmatic Requirements (Author 2019)

Secondary School - Admin

(Department of Education, 2013:14-16 Annexure A)

Function	Functional Quantity	Users	Requirements	Unit size m ²
1. Principals Office	1			15-20
2. Storage	1			12-15
3. Offices	3			12-15
4. Printing Room	O-1			10-15
5. Sick Room and Supporting Services	2			10-15
6.Staff Room	1			48-60

Secondary School - Supporting Spaces

(Department of Education, 2013:14-16 Annexure A)

Function	Functional Quantity	Users	Requirements	Unit size m²
1.Food Garden	1			15-20
2. Tuck Shop	-		(A)	12-15
3.Kitchen	1			15-20
4. Food Storage	1			12-15
6.Parking	17-27			100-120
7. Hall	-			120-180
8. Sports Fields	-		্বি	Soccer/ rugby field 60 x 80-60x100 Netball 18x31
9. Training Room (shared learning)	-			

The Architectural Context

Argument

- 3.1 The Context of learning
- 3.2 The Continuum of learning environments
- 3.3 The Context of Learning in Tsako Thabo Secondary School

- 3.8 The Classroom Re-imagined

3.1 The Context of learning

Learning environments are an integral part of the student learning experience and contribute to the creation of a 'culture of learning' in schools (Jimenez 2018:24). The school environment is the next resource in line to be tapped in terms of providing constructive and supportive environments after home environments (Mampane and Bouwer 2011:114). The physical learning environment serves as a link between design and behavior as where you learn impacts your learning (Jimenez 2018:21,23; Weeks 2012:1). Teaching and learning in these educational contexts have been recognised as important when creating learning environments (Muller 2015:1).

The built pedagogy is influenced by the way in which a designed space shapes the learning that happens and imposes on how space should be used; depending on the design, the designed space invites students to appropriate the space according to their perceived needs (Jimenez 2018:24). Weeks (2012:4) explains that limited research has been conducted to determine what constitutes a culture of learning in schools in South Africa; the current accent in generated literature rather relates to the understanding of the difficulties encountered in schools, such as violence and poverty, rather than the blockages that are caused by the built environment of educational facilities.

The physical environment of learning landscapes contributes to the role of disjunction and spatial legacy occurring in higher education institutions as well as in social problems within the community (Jimenez 2018:21,23; Weeks 2012:1). This disjunction occurring within the built environment impacts on the ability of learners to complete their educational pathways. Therefore, the study aims to investigate how the culture of learning is impacted by the built form and how social problems in Tsako Thabo Secondary

educational pathways.

3.2 The Continuum of learning environments

a culture of learning play an integral part outcome. The following findings were in the student learning experience. An investigation is made into the continuum of architectural thinking in school design from the 20th century to the present. Examples are used to set out a visual summary illustrated in figure 3.1 to represent the educational shifts that occurred and have impacted on learning environments and culture of learning at the time.

first illustrates key moments from the 20th that have a substantial impact on learning century that shaped education and how spaces in the built environment which in Judging from the matrix, a shift occurred learning environments are structured. The turn affect and create unsuitable learning second conveys an educational shift made by architects such as Hertzberger, van learning relates to the physical learning Eyck and Scharoun that went against the space and includes limited learning spaces systematic model of educational spaces, and gives attention to the reimagined beyond the classroom, and spatial design educational environments which focus on implications affecting learning (e.g. noise, the social role and relationship architecture has with its participants (Dudek 2000:38), The third investigates international and The second range of factors involving space South African examples of how learning environments are constructed within their how space affects learning, such as the Many problems occurring in public context.

education facilities in South Africa by way decisions (Dyer 2018a; Dyer 2018b). of a matrix. Two comparison research groups were used: schools that complied Educational shift: 2013 (Department of Education 2013). South Africa have on the design of schools and Wolff (2017)). and to consider the shift that occurred from 2009 to 2013.

of education is created. Dyer (2018b) discusses that limited attention is given to where students learn in schools. These spatial limitations affect learning spaces, Learning environments and the creation of the physical space as well as the learning uncovered from this illustrative study which challenges the educational space and so fosters a new culture of learning.

Findings:

Trends impacting learning environments internationally:

The study is illustrated in three parts. The Schools abroad are affected by conditions spaces. The first set of factors impacting within schools, unsuitable learning spaces interruptions, and privacy) (Dyer 2018a).

relates to the interior of learning space and arrangement of classrooms, the curriculum requirements within a space, the required Further investigation is initiated into policy in a learning space and pedagogical

with the South African Schools Act: As observed in this study more recent Minimum uniform norms and standards for learning environments are created to public school infrastructure from 2009 and respond to contextual influences such as climate, culture, and material available in The intention was to discover the impact their specific setting (educational facilities that six schools from different provinces in designed by Kere (2015), Neoro (2004)

gathering spaces across the school that (third stream income or private funding, Wood (2018) argues that by revisiting promotes socio-spatial relationships to refer to figure 2.4).

School are in line with barriers preventing the creation of space, a broader vision occur with the built environment. Interaction is promoted by the creation of seating, gathering pockets within the walkways of learning spaces, water-points, landscaping and materials used.

> An example that stood out in this study was the local precedents illustrated, where both architectural firms, Kere Architects (2015) and Haworth Tompkins (2012), worked within an existing school and suggested alterations to address issues in the school to improve learning environments and learning experiences illustrated in figure 3.1 part 3.

> Trends impacting learning environments in South Africa:

> from 2009 to 2013 with the implementation of the South African Schools Act: Minimum uniform norms and standards for public school infrastructure (Department of Education 2013). It is evident that the South African Higher Education Department's goal is to improve the context of learning environments of education facilities, with a set of universal principles, set out for the design of school buildings (GCIS 2017/18).

> government schools are socially generated, with difficulties encountered varying from violence to poverty and lack of resources as discussed in chapter 2, figures 2.5 and 2.6 (Ebersohn 2016:2).

Thus, the ability for existing schools in townships to reach these goals set out by the Norms and Standards of 2013 to address issues in school may only be in a few years due to schools relying on government funding and resources. This leaves many schools with the same issues and unable to achieve the norms and The built environment of a school creates standards without an alternative strategy

Part 1

Illustrates key moments from the 20th century that shaped education and how learning environments are structured

The Formal Classroom 1908

ouilt form and not external spaces. Each room was allocated a specific unction (Dudek.2000: 6).



'The Idea of Learning Space'

Industrial Era Teaching

earning environments were esigned for mass education and needs due to the large pupil numbers of expanding in cities. lassrooms where to be, factory loor like as functional space. he first schools provided large hoolrooms in which hundreds children could assemble for truction (Dudek, 2000:15).



nple is Robotson's ideal of Early sroom layout with dividing curtain.

|Open Air Classroom 1911

Open air schools are the result of a aradigm shift against the industrial era (Crocker, 2017:39). Open air schools responded to the poor conditions that occurred in learning paces during the industrial era. he educational focus was to the iritual well-being and hygiene of underprivileged children in new dustrialized cities, placing learning nvironments in their naturalistic tting (Dudek, 2000:8)



example of such a school is the niteley Woods open air schools



uilt by Eugène Beaudouin & Marcel











The Modern Classroom

Contemporary school design

where rooms and spaces are

ntended to meet precise functional

needs (Dudek, 2000: 10). The

form is prefabricated, difficult to

refurbish and does not consider

Proposed Site:

Tsako Thabo

1978

Secondary School

MARK SEP BE

ko Thabo High School

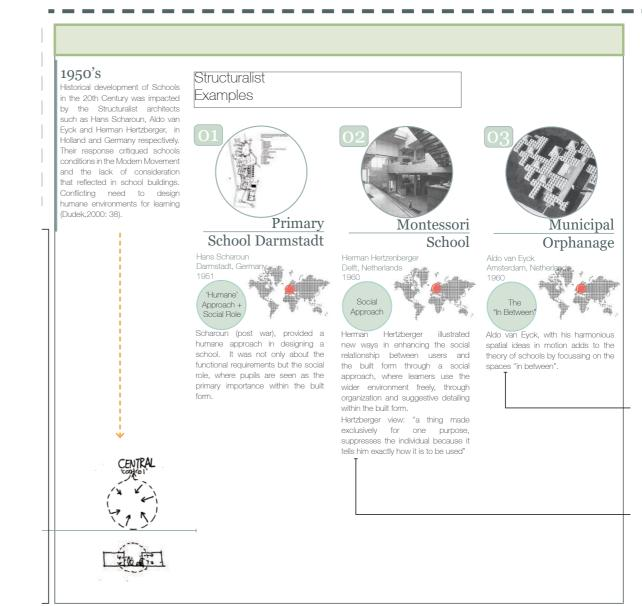
1940's-1950's

environmental standards.

iotograph bu Dudek

Part 2

This part conveys the educational shift that gives attention to educational environments which focus on the social role and relationship architecture has with its participants.

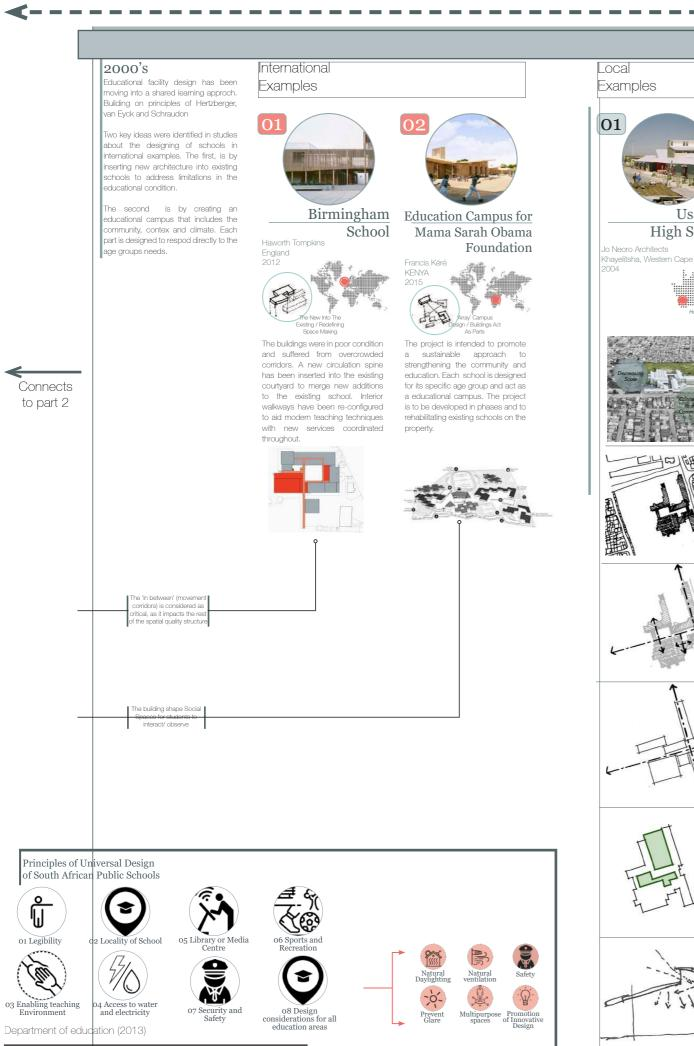


Connects

to part 3

89

Figure 3.1: Continuum of architectural thinking of educational spaces (Author, 2019)





Usasazo

High School

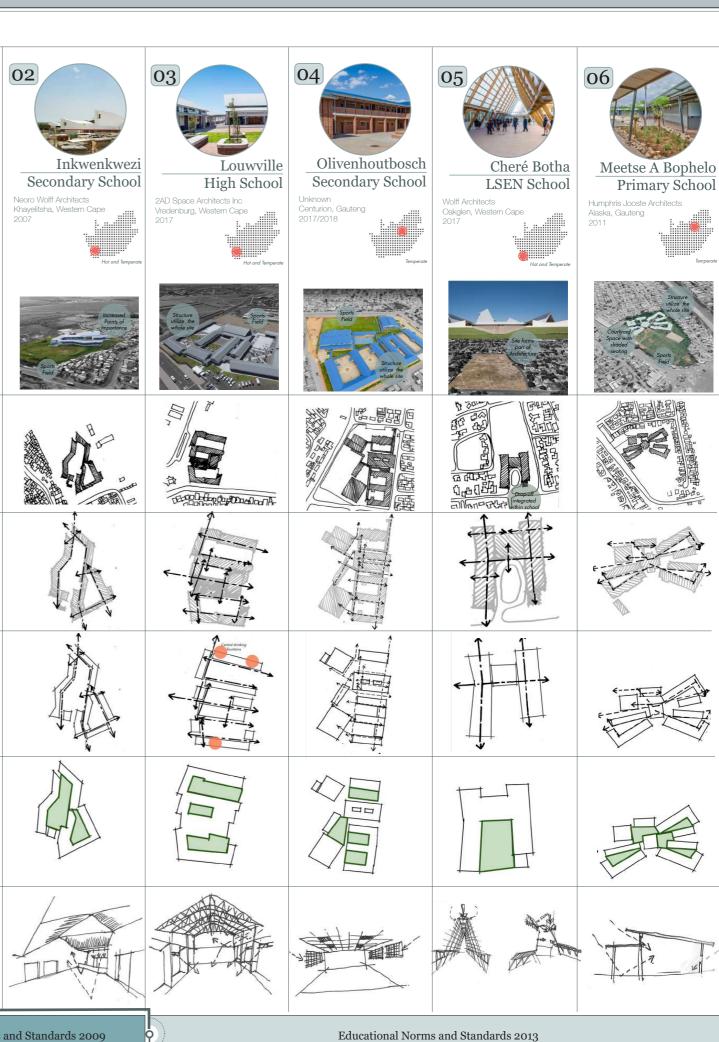




Figure 3.2: One of the classrooms at Tsako Thabo Secondary School (Up Arch Hons Mamelodi Group 2019)

3.3 The Context of learning in Tsako Thabo Secondary School

Typological Study:

The built environment contributes to The 'modern classroom' was first

of Architecture Honours Mamelodi Studio 2019. Research will be analysed and interpreted within this dissertation.

3.4 The Classroom

Tsako Thabo Secondary School is inserted in figure 3.1 to determine where it is placed in the continuum of educational spaces and what impacted the current culture of learning at the school. As the literature thirdly the idea of a monitorial system suggests, Tsako Thabo Secondary applied across the country and imposed School's typology and other schools in on the development of schools (Dudek the study area are influenced by the idea 2000:10; Wood 2018b). At that time, in of the 'modern classroom' as suggested this new idea of school design, the role by Dudek (2000:10). Thereafter the of the architect was sidelined, to minimise intention is to unpack how this typology is played out in scale in the study area of specifications and drawings applied to Mamelodi East and how it then contributes a wide variety of schools (Dyer 2018). to socially generated issues in the school.

socially generated issues impacting the introduced by Joseph Lancaster, a learning environment. This study is a Systems Architect, who discussed the idea descriptive Case Study reporting on how in 1811 in his book: Hints and Direction issues manifest themselves within Tsako for Building, Fitting Up and Arranging Thabo Secondary School and how they Rooms. This publication was a turning play out spatially. The purpose of the point influencing the building of schools analysis is to provide an impact analysis today and was the inspiration for the idea of the context of a culture of learning of a 'modern school building' for that time and to identify barriers as perceived by (Wood 2018b). The book illustrates the learners through an architectural lens. system overall, not only in constructing this type but offers a 'set of rules' in The scope of the research includes arrangement and necessary organisation Tsako Thabo Secondary School's pupils of this system. Ultimately, it suggests a and teachers, community interviews and systematic thinking which can be applied comparative analysis in the demarcated to the way schools are designed. The aim study area in Mamelodi East. It is important of the system was mass education and to note that research collaboration occurred incorporation of a holistic system towards with the findings of this case study with control, in other words, the incorporation the University of Pretoria's Department of architecture, pedagogy, control, decisions of age and gender, theories of learning and hygiene (Wood 2018b).

> In 1815, de Lasteyrie (in Wood 2018b) explained that this school system needs different parts to exist. There are three 'components' to this system: firstly there is the design of the instruction room itself, secondly organising these spaces into an 'articulation' of different spaces, and design adaptations through standardised

Seconday and Tertiary Schools:



3. Mamelodi Technical High School



Secondary Schools: 2. Modiri Technical School



4. Vlakfontein Secondary School



5. Tsako Thabo Secondary School



Higher Education: 7. Mamelodi Community Learning Centre



6. Mi Msezane Middle School



8. Reneilwe Community Learning Centre



Figure 3.3: Adapted from Achi & Venter. Hons Mamelodi Group 2019 (Author 2019)

3.5 Schools in the Study Area

Mamelodi context. Figure 3.3 illustrates the comparison of Tsako Thabo Secondary School to other secondary schools in the (refer to figure 3.4). study area. Here, it is evident that the schools in this area are similar in planning, The classrooms are arranged with the North-west (refer to figure 3.5). design, and issues affecting school design. Figure 3.3 illustrates how it is played out in scale. These issues are further investigated, Secondary School.

3.6 Tsako Thabo Secondary School

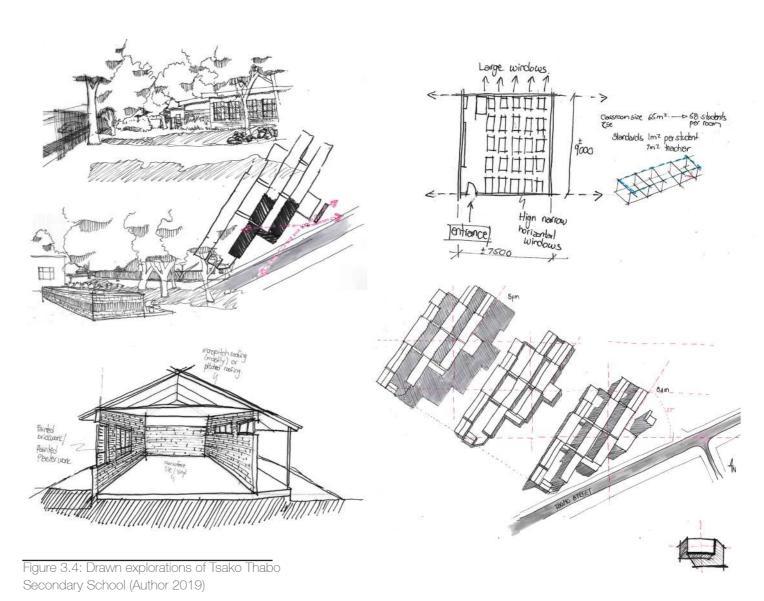
Tsako Thabo Secondary School is towards the entrance of the classroom. conclusions are drawn which are illustrated arranged slightly to the angle of North-east The other side has large steel frame in figure 3.9. to South-west, aligned with the contours. There is a strict spatial organisation with an is repeated throughout the whole school.

This same system has played out in the articulated access route, with classrooms opening onto corridors. Internal courtyards are formed between the linear buildings

instructor in front of the pupils arranged in illustrated and unpacked in Tsako Thabo classroom accommodates instruction with unidirectional transfer of knowledge windows. This model of classroom design

The arrangement and orientation of the classrooms in relation to the walkways are inconsistent and leave classrooms cold and under-lit. Some classroom entrances are at the South-east end and some in the

rows. Hertzberger (2008:24) argues that Figure 3.6 illustrates the perceived safe this model of teaching in the rectangular zones identified by the students (Achi & Venter 2019:31); figure 3.7 identifies the perceived unsafe zones; and, figure 3.8 that forms the basis of teaching. Each demonstrates the recreational areas in classroom has high steel frame clerestory the school. These figures are analysed, windows on the side of the walkway and together with figure 3.3, and spatial



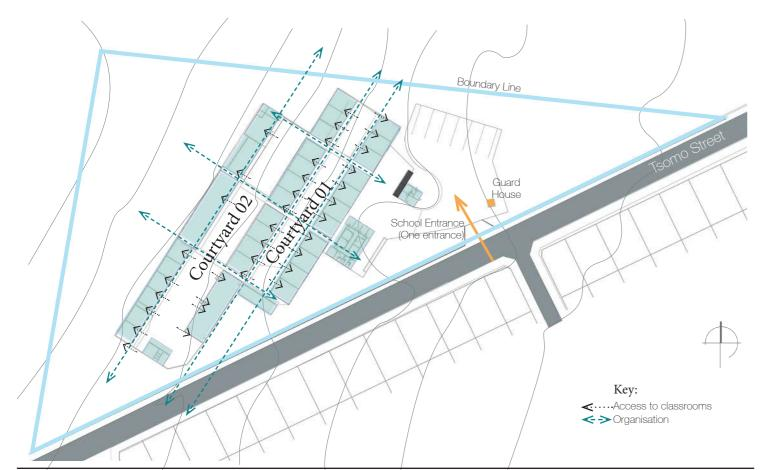


Figure 3.5: Arrangement of Tsako Thabo Secondary School (Author 2019)

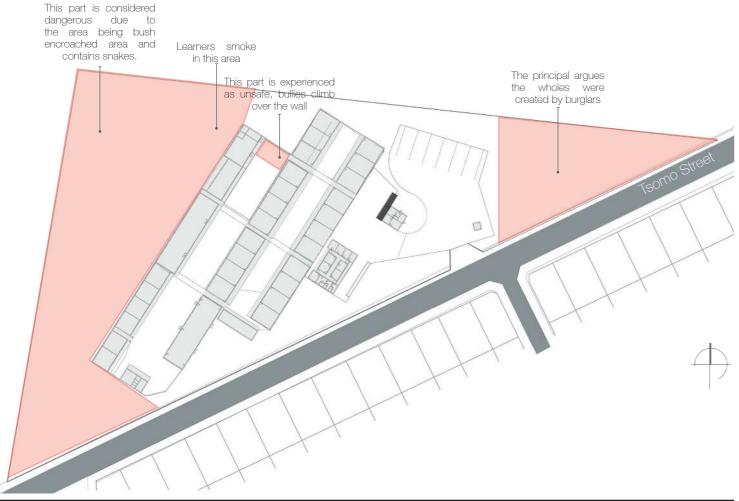


Figure 3.6:Identified unsafe zones in Tsako Thabo secondary School (Adapted from Achi & Venter 2019:28)

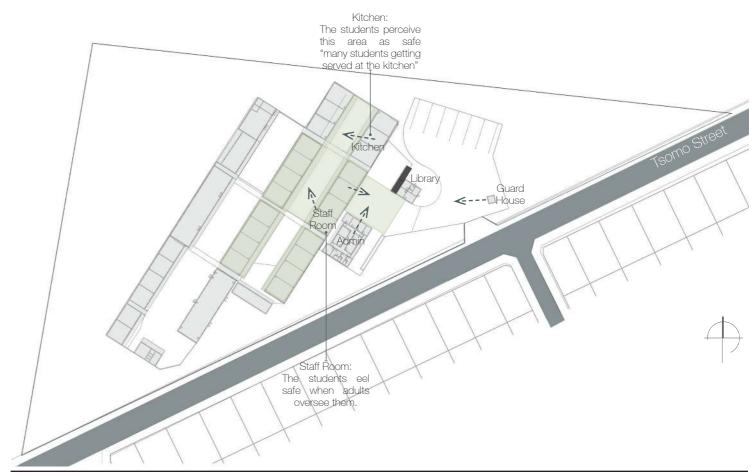


Figure 3.7: Identified safe zones in Tsako Thabo secondary School (Adapted from Achi & Venter 2019:28)

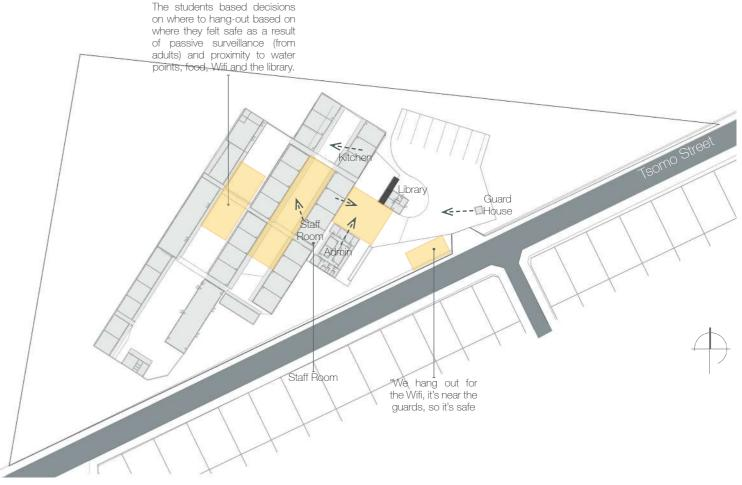


Figure 3.8: Identified recreational zones in Tsako Thabo secondary School (Adapted from Achi & Venter 2019:28)

Courtyard 01







Social Spaces





Edge Conditions







Learning Spaces





Courtyard 02







Figure 3.8 (b): Condition of Tsako Thabo secondary School (Venter 2019)

3.6.1 Spatial Conclusion:

the street or community. The school tends & Venter 2019:34). to become isolated and stands alone on its site.

inward nature; learners prefer courtyards surveillance from pupils and teachers. as unsafe (Achi & Venter 2019:34).

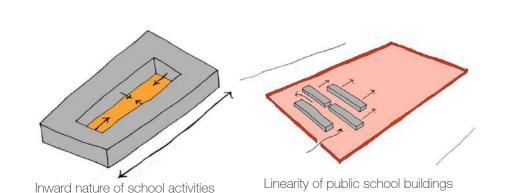
These findings look at the school complex Left-over space surrounding school and it becomes difficult for learners or as a whole. Spatial organisation of buildings property is unused and in most cases is arranged linearly, creating a uniform perceived as unsafe; these spaces are Venter 2019:34). language of the built environment applied accessed by bullies, external pupils from to each site. Buildings allow for the creation other schools and children not attending of internal spaces between buildings school who enter the school causing social (courtyards). The built form has no other issues. Fences of schools are damaged spatial contribution to its contexts such as and tend to become unsafe barriers (Achi

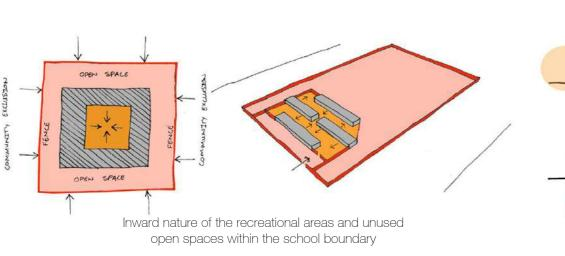
schools to the public realm or community It is observed that schools tend to have an such as public transport, waiting areas, allowance for informal trading and between buildings due to passive for commuters. Due to the negative in Chapter 2. connotation of leftover space, the Leftover space around schools is perceived relationship with the street becomes difficult. The school's urban edge is eroded

members of the public to engage (Achi &

Reflection:

The issues illustrated in figures 3.3 to 3.8 are further investigated and the spatial issues become apparent in the built environment of Tsako Thabo Secondary. Through the observations in this study, it is seen that There are no public spaces connecting the built environment contributes to socially generated issues suggested by the CDE (2017:2), Ebersohn (2016:2), Hammett & Staeheli, (2013:323) and Weeks (2012:3)

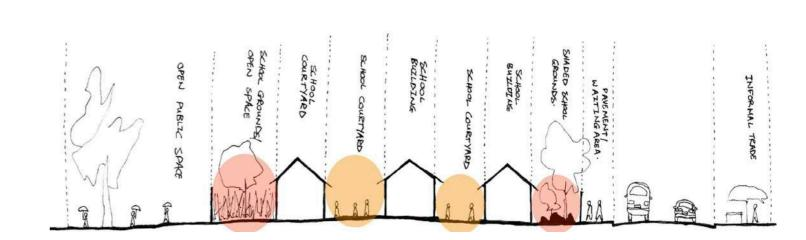




LACK IN PUBLIC SPACE FOR: TAX2/SUS WAITING AREA ENFORMAL TRADING

Spatial issues Boundaries / Edges: Space: Access: Impenetrable Boundaries Narrow Corridors with low visibility K., Singe entrance M Dead Ends -encouraging negative activity No link between open spaces and courtyards IIIII No relationship to the street edge Similar classroom typology-limiting classroom activity No relationship to the surrounding community Unused open spaces Unused classrooms become dead space Poor school entrance- hidden, no definition C Route Connectivity School Hall with inappropriate proportions for gathering and group activity Inadequate toilet facilities- social problems

Figure 3.10: Spatial Issues adapted from Ras (2019.2 Q2 Mapping) (Author 2019)



Restricting proportions of courtyards limiting interaction

Figure 3.9: Spatial Conclusions (Achi & Venter 2019:34)

101 10**\text{The Knowledge Economy**

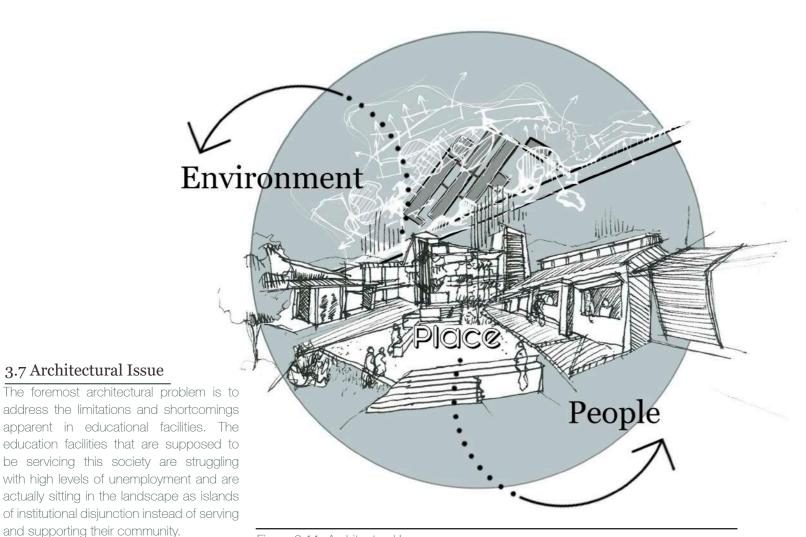
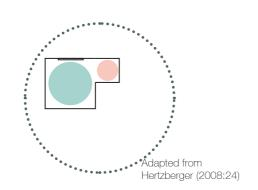
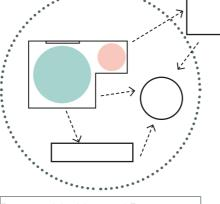


Figure 3.11: Architectural Issue (Author 2019)

Adapted from Hertzberger (2008:24)





Proposed Architectural Response

The Classroom

The Articulated Classroom

'Being Outward / 'Shared Learning' Learning in more than one space

Figure 3.12: Shift in Learning environments, adapted from Hertzberger(2008:24) to authors interpretation (Author, 2019)

3.8 The Classroom re-imagined

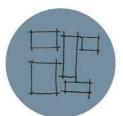
As identified in this chapter, design impacts the learning experience occurring in that space. Design, therefore, aims to investigate how space and place-making within Tsako Thabo Secondary School can assist in activating the knowledge economy through improved learning spaces.

In the investigation of figure 3.1, the continuum of architectural thinking of educational spaces, Hertzberger (2008:24) suggests a new spatial approach to the idea of the classroom to shift to an articulated classroom. This model creates the opportunity for various models of learning, such as co-learning or shared learning, to manifest alongside the traditional model of learning. This model suggested by Hertzberger (2008:24) is then developed to respond to the Mamelodi context to suggest learning in more than one space, incorporate entrepreneurial learning into a school and address the current spatial condition that is not supportive of the entrepreneurial environment.

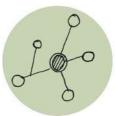
Thus, the following issues and opportunities are identified in this study to generate an appropriate architectural response illustrated in figure 3.13



Limited learning space unsuitable to the needs of the learner.



Arrangement of the classroom.



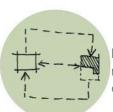
The co-exist/ shared resources.



The need to overcome spatial restrictions in the learning space.



Opportunity in design principles set out by the Minimum uniform norms and standards for public school infrastructure 2013 (Department of Education, 2013) as well as contextual solutions suggested by schools designed Kere (2015), Noero (2004) and Wolff(2017).



Incorporation of socio-spatial relationships to occur with the built environment.



Working within an existing school to address issues to improve learning environments and learning experiences.

Figure 3.13: Issues / opportunities identified in the learning context of Tsako Thabo Secondary School (Author 2019)

Design Development
4.5 Design Response
4.6 Design Development
4.7 Design Exploration

4.1 Preface

In this section, the development of an architectural response to an educational framework for social entrepreneurs that was set out in the previous chapters will be documented. The architectural response aims to mediate between the objectives of the educational, entrepreneurial and architectural context to respond to site-specific solutions.

The design will, therefore, aim to:

- 1. Connect to the street (Urban Vision)
- 2. Utilisation of space (Contextual Condition)
- 3. Respond to the context (Context)
- 4. Adopt a new educational legislative approach (Theory or Programme)
- 5. Multi-purpose (Programme)
- 6. Innovative building methods (Technology)

4.2 Conceptual Intentions

In the creation of an outward-looking school for social entrepreneurs, the conceptual intention is to work within an existing school (Tsako Thabo Secondary School), incorporating entrepreneurial learning into the school and address spatial issues apparent in the school.

Thus, the objective is to create an architectural language that responds to the fine grain of informality of entrepreneurial businesses that fracture and differentiate the urban condition in Mamelodi East. As identified in the previous chapters, the existing institutional scale and concept of the 'free-standing' unit restricts learning and does not allow for this type of informality to occur due to scale, material, spatial restrictions, and architectural response.

The intention is to morph the school typology and incorporate an entrepreneurial typology into an existing school. Morphology also refers to changing learning spaces in order to address the shortcomings visible in the current condition.

The existing and entrepreneurial context is the main informant to an architectural response providing contextual, typological and architectural solutions for this site.

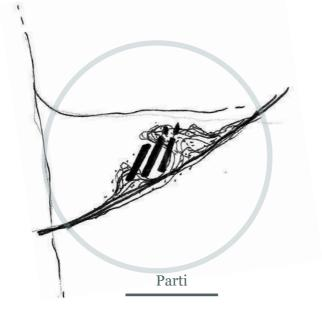


Figure 4.1:Parti diagram of scheme (Author 2019)

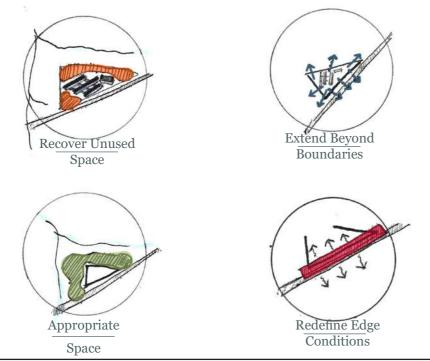


Figure 4.2: Site Intentions (Author 2019)

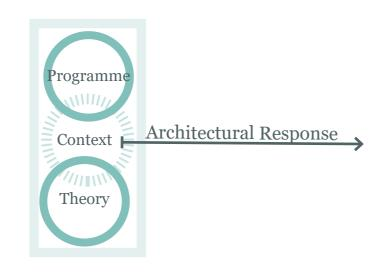


Figure 4.3: Site Intentions (Author 2019)

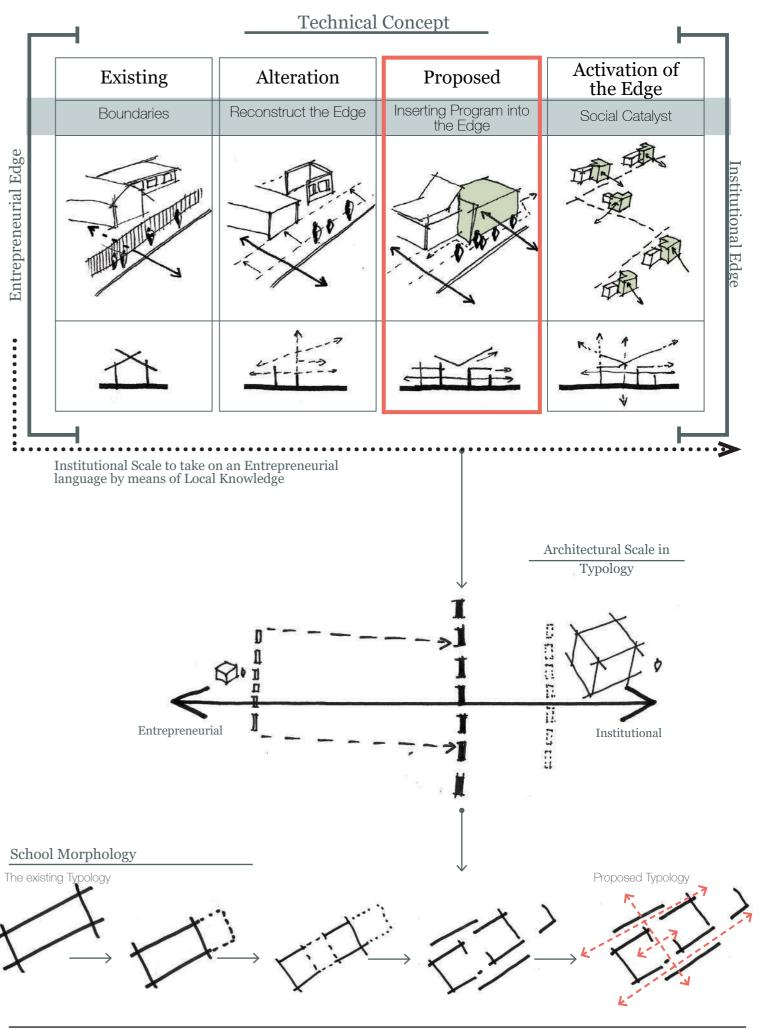


Figure 4.4: Conceptual Intention (Author 2019)

4.3 Concept Expression

The conceptual intention is illustrated and and scale of the existing typology and site to create an architectural response. knowledge illustrated in figure 4.5. These and address social issues. parts are set out to guide the architectural

4.4 Architectural Informants

The architectural response is further 'existing condition' mentioned above. understood in the categories of informants. These informants draw from the previously discussed chapters - programmatic, specific community and place.

These informants take form as:

a. The Existing Condition

Tsako Thabo Secondary School, that is contextual. The site informs the spatial e. Technology intended to be re-used and refurbished placement of the building to step down Refers to how architectural design to allow for a school morphology to as levels with the site and inform space- responds in terms of structure, material, occur. The re-use of the school requires a making and how the structural tectonics and systems to site-specific solutions. response that acknowledges the fine grain manifest as it moves with the slope of the

b. The new condition:

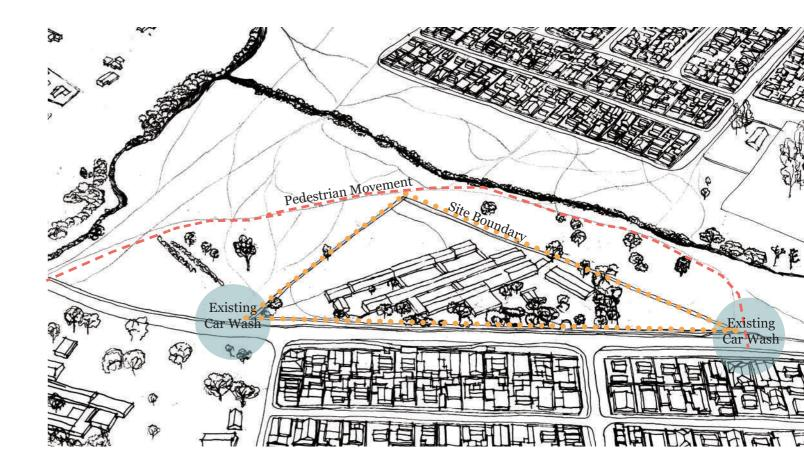
This refers to the new typology that context (physical and natural). considers, introduces and responds to density, scale, material, and typology of the d. Programme

c. Site, Topography and Context

contextual and theoretical - in order to design response, by means of developing develop an appropriate response to a spatial principles from entrepreneurial driver (explored further in this chapter). The and space-making in the architectural slope of the site moves down to the North- response. This refers to the existing school on-site, West and informs the response to become

expressed through an exploration of three surrounding entrepreneurial businesses to The massing is influenced by the existing parts: relationship, threshold, and local fracture the built environment of the school trees on-site, guiding form-making to take shape and offers opportunities to create courtyards, gathering places, and opens up visual corridors to the surrounding

Architectural intended programme and programmatic requirements inform the way architecture is planned, created The site or context is the main informant to the and facilitated (Department of Education 2013). It also informs the programmatic implementation of 'Edge City' to re-imagine activity in Tsomo Street, the existing slope the importance that edge conditions of grading the site and using context as a education facilities have with the community



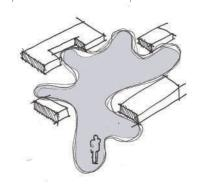
Relationships

The intangible connection that exists between public buildings, the environment, the street, and the movement corridors.



Thresholds

To adapt and utilise the space 'in-between' an existing public building, creating 'moments' (thresholds) to how these spaces meet or how spaces are created.




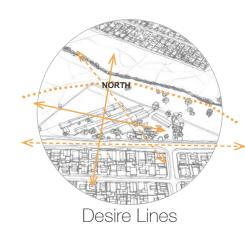
Local Knowledge

Discovering the socio-spatial and socio-economic values derived from the surrounding environment and a variety of actors.









109

Figure 4.5: Expression (Author 2019)

Figure 4.6: Informants (Author 2019)

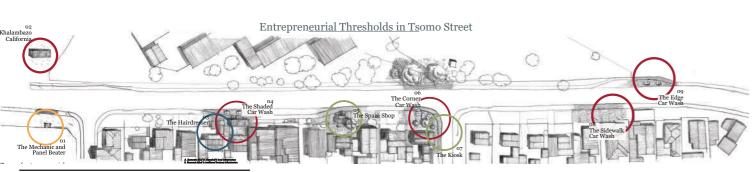


Figure 4.7: The Edge of Tsako Thabo Secondary school (Author 2019)

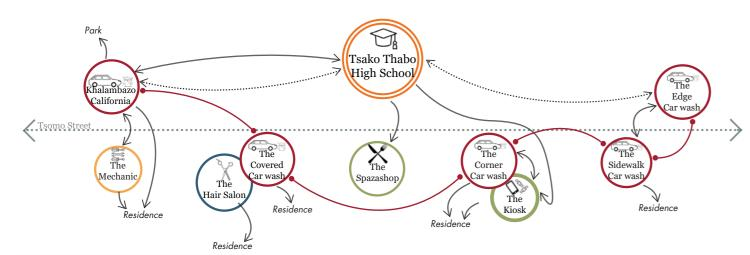


Figure 4.8: Relationships between nodes (Author 2019)

Rhizome Theory

Fresh Rhizome of cassumunar ginger bengal



Figure 4.9: Visual representation of Rhizome and ANT Theory (Pringle & Landi 2017:118) (Author 2019)

Actor Network Theory Diagram depicting the tree root system

Diagram of the application of ANT to indicate established relationship between parts



4.5 Design Response

4.5.1 Context as a Design Driver

From the synthesis of the preceding chapters, the incorporation of social Metaphorically the theory is described entrepreneurship, high levels of to define research that does not have a entrepreneurial activity in the context and distinct beginning, end or hierarchy but school, the supporting theory suggests encourages the connections between its the value of incorporating entrepreneurial parts (Seijo 2005:185). This thinking forged learning into school models and the alliances between seemingly diverse ideas, relationship between parts.

surrounding context of Tsako Thabo explain the relationship and connections Secondary School to set out spatial between parts derived from Rhizome principles. These principles are established theory. This theory is a methodological from entrepreneurial activity in Tsomo approach to social theory. Everything in the Street to inform space- and place-making natural and social worlds exists in constantly in the creation of architecture.

the relationships and possible relationships the entrepreneurial nodes have with each From left: figure 4.9 a. Fresh Rhizome of Seijo 2005:185).

Rhizome theory

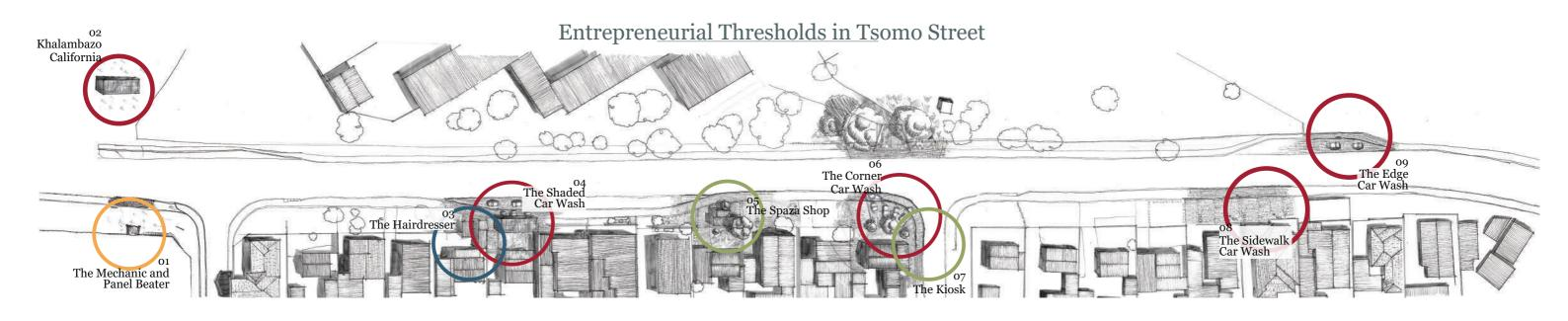
sense: "plant stem that sends out roots these identified entrepreneurial nodes and shoots from its nodes" and can be in Tsomo Street illustrated in figure 4.10. linked to a model tree (Pringle & Landi This investigation was to determine the 2017:118). Ideas have a distinct beginning, entrepreneurial typology at each node. branch out in chronological order and the From these nodes, spatial principles are ends to form knowledge points (Pringle & derived and illustrated in figure 4.11 to Landi 2017:118). They are critical notions inform design decisions in space- and of independent identities that are always in place-making. the process of becoming.

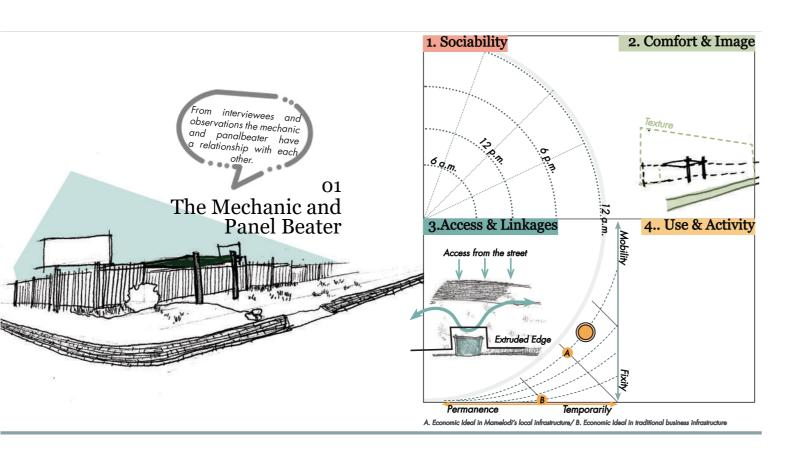
elements, and concepts.

The opportunity arose to investigate the The second theory, ANT, is used to further shifting networks of relationships. All the factors involved in a social situation are The school edge in Tsomo Street on the same level, and thus there are no is investigated to determine the external social forces beyond what and entrepreneurial activity illustrated in figure how the network participants interact at 4.7. According to information derived present (Seijo 2005:192). Thus, objects, from research conducted in Chapter ideas, processes and any other relevant 2, it is clear that Mamelodi consists of factors are seen as just as important. many layers, actors and parts that are Therefore, the relationship between these complex in nature. Figure 4.8 illustrates parts or elements is considered important.

other. These relationships or connections Cassumunar Ginger Bengal, b. Diagram fall within the constructs of what is known depicting the tree root system, c. Diagram as the Rhizome theory and Actor-Network of the application of ANT to indicate the theory (ANT)(Pringle & Landi 2017:118; established relationship between parts (visual representation of Rhizome and ANT theories (Pringle & Landi 2017:118).

The Rhizome theory is used in a botanical A deeper investigation is initiated into





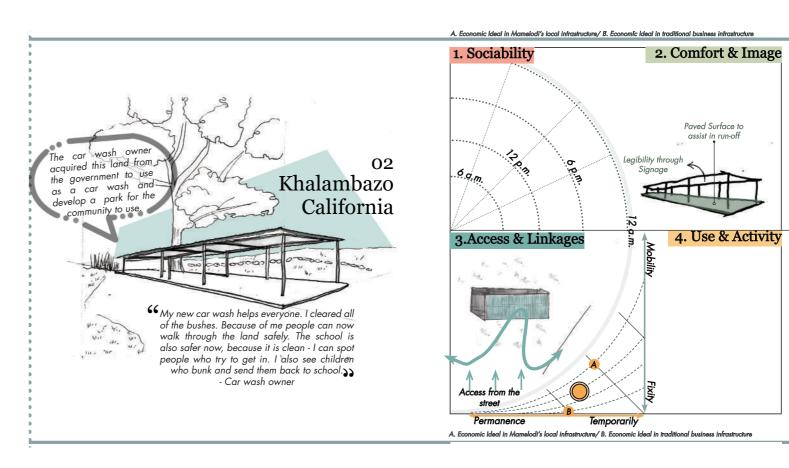
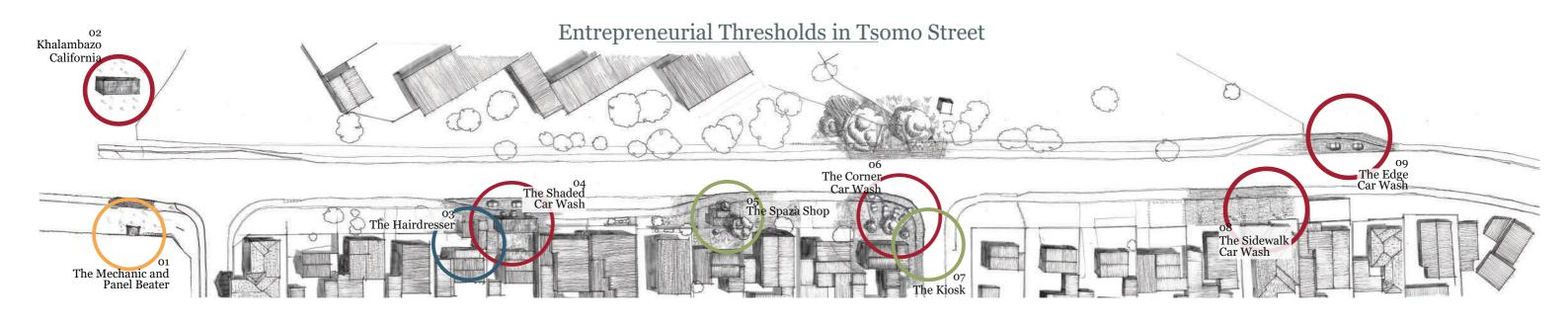
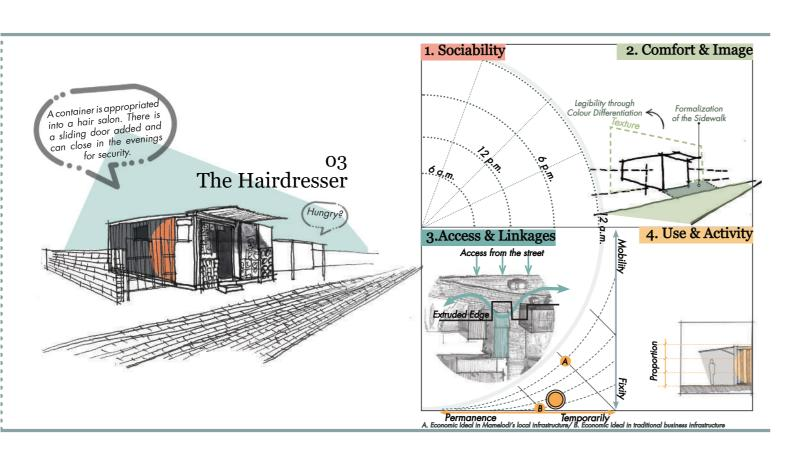


Figure 4.10: Entrepreneurial study in Tsomo Street (Author, 2019)







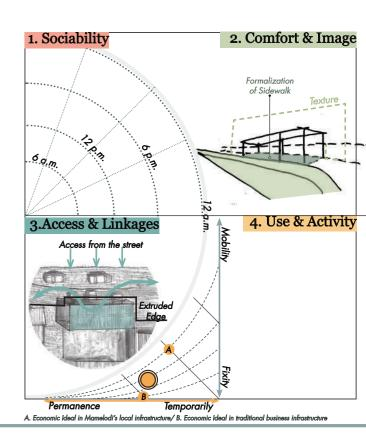

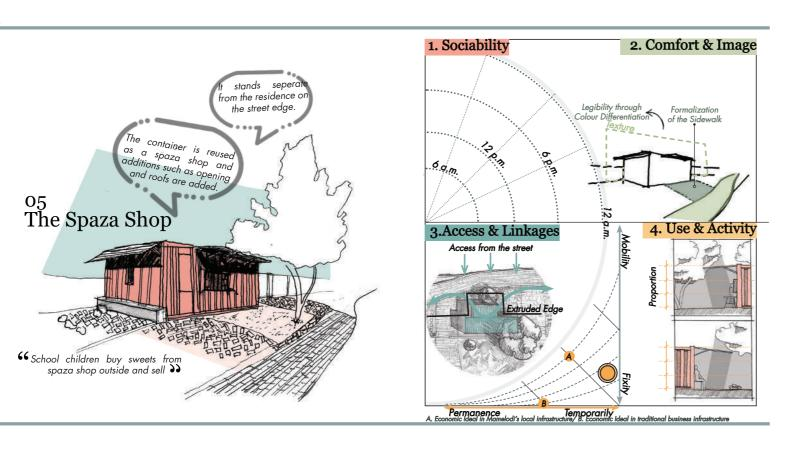


Figure 4.10: Entrepreneurial study in Tsomo Street (Author, 2019)





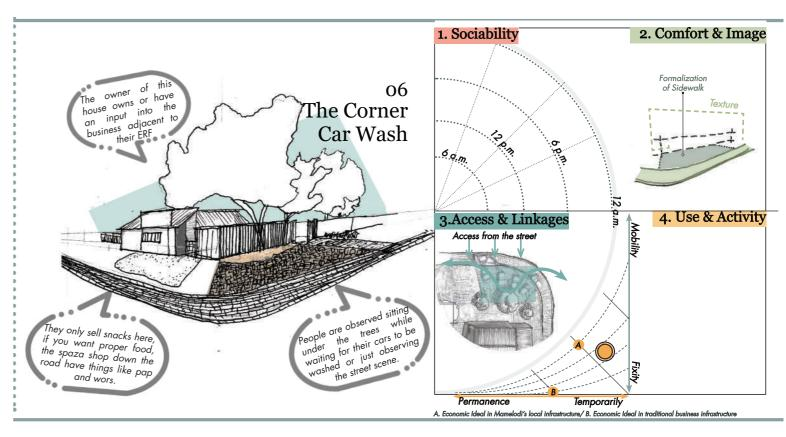

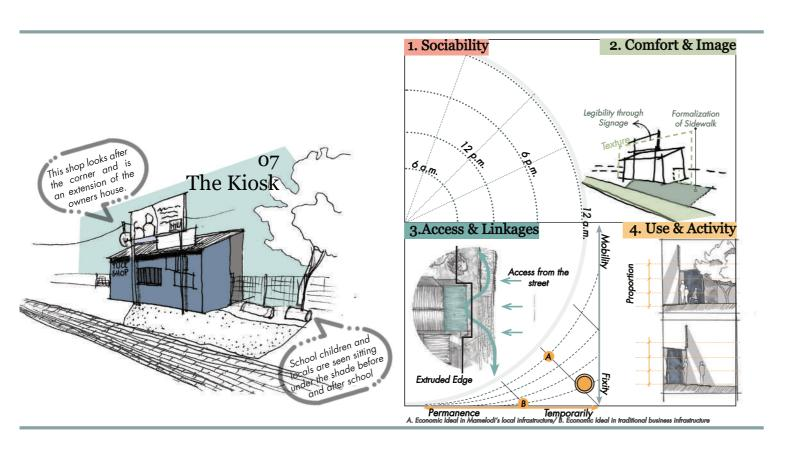


Figure 4.10: Entrepreneurial study in Tsomo Street (Author, 2019)





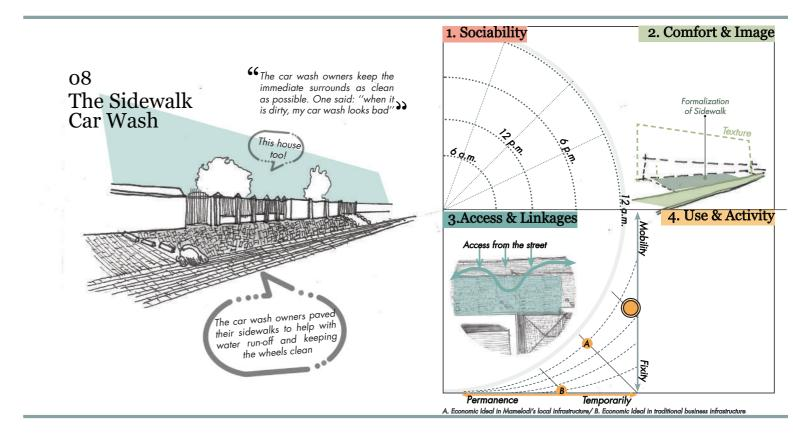
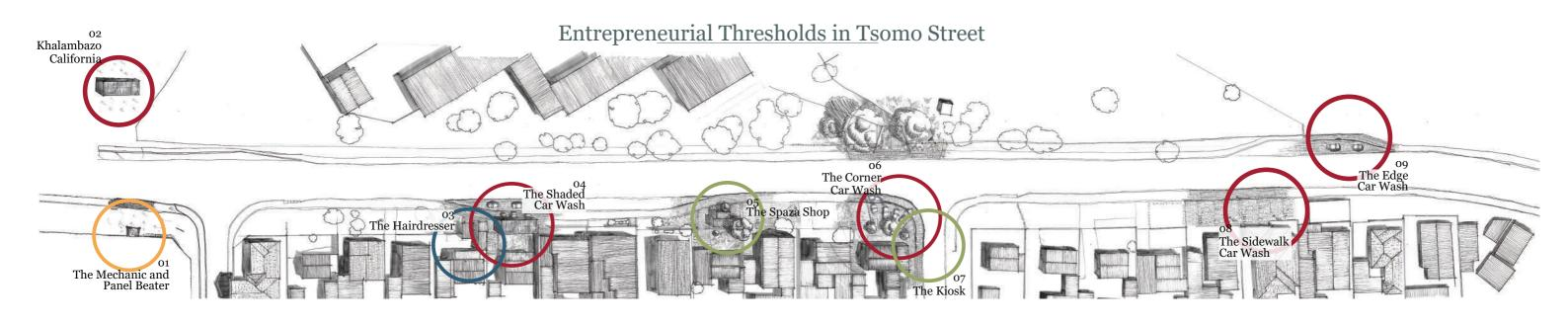
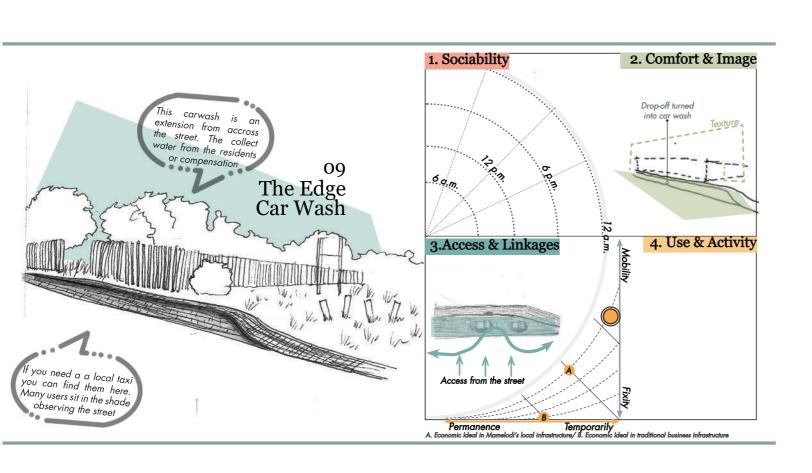
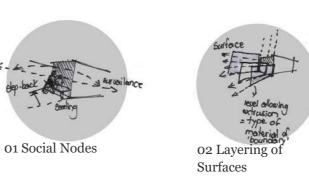


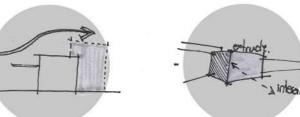
Figure 4.10: Entrepreneurial study in Tsomo Street (Author, 2019)

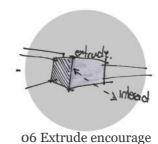




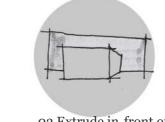
4.5.2 Entrepreneurial Spatial Principles



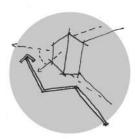




interaction



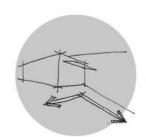
o3 Extrude in-front of Surface- Solid Texture



04 Stepped Surfaces



07 Extrude through surfacetransparent texture



o8 Stepped back Surface



09 Proportion in Height



10 proportion in Width

Figure 4.10: Entrepreneurial study in Tsomo Street (Author, 2019)

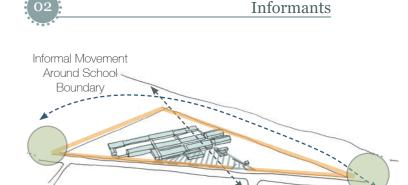
Figure 4.11: Spatial Principles (author, 2019)

05 Introduce Scale

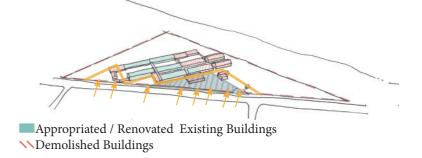
01

Tsako Thabo Secondary Schools

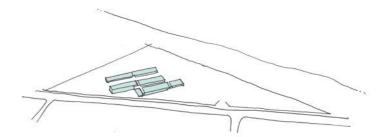












4.6 Design Development

A series of design iterations are explored to develop an appropriate architectural response in Mamelodi East to incorporate entrepreneurial learning into Tsako Thabo Secondary School. It is therefore important to set out the strategy of how to intervene with the existing and how such a programmatic intervention will be feasible in the community of Mamelodi.

4.6.1 Mediation of the existing condition:

In response to the analysis in previous chapters, and in order to address the creation of supportive learning environments (Mampane & Bouwer 2011:14), Tsako Thabo Secondary Schools built environment is analysed and opportunities are identified on how to intervene with the existing condition.

Some buildings are demolished due to the spatial conditions created by impacting socio-spatial problems in the school identified in Chapter 3. Buildings are also identified to be demolished due to spatial opportunities which will be discussed later in this chapter. Figure 4.13 illustrates the unpacking of the buildings that are maintained by Tsako Thabo Secondary (STATS SA, 2016) School.

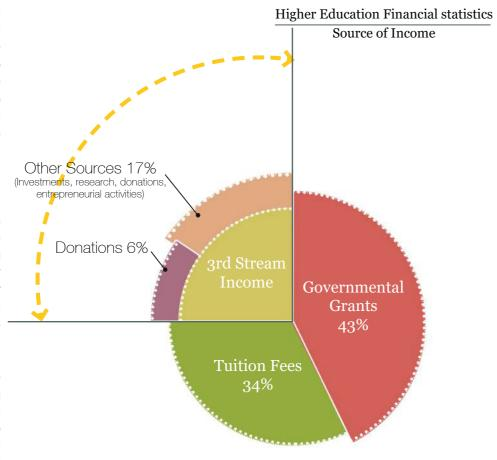


Figure 4.12: Source of income proposed for adopting a business strategy (STATS SA. 2016)

4.6.2 Programme implementation as a Business Strategy_

The proposed programme aims to provide and support the shortcomings of financing a Higher Education Model illustrated in figure 2.4 (Chapter 2). Currently, schools depend on Governmental grants and the intention is, therefore, to provide a business strategy for the school to become entrepreneurial. This strategy will rely on third stream income (Stats SA 2016) and allow the school to develop as funding becomes available. The school can be developed in a sustainable manner while addressing the urban issue.

Figure 4.13: Unpacking of the buildings that are maintained (Author 2019)

Programme implementation as a Business Strategy



1. Phase One -

Re-imagine Tsako Thabo Secondary School

This phase proposes to address spatial issues apparent in the existing Tsako Thabo Secondary School. This phase intends to re imagine space making to allow for a new culture of learning to manifest within the existing, by starting to address required design principles of the Norms and Standards(2013) (sports field) of school design and establish an entrepreneurial connection with the street by establishing the two car washes on either sides of the schools.



3. Phase Three – Tsako Thabo Entrepreneurial School

This phase intends to use the energy produced in phase two and direct it back into phase 1 to reshape the existing school into the final stage (phase three). Reimagining Tsako Thabo secondary School to connect the new intervention with the existing school



2. Phase Two – Extend Tsako Thabo Secondary

School & Community Connection

This phase is aimed to utilize the unused landscape surrounding the school on the North, East and western parts of the school and strengthening the edge to Tsomo Street. Extending the school and the community to merge boundaries in the form of services to aid social entrepreneurship.



4. Phase Four – Future Development

As a result of the development in the previous phases, this phase is aimed at strengthening community networks with the school towards the greater community



4.7 Design Exploration

The exploration of an architectural response. All models and sketches are the authors materials.

Exploration 01

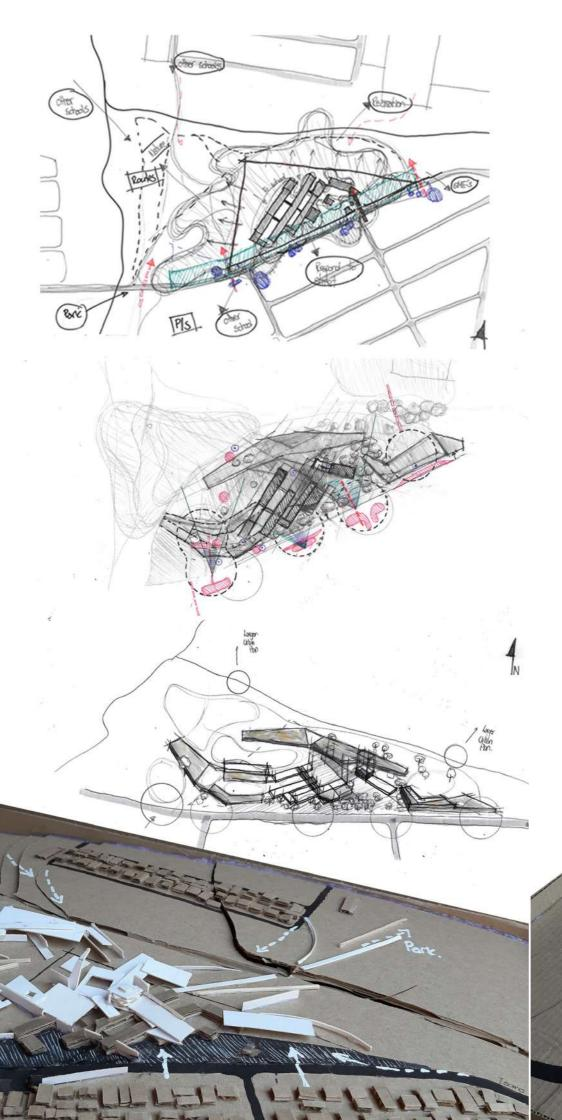
Emotive Model

This primary exploration was conducted as a simple emotive spatial model exploration. This model is a massing and conceptual exercise to determine the opportunity on the site without looking at programme or requirements but relying on intuition and opportunities on-site. The model investigates the relationship between the preliminary placement of the new building in response to the existing school. The model investigates how the new response can overcome with the existing school to reshape the current conditions that are not contributing to learning environments (Jimenez 2018:21,23; Weeks 2012:1).

Through a sketch exercise, potential form and massing were derived from the exploration model. The massing also intends to reconfigure the existing boundaries of the school moving away from the free-standing unit (Dewar 2007:4,7) and reusing unused property in the school, along the boundary and around the school. The building form creates courtyards to motivate the use of internal interactive space between buildings and guide users through these spaces.

Reflection:

The model revealed the potential interaction with the school edge of Tsomo Street, introducing various scales of interaction. The building shape requires a more controlled approach grounding the response to the existing and what users need to experience. The site has many existing trees that could contribute to the experience and to the internal spaces created between the buildings (natural environment and possible passive systems). The proposed use of the site might be too extensive, and a scaled-downapproach should be applied.

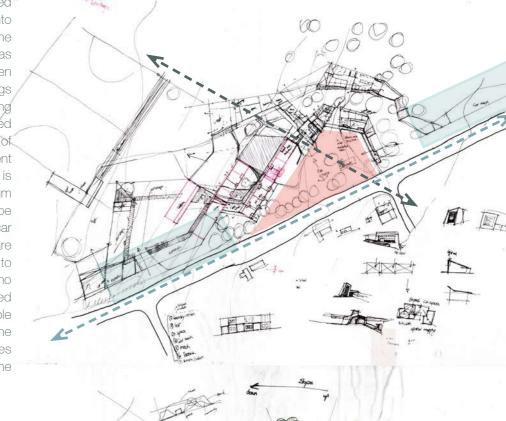


Exploration 02

Developing on the first exploration, aimed at refining the previous exploration into controlled form. The placement of the forms on-site reconsidered the effect it has on internal spaces (courtyards) between the new and existing buildings. Buildings are placed between existing trees allowing the architectural response to be informed by the site condition and in consideration of spatial contribution the natural environment can make. The new proposed edge is moved back to allow for a continuum of public and private spaces to shape the edge (GCRO 2018:41). Existing car wash entrepreneurial businesses are formalised on both edges of the site to recognise the business corridor in Tsomo Street promoting vibrant and well-used streetscape (UrbanWorks & Sustainable Livelihoods Foundation 2017:23). The programmatic placement on-site moves from public interface to specific use of the school activities.

Reflection & Opportunity:


The potential form and massing still seem random and not grounded. Courtyards seem uncomfortable and require design consideration. The massing of buildings is creating uncomfortable corners that create future problems. A spatial link forms movement through the site, creating a public space on the one edge to filter interaction from public to private and then guide movement into the school and implement various layers of entrepreneurial activity to attract various users (Urban Vision).





Exploration of Roof Scapes

The design intention of the roof is to configure the learning experience and the culture of learning in schools (Jimenez 2018:24, Muller 2015:1). As discussed in Chapter 3 the existing classrooms create many spatial restrictions and the opportunity arises to address these limitations. The roof becomes an extension of the existing building and this idea is further explored throughout the design development.



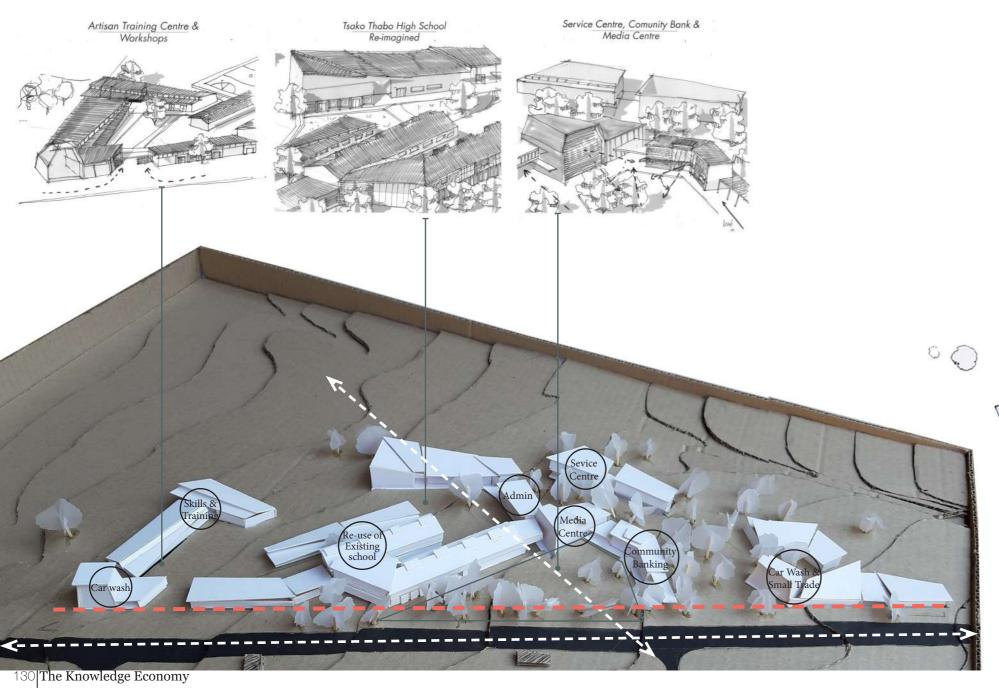
Exploration 03

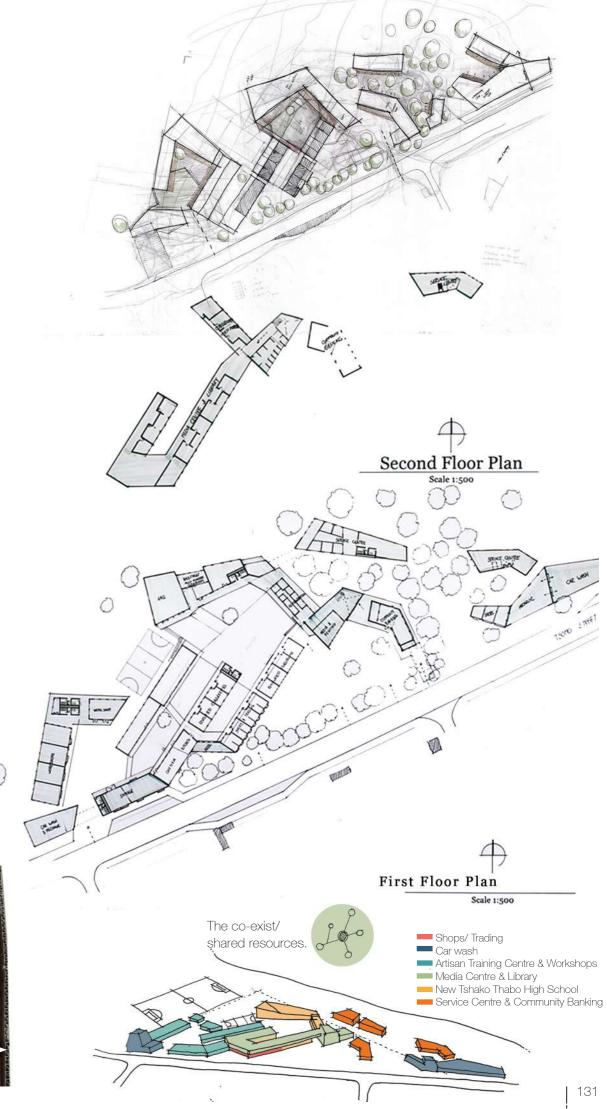
In this iteration, the design set out to allowing the creation of social spaces street and angle Tsako Thabo Secondary contribute to one another (refer to Chapter Puren 2016:11). 3 conclusion). Programmatic placement is explored to filter user interaction from public Critique: to private, Buildings are set back from The public connection needs to be environmental strategies to assist with the

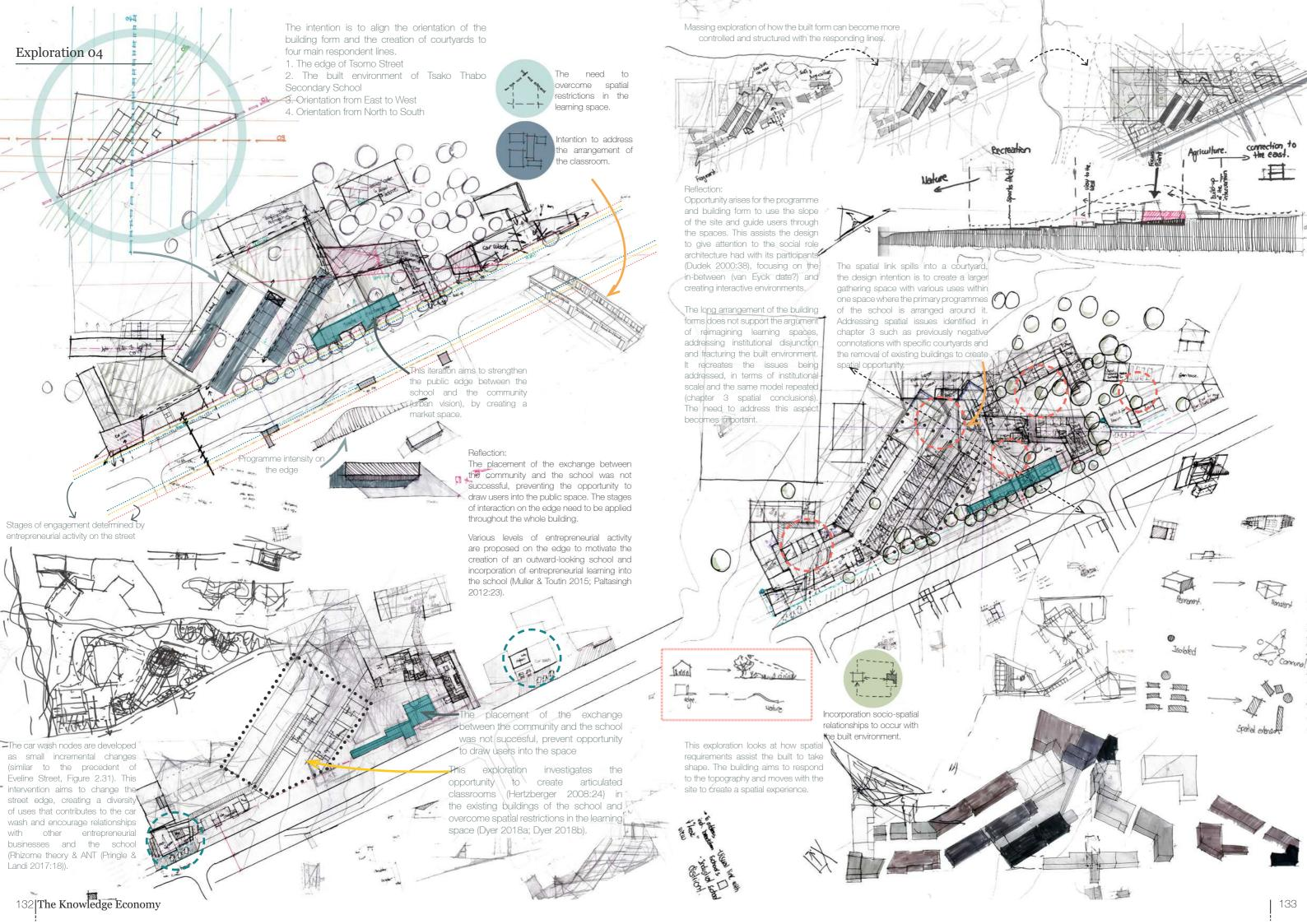
explore the programmatic requirements (Barker 2009:115). These spaces act as is aligned at. Courtyard spaces need and zoning to investigate how they can platforms for social interaction (Human & refinement and need to be designed to

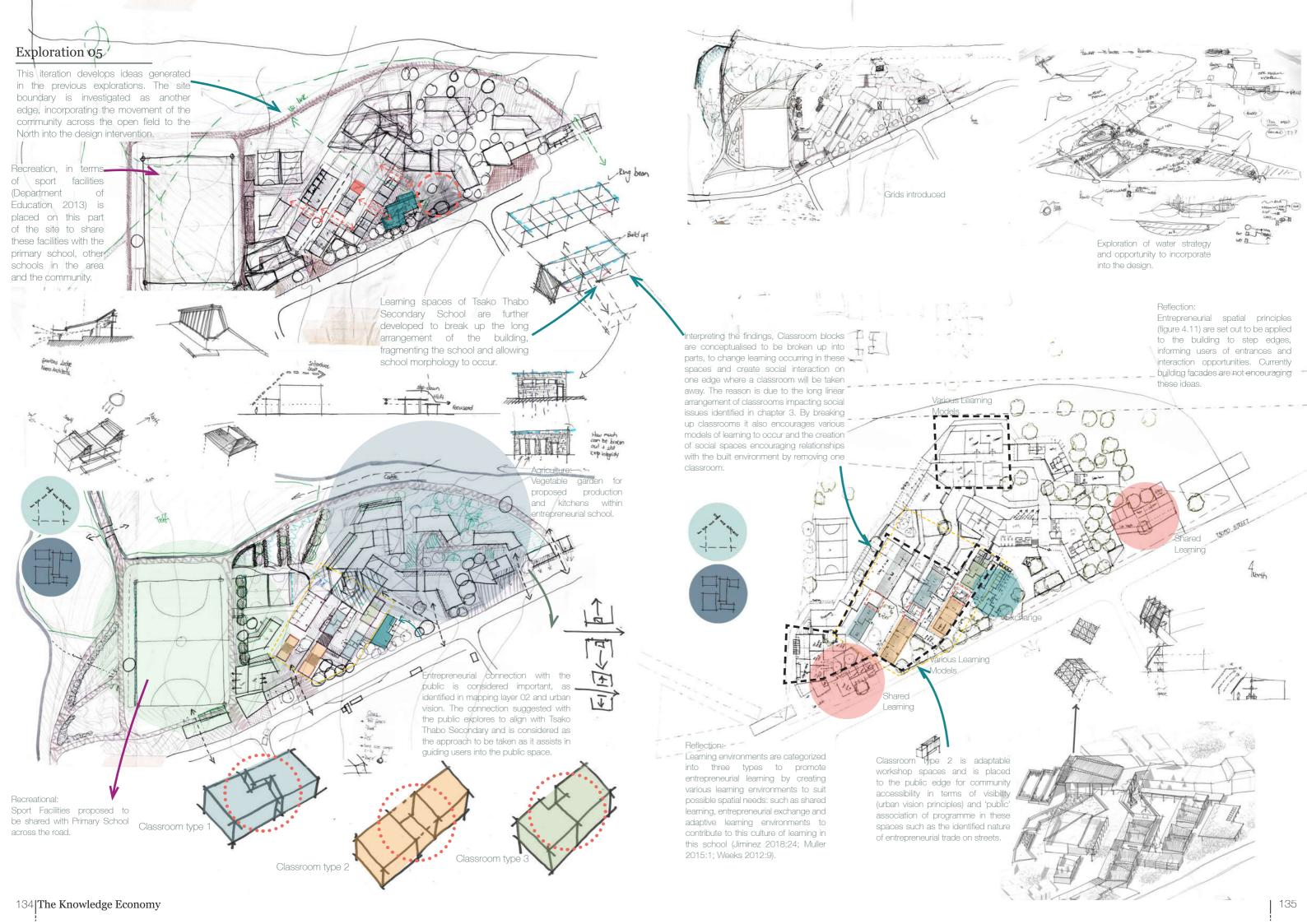
Tsomo Street, creating wider pavements to more intentional between the school and western sun that can affect and impact the enable pedestrian movement, interaction community and an architectural intervention learning environments (refer to mapping in and street vendor activity on the street needs to motivate this interaction. The Chapter 3). The programme and building edge (findings in layer 02 mapping). The site requires further exploration in terms need to intervene more with Tsomo Street building form is further developed to of the edges, possible connections to and its various users. Access, and safety become more grounded and intentional, to encourage entrepreneurial incorporation should be considered and controlled guide users through the space. Courtyard into the school. Building forms still seem through design decisions. spaces encourage movement from the 'random' and need to be grounded more main spatial link and create internal streets deliberately to desired lines such as the

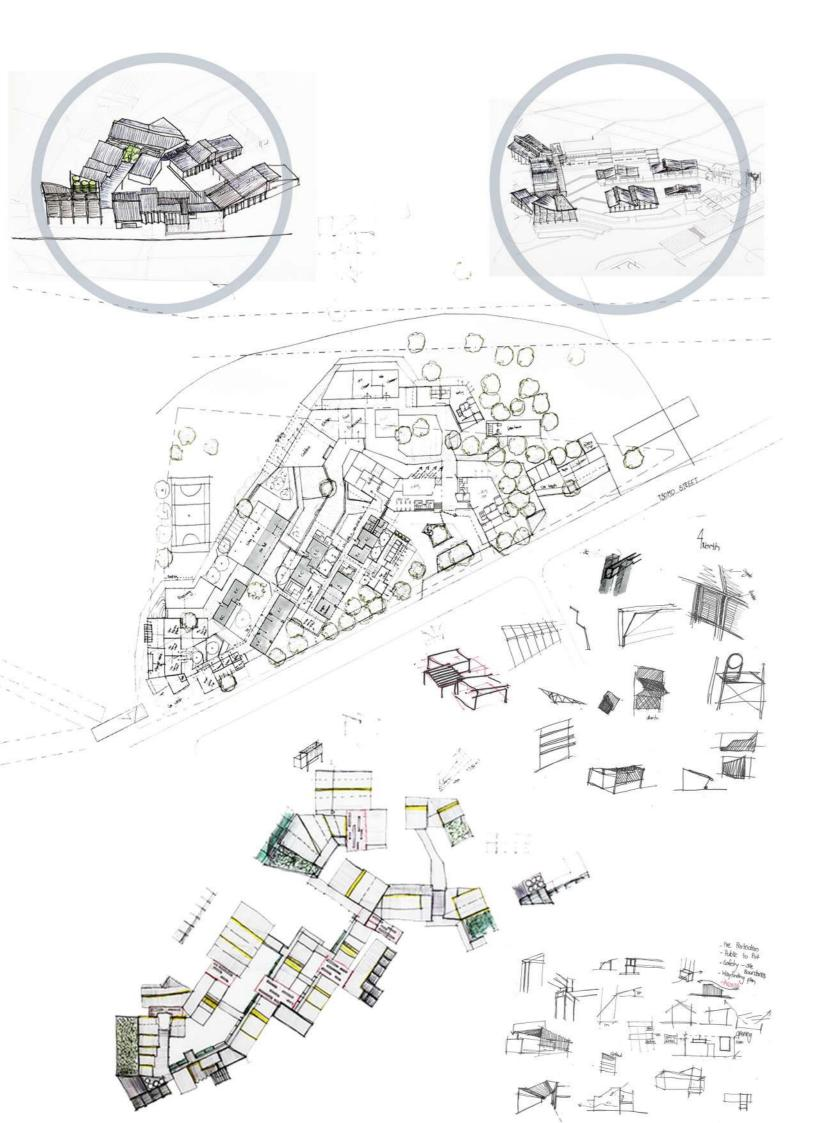
inform social interaction to happen in that space: Currently, the courtyards seem uncomfortable. The building angle requires











Exploration o6

This iteration develops ideas created in the previous explorations. The intention in this iteration was to develop the building to a stage to understand how programme requirements, building form and the "in between" impacts one another. The school buildings are then taken further to develop the new proposed architectural response to the existing. This approach is considered important to the dissertation study as it is suggested as a possibility for other schools as well.

The intention is to explore the opportunity of the school buildings have (phase 3 business plan) to interpret what needed to happen in phase 1 and 2 to produce phase 3 of the business strategy.

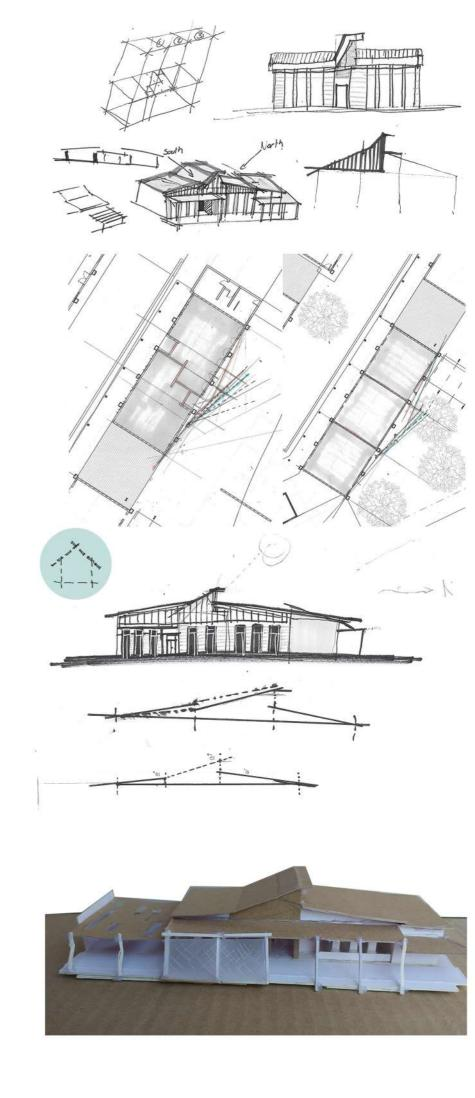
This iteration explores the boundary of the site, incorporating the movement and access from movement edge into the boundary of the school, promoting aspects such as passive surveillance and edge conditions (urban vision, mapping layer 02 and entrepreneurial spatial principles.

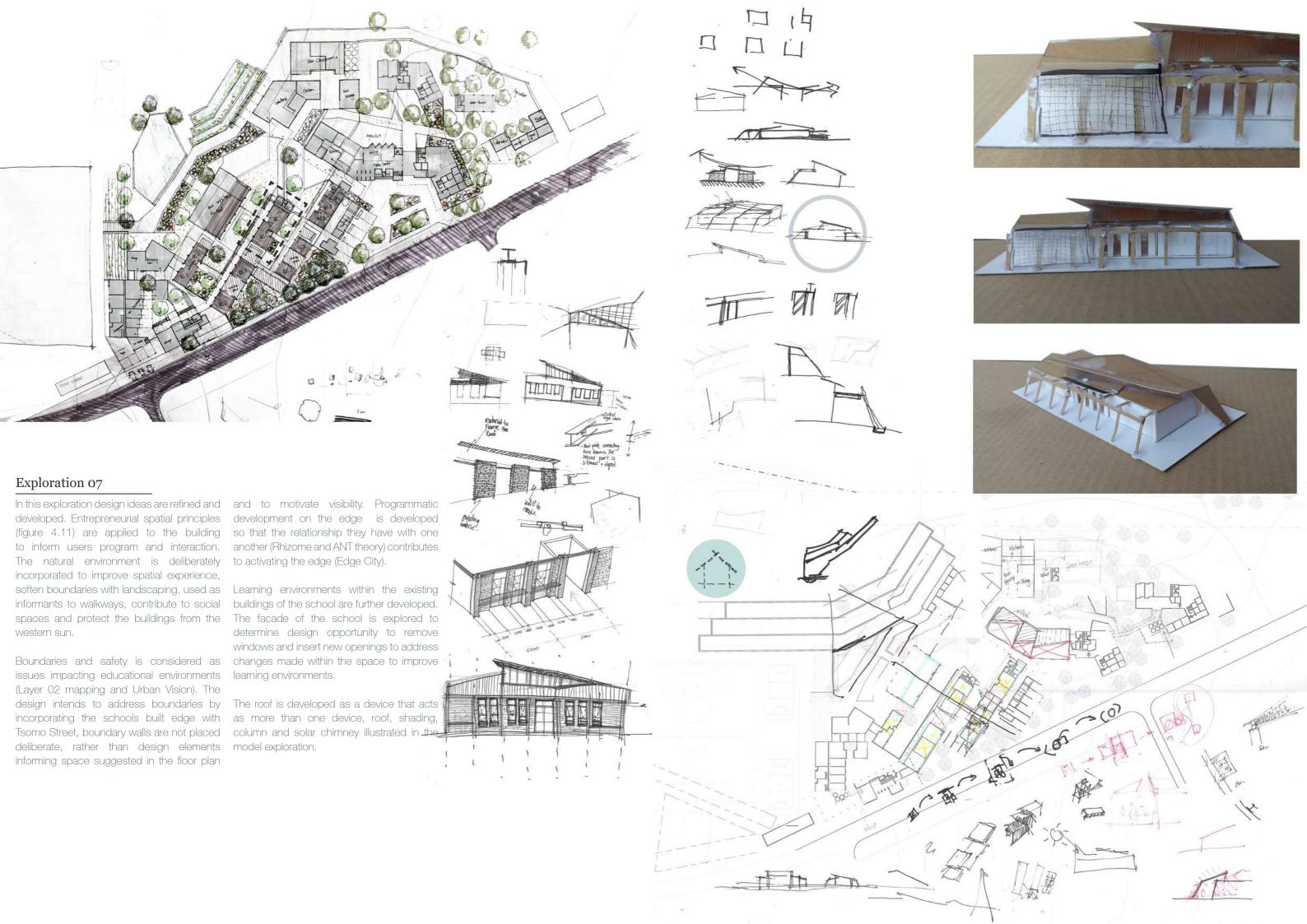
The concept of the roof is explored in this iteration to provide focus on the centre of each classroom block suggested in iteration 5. The roof explores here to wrap as parts over the building.

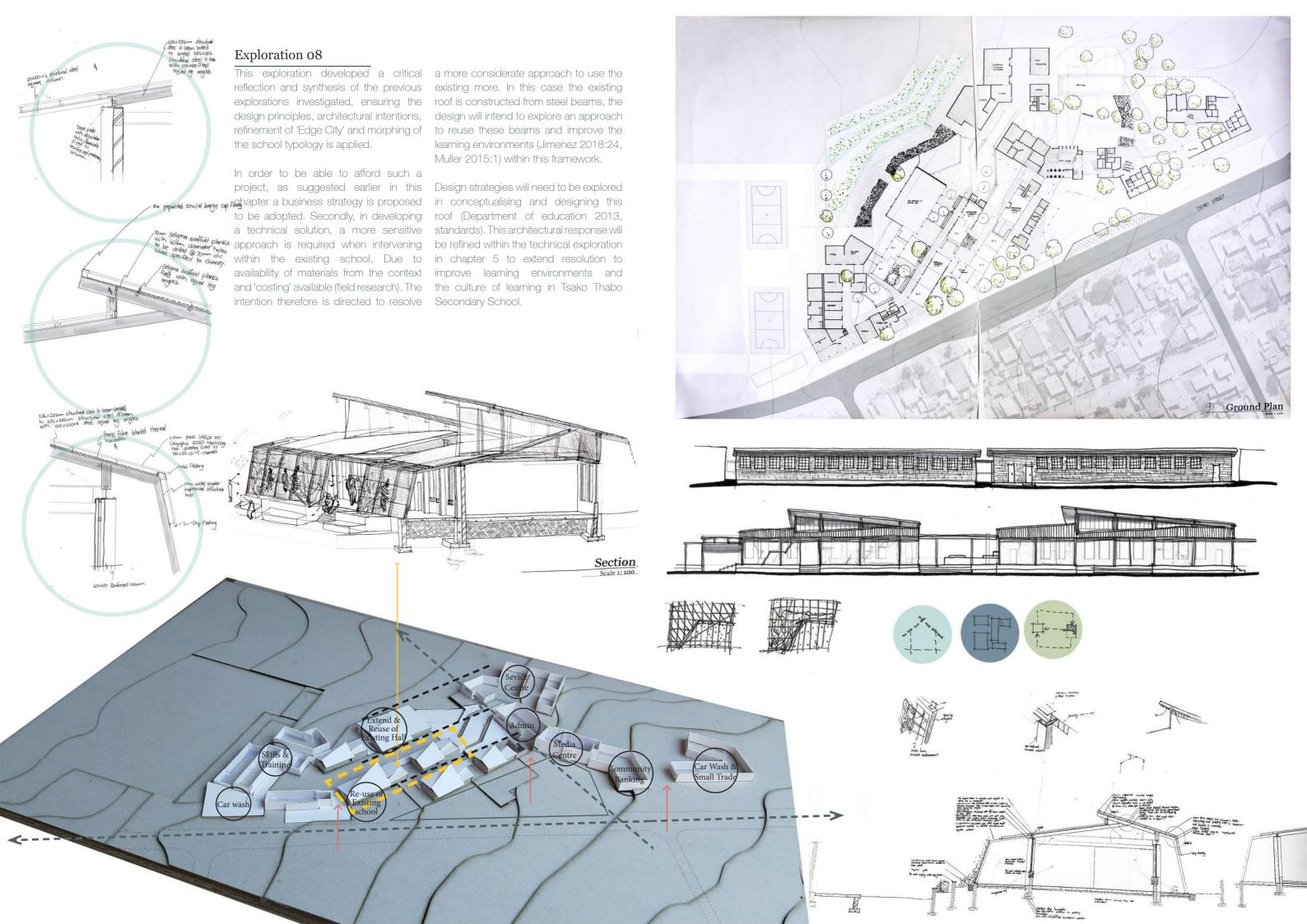
The iteration explores with boundaries to the edge facade transparency improving: visibility, accessibility and including the public into the school.

Reflection & Opportunity

The roof creates uncomfortable endings in terms of design observed in model exploration, material and assembly. It creates future problems with rainwater, how materials meet at the ends. The direction of the roof explored will be expensive due to the many connections suggested and doesn't provide economical solutions. The window also creates too much exposure to the Nort-western facade that will make classrooms to hot and uncomfortable. The roof is also not consistent in creating an architectural language, it seems "safe" and does not reflect the spatial exploration created on plan.









- 5.1 Overview
- 5.2 Technical Intention 5.3 Contextual Condition

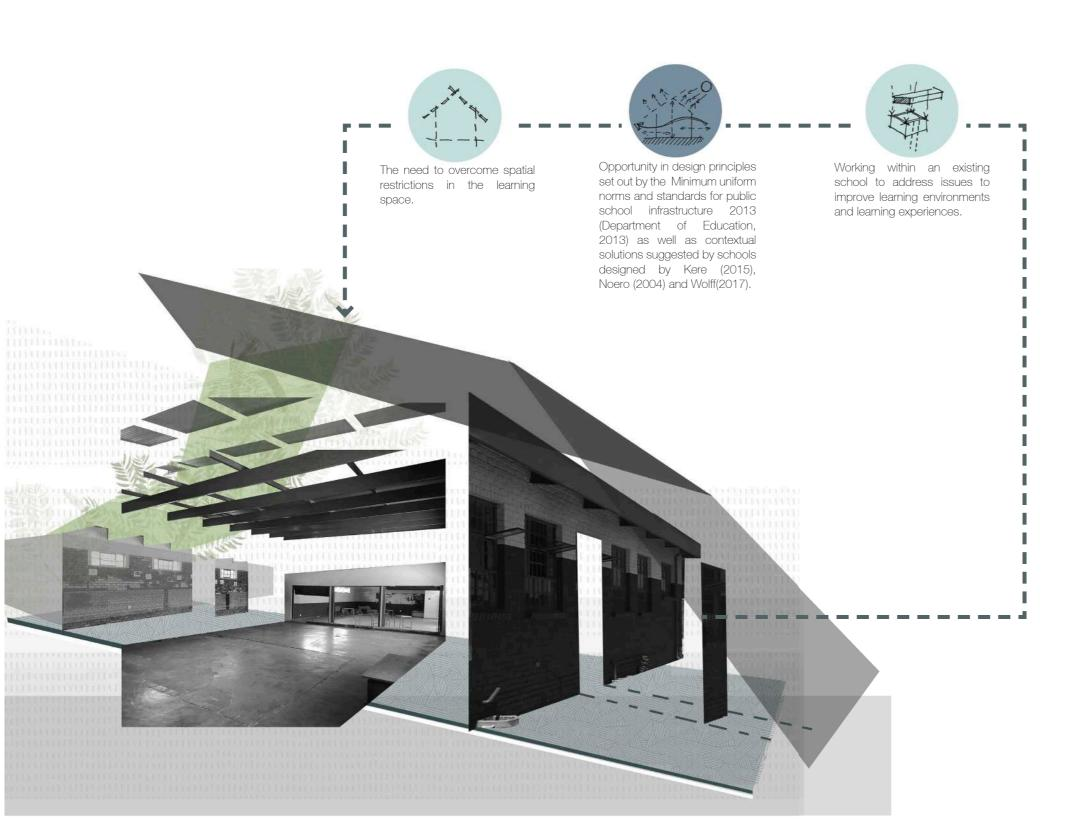


Figure 5.1: Technical Concept (Author 2019)

5.1 Overview

This chapter explores the technical The technical concept expresses the expand to the technical investigation. design decisions which are based on theoretical and programmatic requirements and will be approached as an extension of the design response to the site and landscape.

5.1.1 Technical Intention

The intention is to reimagine educational facilities into a stimulating, supportive and inviting environment, addressing shortcomings apparent in the current Secondary School. The theoretical exploration draws from the theoretical the built environment to improved and (Jimenez 2018:24; Weeks 2012:4). versatile learning environments.

5.1.2 Contextual Condition

As uncovered in the previous chapter, spatial conditions inherent in school through design, materiality, light, typologies play a role in a student's construction, detailing, layering the inability to complete their educational environment and systems. Architecture pathways (Higgens et al. 2005:7; Jimenez and space inform the behavioural, physical, 2018:24). As uncovered in Chapter 3, emotional, cognitive and social aspects of the arrangement and orientation of the teaching and awakens creative thought classrooms in relation to the walkways are (Bjørnholt 2014:117). The architectural inconsistent and leave classrooms cold tectonic exploration aims to enhance a and under-lit due to some of the classroom platform and experience through spaceentrances being located on the South-East and place-making in creating a school for end and other the North-West (refer to social entrepreneurs. Figure 3.5).

investigation of the final design synthesis Secondly, the conceptual intention in terms of material, technology, services, of morphing the school typology into environmental strategies, and construction. incorporating an entrepreneurial typology

51.3 Technical Concept

The architectural design is informed by the theoretical premise, set out in the educational learning environments, and socio-economic connections to investigate the impact architecture has on learning environments and the opportunity technology and systems have on shaping learning environments.

learning environments of Tsako Thabo The concept is to reuse the existing school buildings to address these spatial limitations apparent in the learning environment premise and the value of space- and discussed in Chapter 3 and in doing so place-making that can contribute through improve the students' learning experiences

> The tectonic concept further explores the concept of architecture becoming instructive through integrating interaction and participation with the built environment

5.2 Response strategies

landscape.

North-West (refer to Figure 3.5).

5.3 Responding to Materiality

5.3.1 Material and Assembly

construction rely on a hands-on approach and the encouragement of local knowledge. into the existing context to identify local This allows for the craftsmanship and skills for assembly available in Mamelodi method of assembly to be derived from East illustrated in figure 5.2. the context and the 'ability to recognise the demands of context' (SACAP 2010:8) The existing condition of Tsako Thabo and visible in the completed buildings to Secondary School is illustrated in Figure include economic aspects.

entrepreneurial spatial principles as seen in complexity and layering with the new.

The aim is for the building tectonics to Figure 4.11. Observations in field research respond to contextual, environmental and study of entrepreneurial activity and climatic attributes. The investigation indicated in Chapter 4, that the context is explores this idea of response to the site, used as a design driver and the relationship location, the existing spatial restriction, and between parts is important (Pringle & Landi 2017:118), is further translated into the material and assembly. Contextual The arrangement and orientation of the familiarity is used to derive materials and classrooms in relation to the walkways are these materials were selected on the inconsistent and leave classrooms cold grounds of the contribution they can make and under-lit. Some classroom entrances to the existing site. This also promotes are at the South-East end and some in the local craftsmanship and incorporates the building into the community.

In the creation of learning environments, materiality plays an important role in the facilitation of sensory experiences. Materials and assembly are aimed at introducing complexity and layering onto The building assembly, technology, and the new architecture (entrepreneurial spatial principles). Investigation is initiated

5.3 and further illustrates the exploration of possible materials used based on the This idea further builds on identified investigation into the context, introducing





Local sourced products



Easily understood assembly



Materials and assembly derived rom the existing context



Introduce complexity into nateriality & assembly



Figure 5.2: Observed Local labour Skills (Author 2018 & 2019)

Proposed Material Palette:

Horizontal Plane

The existing roof structures consist of mono-pitch corrugated roof sheeting and on some parts pitched roofing.



Vertical Plane

Various types of wall finishes were observed within the context. In most cases, smooth face brick was used and was painted in yellow and brown. In other observed cases plastered face brick was used, also painted and exposed smooth brown-colored face brick.



Ground Plane

The floor finish for interior spaces vary from vinyl and tile work. All walkways are done in concrete and finished on edges with brickwork. Courtyard surfaces vary from brickwork, lawn and insitu concrete.



Infill

All openings between buildings are barricaded and fenced off either in brickwork or steelwork.



Natural Environment

The school is located within an identified important ridge to the community, it has little to no acknowledgment of the environment and vice versa.















5.3.2 Structure

Three interdependent substructures:

The primary structure consists of the existing stereotonic structure of the existing school fabric.



Figure 5.4: Structural Concept (Author 2019)

5.3.3 Structural Exploration and Implementation

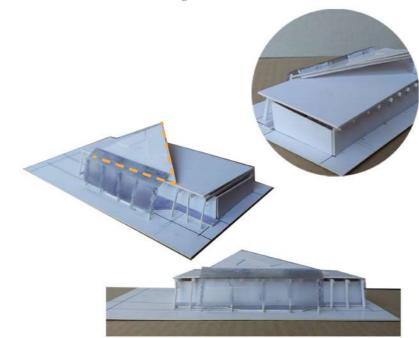
In developing this idea for the classroom to become instructive and morphing, explorations are initiated to develop the idea to re-imagine the classroom to address the shortcomings apparent.

Figure 5.5 firstly illustrates model explorations of this idea of re-using the classroom.

Figure 5.6 demonstrates how this morphology takes shape within the design intervention.

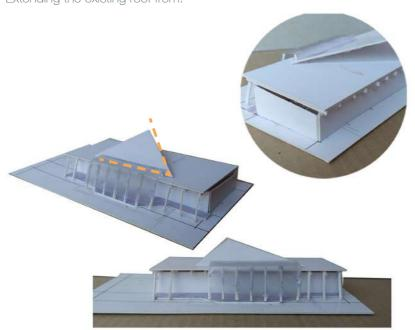


steel beam of the school buildings.



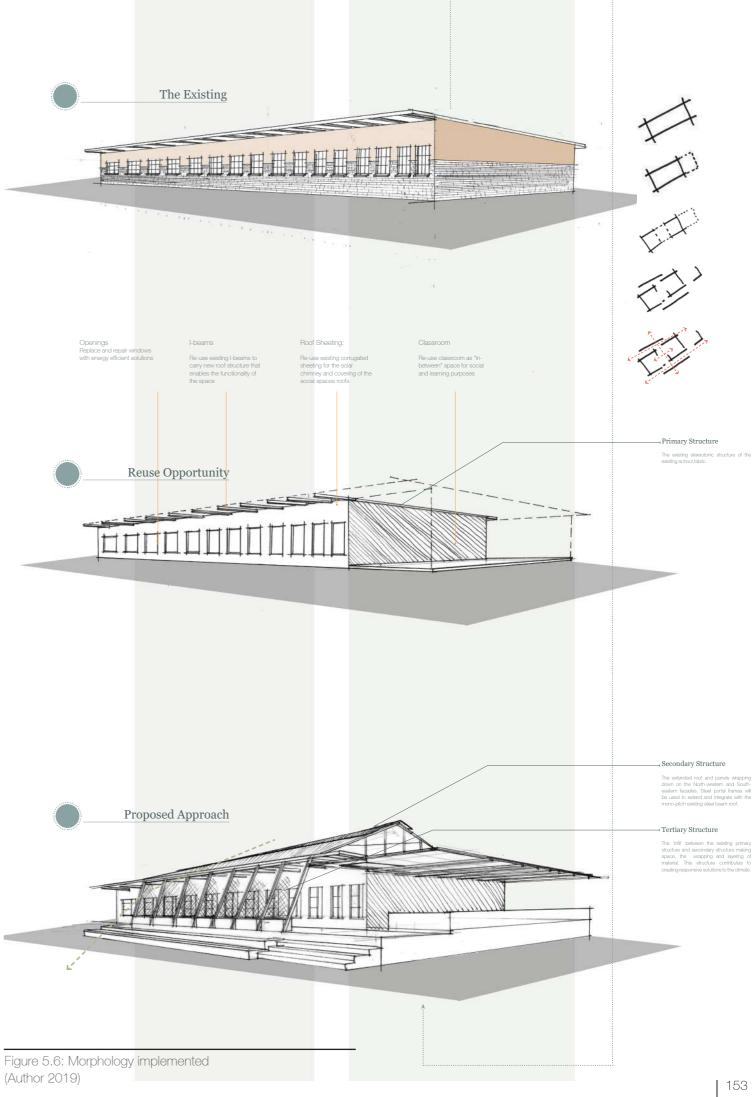
Roof Exploration 01

The intention is to attach a new roof construction to the existing roof. Extending the existing roof from.



Roof Exploration 02

Figure 5.5: Technical Exploration (Author 2019)



5.4 Technical Precedents

Structural Precedent

Parkhurst Shops

Kate Otten Architects Parkhurst, Johannesburg 2010



This project is chosen due to its response to the existing, urban dynamics, materiality, place-making and clever design. This project transforms homes on 4th Avenue in Parkhurst into businesses. Many of these converted houses are still perceived as having a closed-off relationship with the high street through their existing boundary walls and set-backs from the road (kateottenarchitects.co.za, 2010).

The project intends to create a vibrant edge by linking two suburban houses on a busy street into retail shops and encouraging a direct and open relationship with the street. The existing facades of the two converted homes have been maintained, the boundary wall was removed and a new covered walkway is introduced to create a new urban feeling to the street (kateottenarchitects.co.za, 2010).

In this project, the re-use of the existing timber trusses of the original residence in the construction of the new roof is incorporated. The roof is designed in a manner to consider the spatial experience, designing with light and responding to the existing condition.


Figure 5.7: Technical Precedents of the reuse of existing roof truss

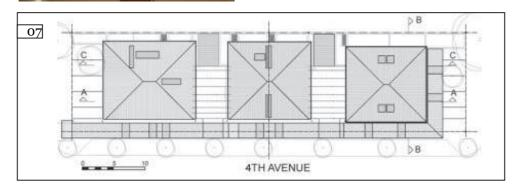
01. Reuse of existing truss
(kateottenarchitects.co.za, 2010)
02. Section through project
(kateottenarchitects.co.za, 2010)
03. Entrance of shops
(kateottenarchitects.co.za, 2010)
04. Covered walkway
(kateottenarchitects.co.za, 2010)
05. New space created in existing roof
(kateottenarchitects.co.za, 2010)
06. New space created in existing roof
(kateottenarchitects.co.za, 2010)
07. Plan of project

(kateottenarchitects.co.za, 2010)









Systematic Precedent

<u>Proposed Biodiversity Research</u> Centre

Crafford & Crafford Architects Gorongosa, Mozambique 2014



This project is chosen due to its responsiveness to its climatic condition, materials used and how it contributes to the spatial experience.

Gorongosa climatic conditions are hot and humid. In summer, the temperature seldom drops below 20 degrees Celsius at nighttime; often daytime temperatures soar above 40 degrees C. One of the biggest challenges in this project was keeping the air temperature within spaces comfortable and the only natural way of cooling down air temperature is through wind movement. The buildings were all designed to maximize natural airflow using cross ventilation and solar stack ventilation. Roof sheets are designed in such a way that they act as solar chimneys, assisting the rising hot air in escaping from the building and draws in cool air from underneath the building (Architecture without Boundaries, 2014).

Materials used within this project was chosen to be brought onto site and easily assembled between the rainy seasons (Architecture without Boundaries, 2014).

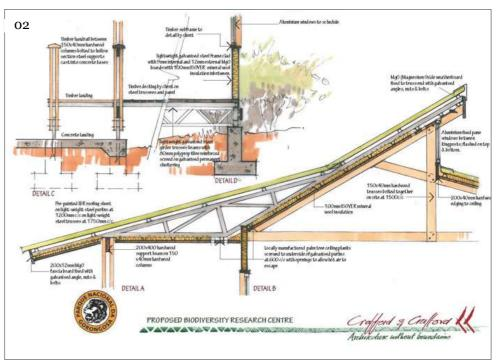
Figure 5.8: Systematic Precedent of using a solar chimney

01.Section through offices- sun and ventilation control

(Architecture without Boundaries, 2014)
02. Detailed construction section through offices (Architecture without Boundaries, 2014)
03. Floor Plan

(Architecture without Boundaries, 2014)







5.5 Environmental Response strategies:

The intention is for the building tectonics to respond to environmental strategies such as climatic attributes, natural ventilation and daylighting (Department of Education,

The investigation further explores how contextual influences such as site, climate and locality can assist in developing sitespecific solutions to improve learning environments in Tsako Thabo secondary School (Jimenez 2018:21,23; Mampane and Bouwer 2011:114; Weeks 2012:1).

5.5.1 Climatic Condition

The climatic condition of Mamelodi east informs the design response in reducing energy consumption, enhancing human comfort and providing passive design strategies that are responsive to the climatic conditions.

Mamelodi is located in zone 2 and consists of a temperate interior according to the climatic zones stipulated in the SANS 204, this region experiences hot summers with rainfall and cold to very cold dry winters (Muller et al. 2013: 140-105). The average annual temperature in the region is 18°C. The hottest months are from December to February with an average maximum temperature of 25°C. The coldest months Figure 5.10: Wind Direction with an average minimum temperature of 11°C are June and July (SA Places 2019).

Wind

This region experiences reigning winds in the summer: East-North-Easterly to East-South-Easterly with 41% of days breezy and in the winter: South-Westerly with some North-Easterly and 60% breezy days (AAL 2016).

Conclusion:

Natural ventilation is considered as one of the most fundamental low cost passive cooling strategies (Saadatjoo et al. 2016). The importance of creating responsive design contributes spatial comfort and experience in a space (Muller 2013:104). Therefore, the technical exploration

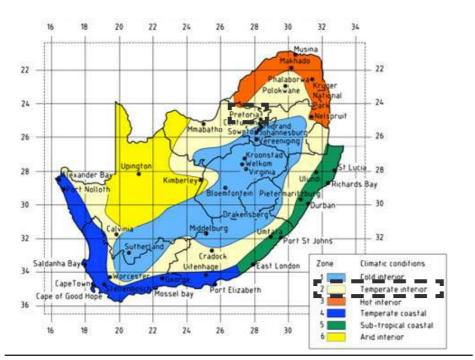
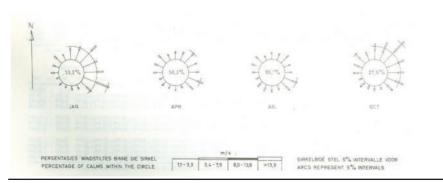


Figure 5.9: Climatic zone map (SANS 204-2, 2008)



(AAL, 2016)

examines strategies to be applied. Due to the climatic nature of Pretoria passive d. Minimise the glazing on both eastern strategies are not considered in isolation and western facades; but in assisting one another.

Passive Strategies for designing in this f. Use Cross-ventilation and passive climatic condition:

Muller (2013) suggests passive strategies and principles beneficial for a temperate g. Use convective ventilation and heat

- a. The use of Passive solar principles;
- b. The use adjustable shading elements;
- glazing for solar access in living areas;

- e. Minimise external wall area
- cooling strategies for summer
- circulation
- h. Refective insulation to keep out summer
- c. Maximise the north facing walls and i. New buildings for solar access, cooling winds and protection from cool winds.

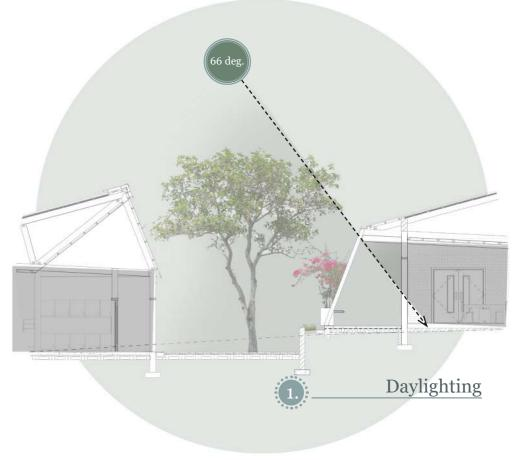
5.5.2 Daylighting

The advantages of using daylight are highlighted in numerous studies that can be summarised as: Economic and ecological, due to reduced energy consumption; Psychological, as daylight effectively stimulates the human visual and circadian systems; Well-being, as it enables occupants to fulfill two very basic human requirements namely to be able to focus on tasks and to perceive the space well, as well as experience some environmental stimulation. (Kunkel and Kontonasiou 2015:1262)

According to Boubekri (2008), in order to use daylighting successfully, the designer should maximize daylight levels inside the building but optimize the quality of the luminous environment for occupants. maximizing light levels as excessive (Author 2019) amounts of light can make the interior spaces uncomfortable for its occupants. Therefore, there should be a controlled aspect to it regarding its direction and distribution of light (Boubekri 2008).

The strategy used is to soften courtyards Daylighting Principles as principles set out in figure 5.12 to improve the conditions set out in chapter 3 and soften the courtyards. By incorporating vegetation as explored through iterations, it will assist in reducing direct glare and interior luminance (lux) on the horizontal surface and into the classroom (required Daylight factor (DF) percentage is between 2% and 5% (Hugo 2018))

Furthurmore, to reduce the potential for glare and thermal stress, the ASE values should be lowered (Van Den Wymelenberg & Mahic n.d.). The Annual Sunlight Exposure (ASE) measures the presence of sunlight using annual luminance grids. The ASE should be less than 10%. With higher levels of daylight sufficiency comes the potential for glare and solar heat gain.



However, daylighting is not only about Figure 5.11: Implementing Daylight Principles



What is Daylighting: Daylighting utilizes the distribution of natural diffused daylight throughout a building's interior to ensure acceptable levels of illumination while reducing the need of artificial lighting (Muller 2013:109).

-Glare at a minimum (required Lux)



-Keep heat gain at acceptable limits

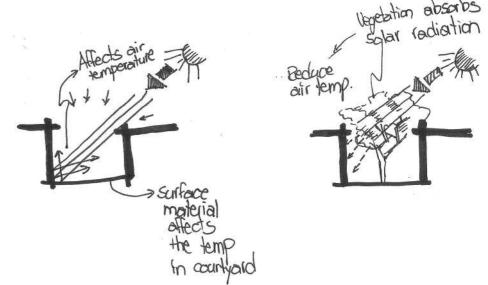


Figure 5.12: Factors Affecting Courtyards (adapted from Muller 2013:111)

5.5.3 Natural Ventilation

Two systems are used to drive one another. Natural ventilation is promoted by the courtyards, they help circulate air through the structure. (Systems adapted and derived (AAL,2016:8; Dwidart al. 2017:7-9)



How does wind pressure works:

Wind pressure, the phenomenon of hot air rising and replaced /replenished by colder air usually at a lower level than the hot air outlet Muller 2013:108).

Requirements: Well naturally ventilated spaces.

System 1

System 1 is paired with cross ventilation



Natural Ventilations System Principles

Accelerates to activate a ventilation system:



-The chimney/stack or venturi effect - hot air rises and its speed can be accelerated by narrowing the duct, and/or heating the air even further



-Wind catchers or multi-directional wind scoops placed at a height and orientation that will ensure maximal funneling of any available wind pressure into the desired





-Source of energy



-The sun directly heating objects in a

Cooling the air in enclosed spaces (Since chilled air is denser, it will tend to



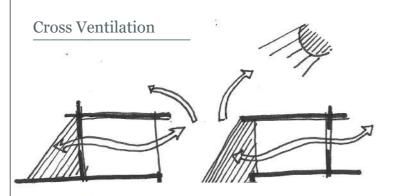
-A source of cooler air

move downwards in space)



-System by which the ambient temperature of air inside an enclosed space can be reduced.

Figure 5.13: Natural Ventilations System Principles (Icons adapted from thenounproject.com)



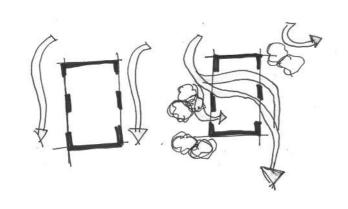


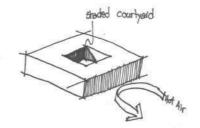
Figure 5.14: Cross ventilation (adapted from Muller 2013:111)

System 2

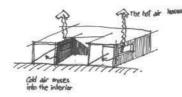


Alternative heating and cooling systems

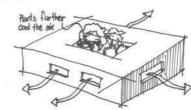
Courtyards as passive cooling strategies

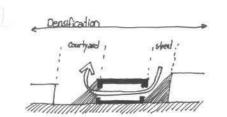


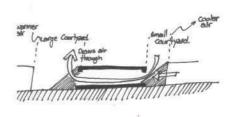
Shaded courtyards extract heat out of a structure



Vegetation





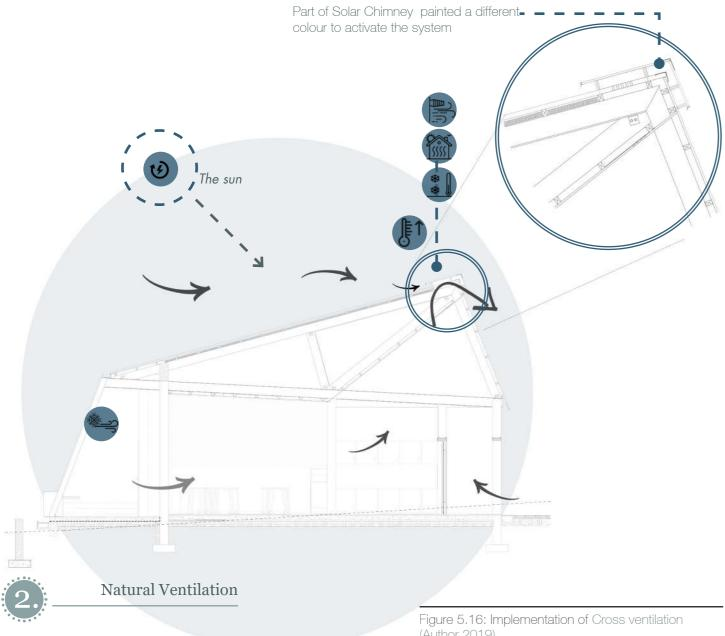


Using "warm and cool" courtyards to activate cross ventilation within spaces.

Cool courtyards is achieved through planting and the usage of water

159

Figure 5.15: Courtyards as passive cooling strategies (Adapted from Dwidar at al. 2017:7-9)



(Author 2019)

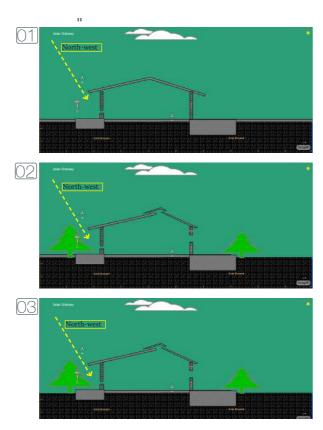
Objective: determine a ventilation strategy in accordance to principles set out.

Develop of the identified system/ requirements of a section to achieve the right air change per hour rate.


> ■ This will be achieved through a simulation tool: Energy2D is an interactive, visual multi physics simulation program that models all three modes of heat transfer conduction, convection, and radiation, and their coupling with particle dynamics.

This programme only provides a simulation to derive conclusions.

Charles Xie, Interactive Heat Transfer Simulations for Everyone, The Physics Teacher, Volume 50, Issue 4, pp. 237-240, 2012.



The required air change per hour within this space (CSIR; Nice, 2015)



2.3 How does it relate to the required fenestration? (SANS)

windows exceed required fenestiation (existing) conditions, thus alternative ventilation methods is needed. Window openings are enlarged to improve interior experience and therefore strategies are required.

- Replace existing windows with energy effectent windows ⇒ use markerial that improve indoor quality without causing over exposure is glare.

Determine the required square meters for the smallest window opening for cross ventilation and air change to take place (WHO, 2009)

A Assume Imis. ACH - 0,65 × wind speed (m/s) × smallest going area(m2) × 3600(k/h) Room Volume 149.2 = 2340 x 508 (m3) 509 = 12,35 mz.

conditions, thus alternative ventilation rethods is needed. Window pointings are enlarged to improve interior experience and therefore strategies are required. -Replace existing windows with


onergy effectent windows ⇒ Use markerial that improve indoor quality without causing over agosene is glade.

Fenestration area in accordance with SANS 10400-X4-2001

Well Floor area per classroom: 64 mz (study sogment)

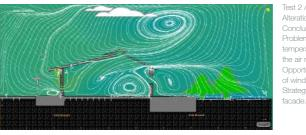
Allowable fenestration: HST XHSSM = 15% x 64m2 = 9.6 m2

Total fenestiation of a a classroom. = 16.38 +3




Alteration: Modeling the existing roof condition Conclusions:


Problem: Circulation within the structure traps the air and the North-western facade indicates a emperature increase, this will affect the temperature of the air moving into the structure. Temperature increase within the structure will create discomfort. Opportunity: The streamlines indicates wind pressure on the North-western facade and opportunity to develop a strategy that responds accordingly.



Test 2 / The Solar chimney Alteration: Modeling first attempt of Roof Type

Problem: The Northwestern facade still indicates a temperature increase affecting the temperature of the air moving into the structure. Opportunity: The streamlines indicates an increase of wind pressure and air change within the structure. Strategy can be strengthened on the north-western





Test 3 / The Solar chimney Alteration: Modeling first attempt of Roof Type and the addition of vegetation, landscaping and a heat ource in the solar chimney on the North-western facade.

Problem: Air change per hour may be to much, strategies required to control it by design

development of the solar chimney. Opportunity: The addition of vegetation proved to enhance

cooling the air within the space.

Figure 5.17: Natural Ventilation Simulation in Energy2d (Xie 2012)

5.5.4 The Landscape as Material

The surrounding context of Tsako Thabo Secondary School is considered in creating a design strategy suggested earlier in chapter4. The natural topography of the site allows for a landscape intervention to lighten the current landscape.

The natural environment has the ability to contribute to stimulating, well-being and educational environments and therefore the intention is to use the landscape as a material to become didactic and promote a softer learning environment.

The design and use of a landscape across the precinct will act as a system that responds to environmental issues on the site and assists in implementing passive ventilation strategies in the buildings explored in figure 5.12 and 5.13.

One of the prime strategies that will be implemented on the site will be the use of minimal artificial irrigation and the re-use of recycled storm-water/greywater set out in the water harvesting strategy.

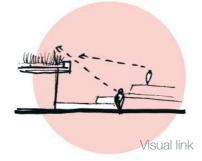
Objective: How natural environment is used as:

Cooling strategy in courtyards
Protection from the Western Sun
Improve spatial experience in teh outdoors
Being educational



Intentions:







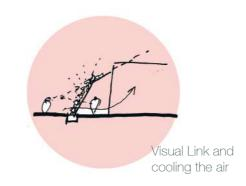




Figure 5.20: Planting Pallet

(Images sourced from SANBI.org)

163

Figure 5.18: Natural Environment as Informant (Author 2019)

The Knowledge Economy

Aristida kraussii

Scabiosa Aleoveri columbaria kunda

5.5.5 Water Strategy

The site has a steep topography causing a high amount of site run-off during rainstorms and the site is located near the Pienaars River, therefore, an environmental strategy is implemented to develop a design solution for stormwater management.

Rainwater is collected from the roofs, stormwater, site run-off and greywater. Water is treated respectively to requirements as illustrated in figure XX and stored. Water is then used for irrigation purposes of the landscape, grey water or treated by UV purification for supplying the precinct portable water. The water strategy allows for reducing the amount of water needed from the local municipal supply.

Given:

1.stormwater

2.site run-off

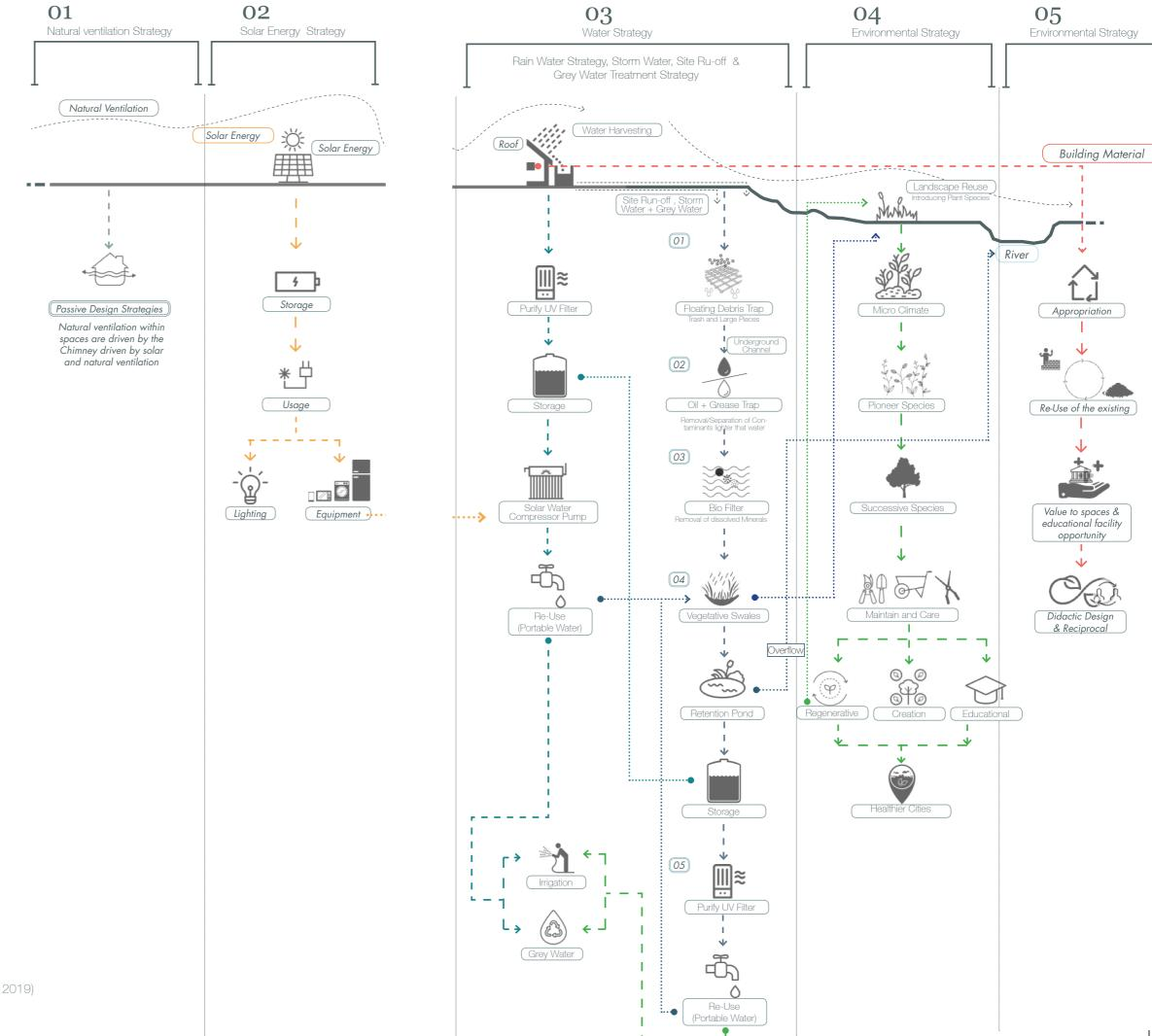
3.Grey water

Needs:

1.agriculture

2.reinvest into the context

3.re-use



165

Figure 5.21: Water Strategy (Author 2018 & 2019; Energy.gov 2019) Icons adapted from Thenounproject.com

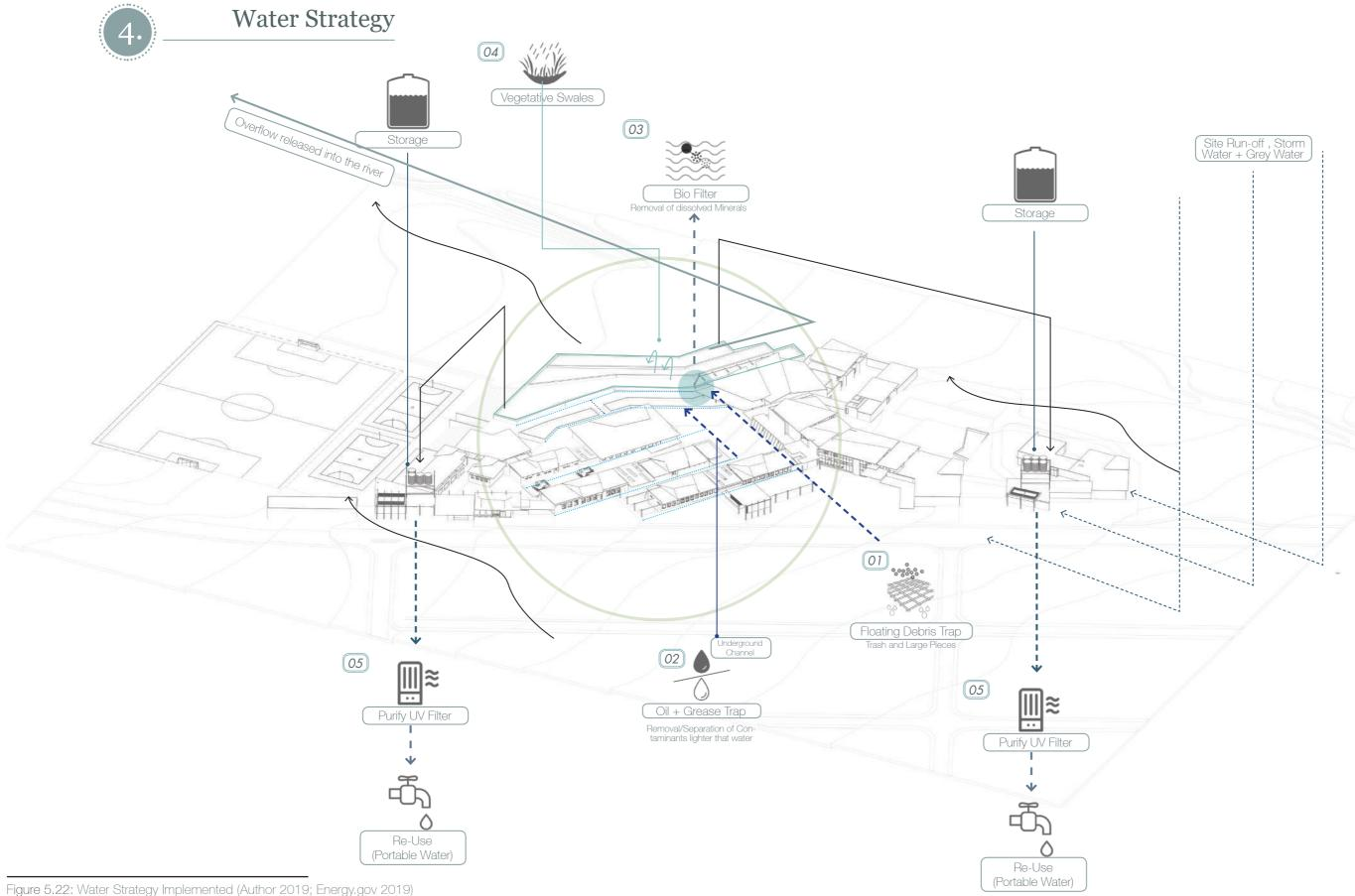


Figure 5.22: Water Strategy Implemented (Author 2019; Energy.gov 2019) Icons adapted from Thenounproject.com

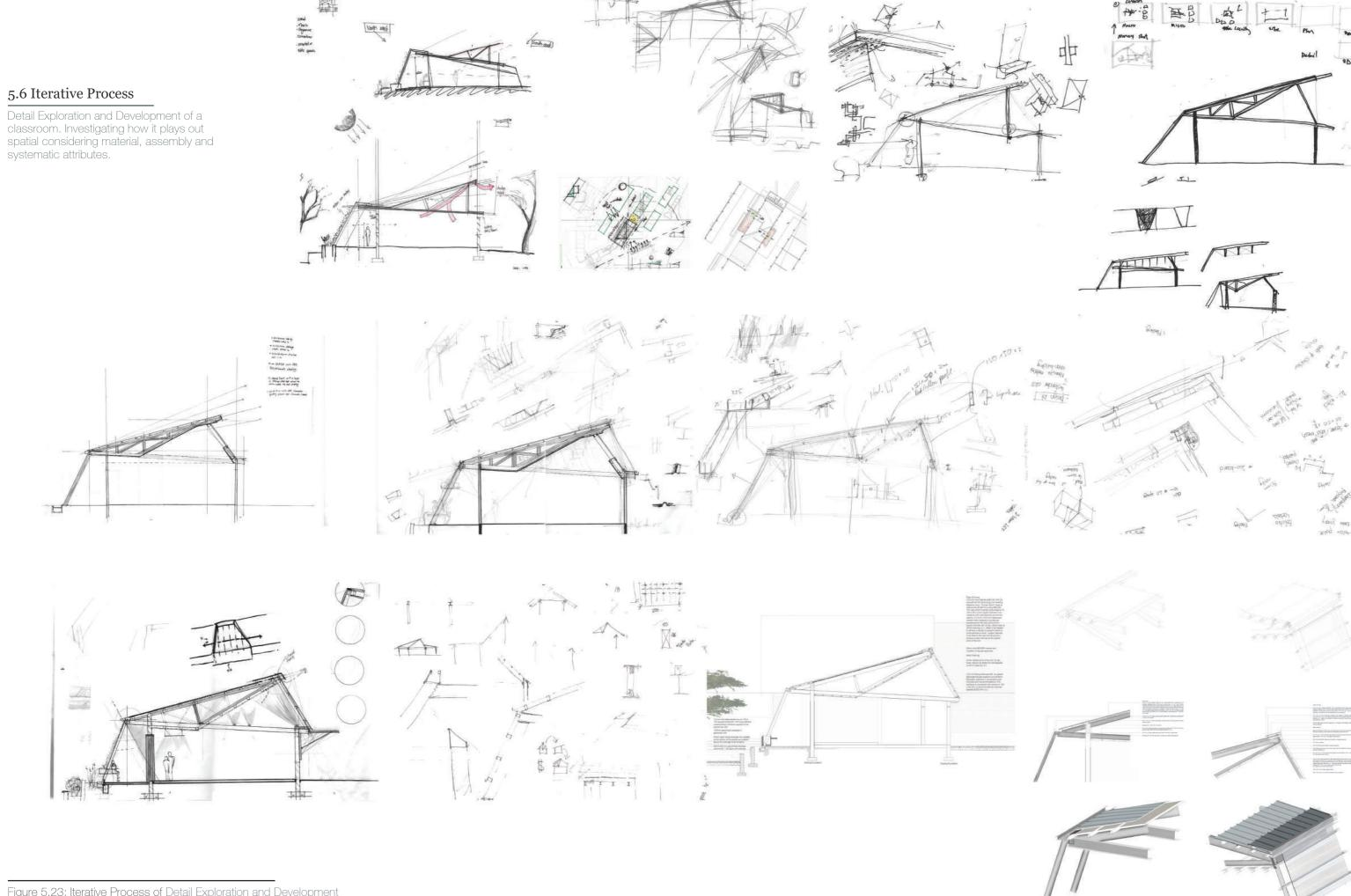
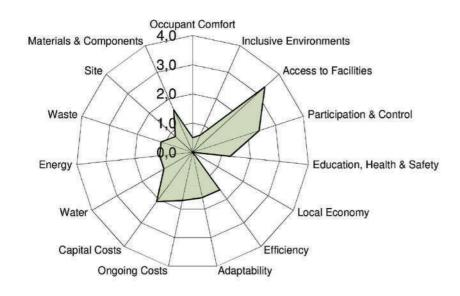


Figure 5.23: Iterative Process of Detail Exploration and Development (Author 2019)

5.7 SBAT Rating

Before Intervention

SUSTAINABLE BUILDING ASSESSMENT TOOL (SBAT- P) V1

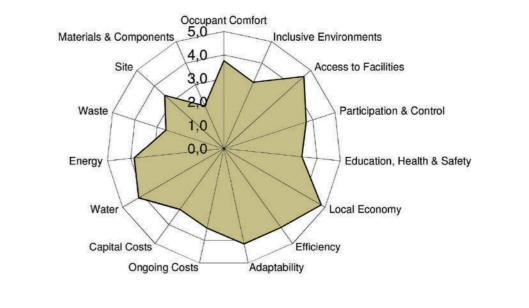


Social 1,6 Economic 1,4 Environmental 1,2 Overall 1,4

SBAT analysis before intervention

Before Intervention

SUSTAINABLE BUILDING ASSESSMENT TOOL (SBAT- P) V1



3,2

Environmental

Social 3,7 Economic 4,0 Overall 3,6

SBAT analysis after intervention

Conclusion

Conclusion

This dissertation, establishes itself within the educational and economic context, in In the creation of such a model within a School by incorporating an entrepreneurial the creation of educational pathways for secondary school, Tsako Thabo Secondary language. the youth of Mamelodi. Unemployment School, the current urban condition of is an evident consequence of the high schools need to be considered. Thus, a The power of our spatial environments, dropout levels of pupils in the South descriptive case study reflects the issues and their impact on people, is evident in African Education System, the inability Tsako Thabo Secondary School face and the research and theories discussed in to find employment and lack of work similar schools in the community, reporting this dissertation. It can therefore be said opportunities. Employment generation on issues apparent and educational shifts that the architecture has an impact on the has been identified as one of the highest that need to be considered in order for a creation of learning environment in the built priorities within South African Societies. The school to become entrepreneurial. reality is that the majority of people who are potentially economically active generate Many schools in Mamelodi face social and assist in overcoming educational their own employment, entrepreneurial physical barriers creating blockages and blockages. activity, usually in the form of 'informal affecting educational pathways of learners sector' activity.

. Spatial conditions inherent to school Answering the research question of this typologies play a role in students' inability dissertation, yes it is possible for the

environments of Tsako Thabo Secondary

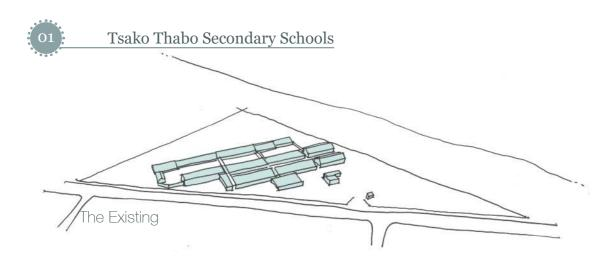
form. Therefore, architectura also has the ability to improve learning environments





7.1 Final presentation Floor plans





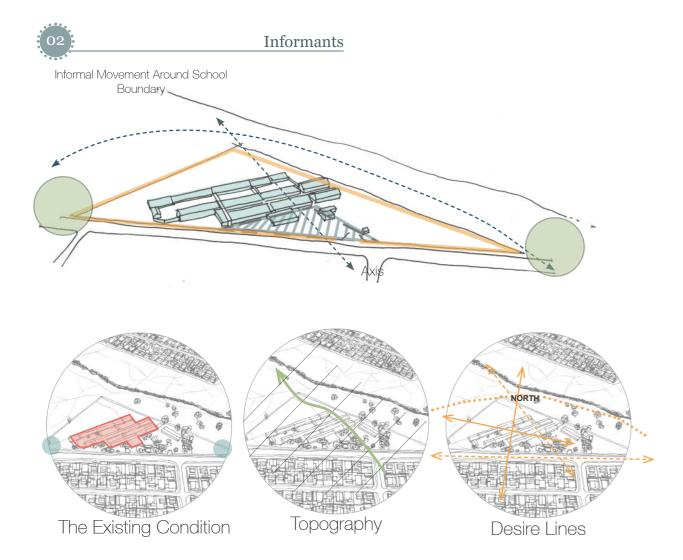
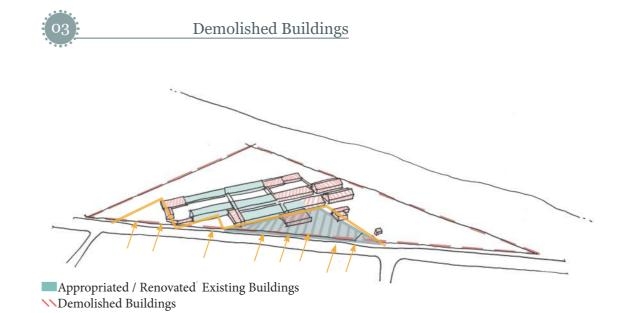




Figure 7.2: Unpacking the existing (Author 2019)



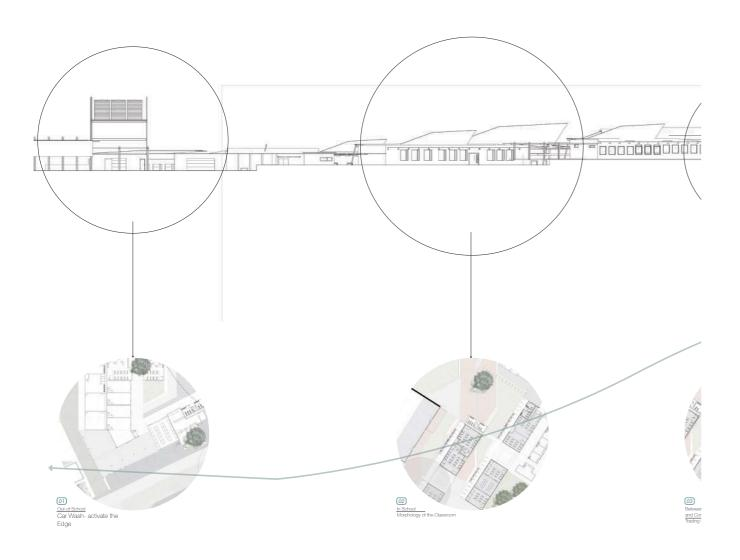


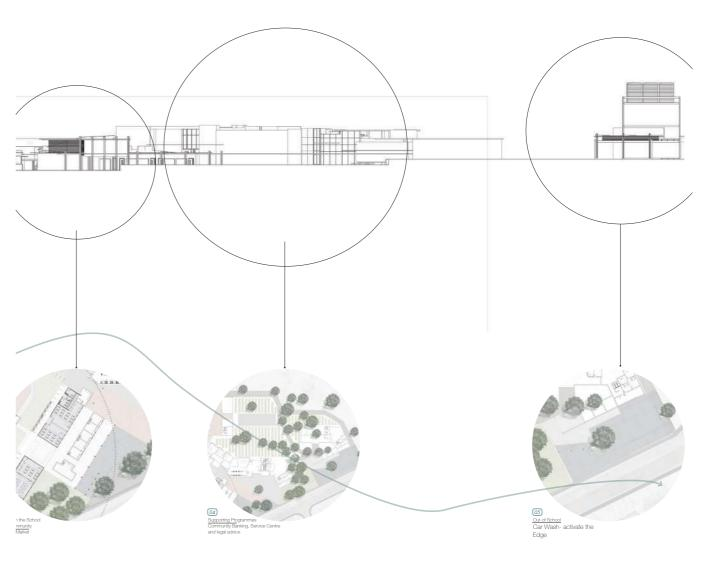




South-East Elevation

Not To Scale





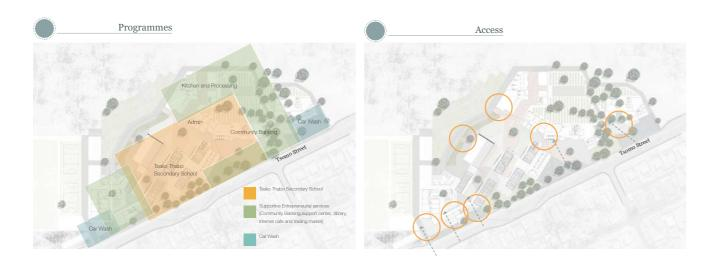








Figure 7.4: Elevation, Entrepreneurial Implementation, Programme, Access and Boundaries (Author 2019)



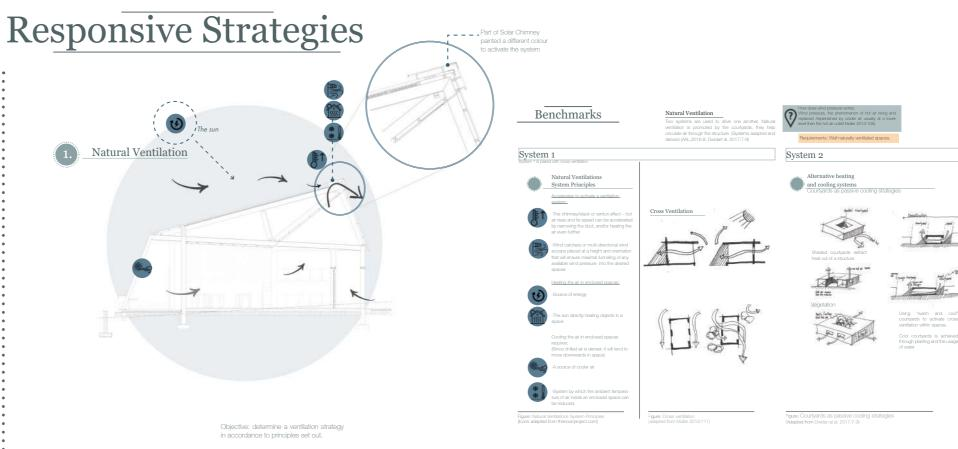
















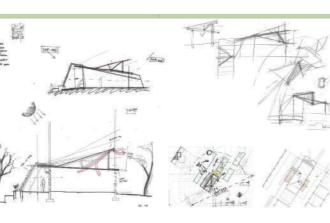


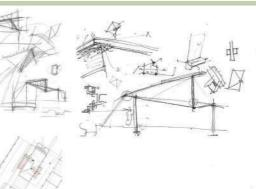


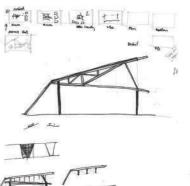









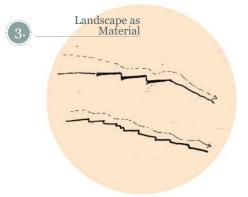






193

Responsive Strategies













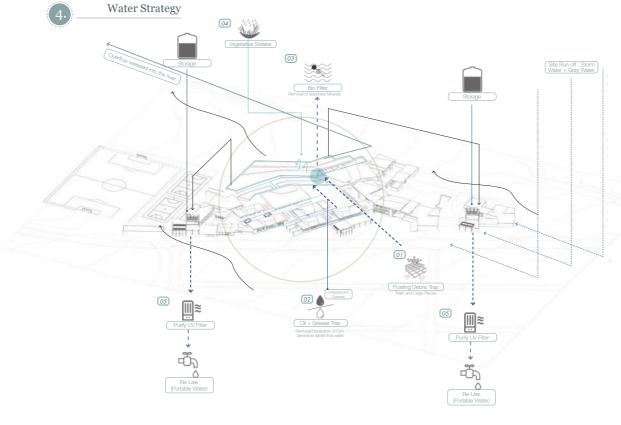


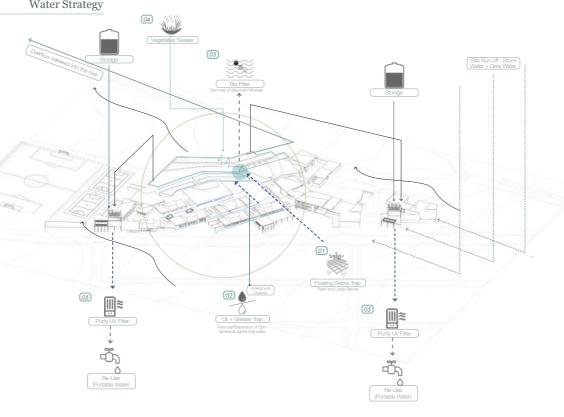
Nature Proposed Planting

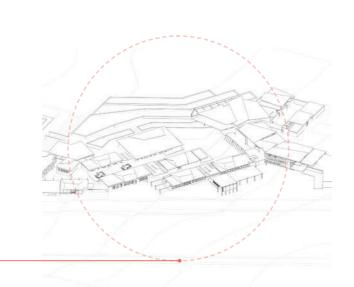


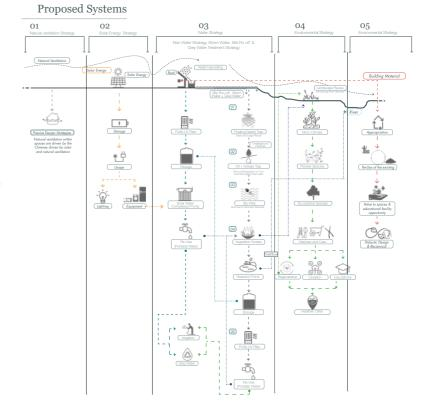


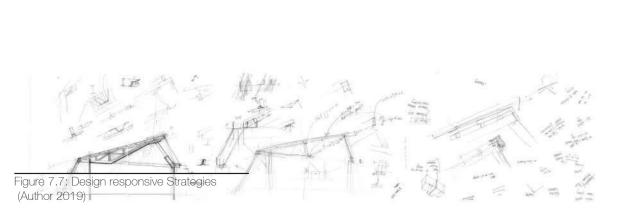


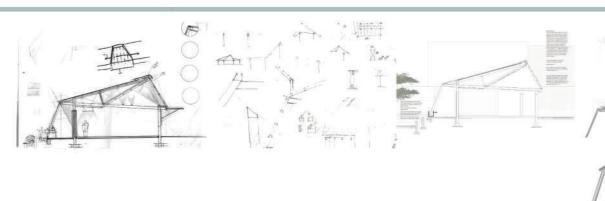




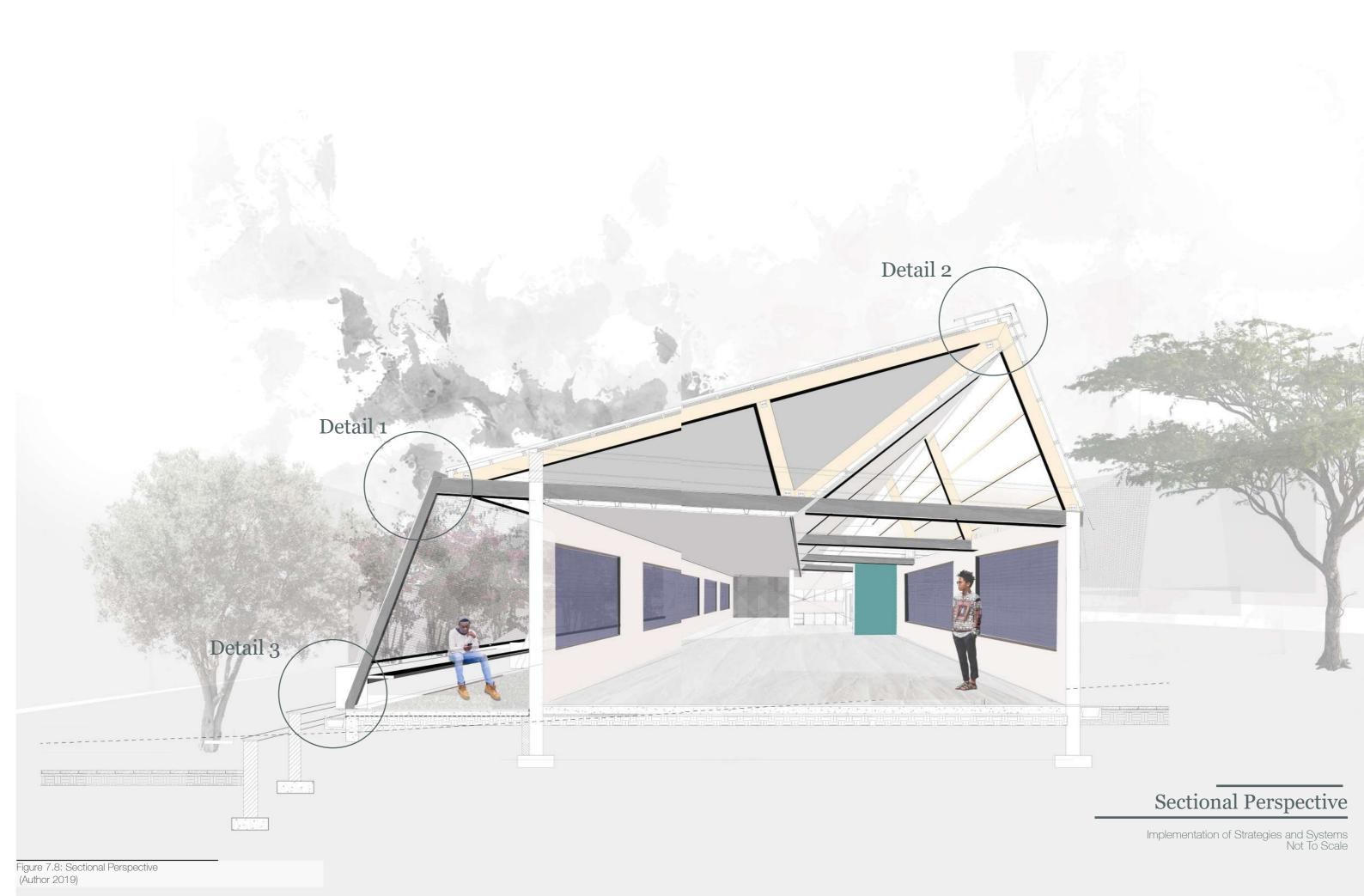


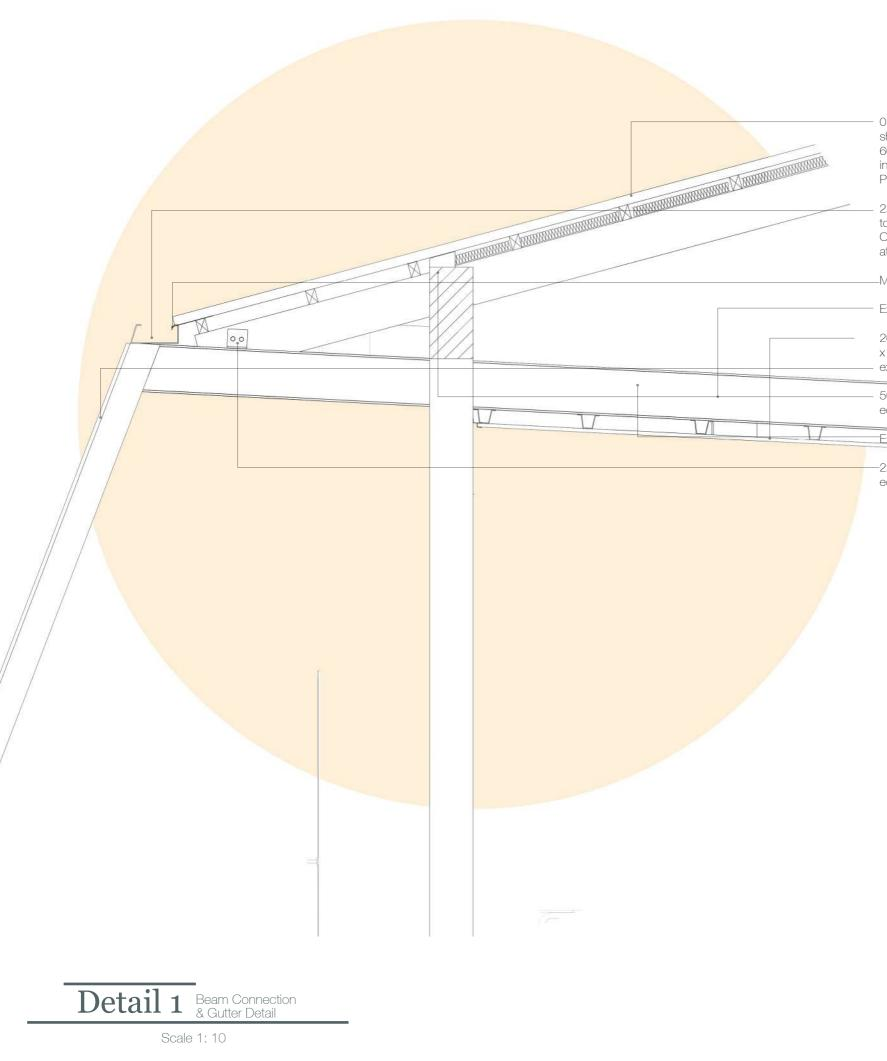












- 0,50 mm thick Safintra SAFLOK 700 Colorplus® AZ150 interlocking roof sheeting (Material colour: Rain Cloud) fixed to 50 x 75 mm SA Pine purlins at 600 c.t.c. using SAFLOK 700 clips which must be screw fixed to new purlins in accordance with manufacturers recommendations. Roof pitch 15 degrees. Purlins are fixed to 227 x 50 timber member.

 $225\times100\times20\times3$,0 custom cold-formed lipped channel used as gutter welded to 150 x 50 x 3 mm galvanised hollow square section used as downpipes. Openings to be made at 2000mm intervals to where hollow section downpipe attaches to gutter.

-Metal flashing as per roof manufacturer


Existing 254 x 146 x 37 mm I-beam

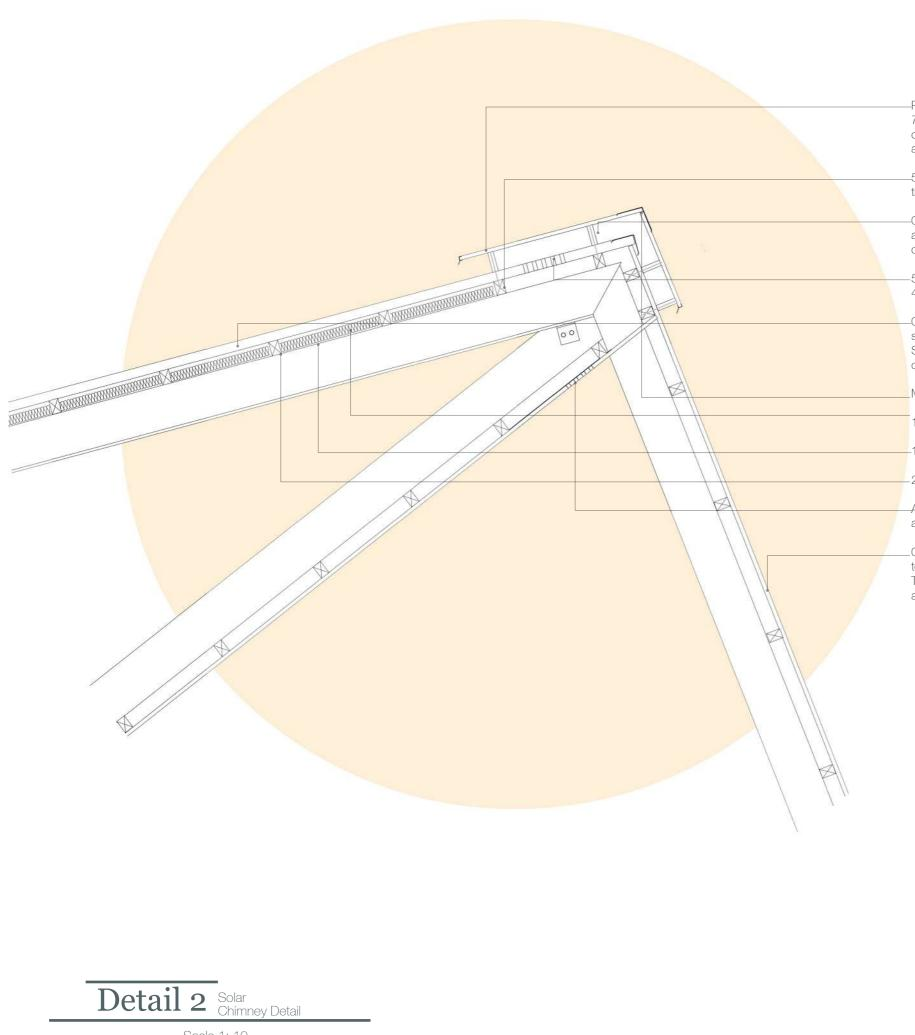
20 mm thick Lamdaboard placed or equally approved fixed to 75 x 75 x 20 x 2.0mm Zincalum light steel Top hat purlin placed at 600mm c.t.c fixed to existing I-beam.

 $50 \times 50 \times 3$ square galvanized weld mesh fixed with a $50 \times 50 \times 3$ mm galv. steel equal leg angles to $150 \times 50 \times 3$ mm hollow square section down pipe.

Existing 230 mm brick wall built to top beam and beam filling placed

 -227×50 mm timber member are bolted to a 100 x 100 xx 8 mm galv. steel equal leg angles which are welded to the existing 250 x 100 x 4 mm l-beam.





Reclaimed 0.6 mm corrugated steel roof sheet (Darrk Material colour) fixed to 75 x 100 x 3 mm circular hollow section purlin spacer with a 175 mm self drilling TEK type screw with a hex head and BAZ washer into the timber purlins at 400mm c.t.c. Layer of sheathing is spaced parallel with new roof extension.

 -50×75 mm timber purlins spaced at 600 mm c.t.c and fixed to 227 x 50 mm timber truss member.

 $-0.5 \times 0.5 \times 0.9$ mm Galvanized welded mesh or equally approved wrapped around circular hollow section purlin spacers. Mesh to be layered to achieve a density to prevent insects or small particles to enter.

-5 rows of 20 dia. drilled holes into Saflok roof sheeting at the highest point at 40mm spacing c.t.c.

-0,50 mm thick Safintra SAFLOK 700 Colorplus® AZ150 interlocking roof sheeting (Material colour: Thunder Storm) fixed to steel purlins at 600 mm using SAFLOK 700 clips which must be screw fixed to 75 x 50 x 20 x 2 mm lipped channels in accordance with manufacturers recommendations

Metal flashing as per roof manufacturers

115 mm flexible mineral/ rock-wool or equally approved

_150-micron underlay

-20 mm thick lambdaboard or equally approved attached to 75 x 50 mm purlins

-At the highest point of the roof, 20 dia. holes need to be drilled into the Isoboard at 40mm spacing c.t.c

_0.22 mm Danpal Dampalon® dry glazed lightweight facade systems connected to Dampalon subframe in accordance with manufacturer's recommendations. The subframe is connected with screws to 228 x 50 mm truss member spaced

at 600 mm c.t.c.

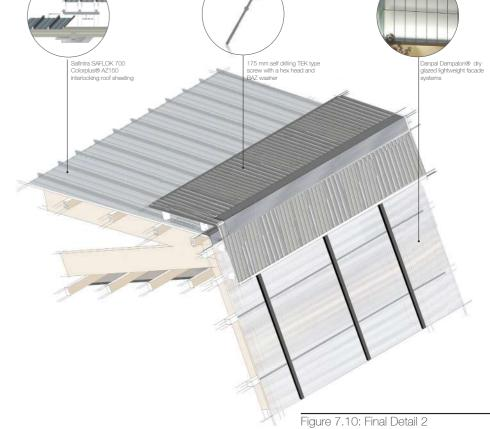
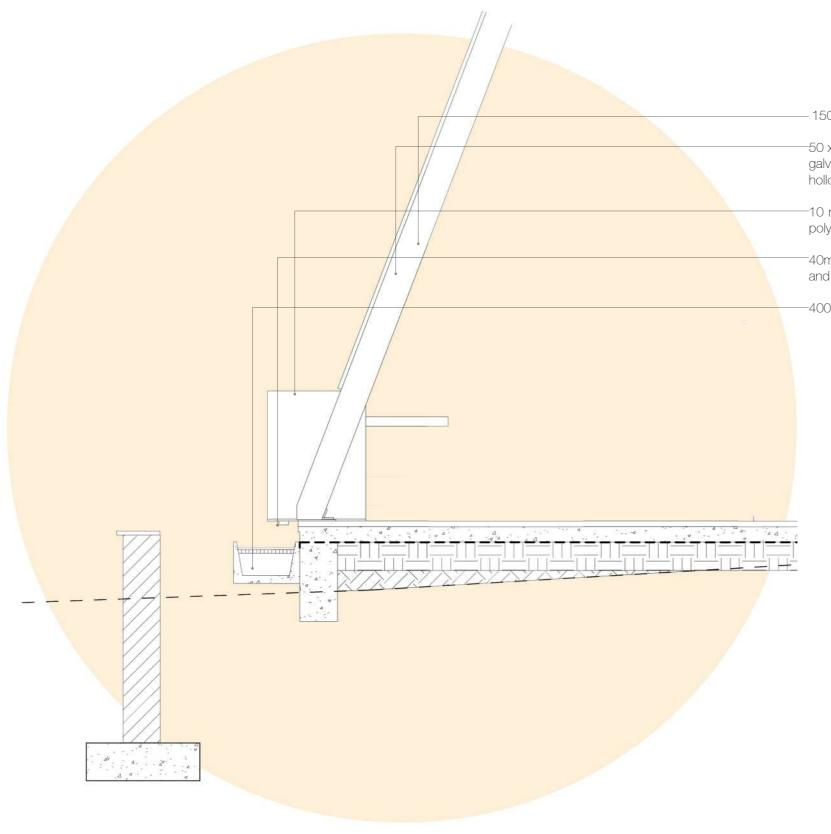


Figure 7.10: Final Detail 2 (Author 2019)



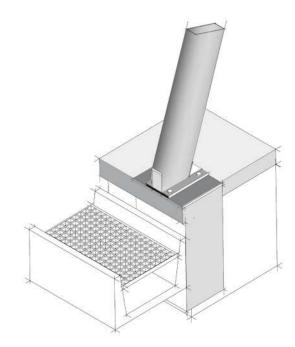
- 150 x 50 x 3 mm galvanized hollow square section used as downpipes.

 $-50 \times 50 \times 3$ square galvanized weld mesh fixed with a $50 \times 50 \times 3$ mm galv. steel equal leg angles used as skrew plate to $150 \times 50 \times 3$ mm hollow square section down pipe.

-10 mm mild steel planter box on 150 x 150 square tubing with 1mm polyurethane waterproofing membrane applied to the planter box wall

-40mm steel tubing drainage hole welded to the bottom of the planter and placed above the drainage channel below

-400 x 300 Precast concrete water channel with waterproofing



Detail 3 Downpipes Detail























































216 The Knowledge Economy

217

List of Figures

Introduction

Figure 1.1: Depicting Tsomo Street (Author 2019)

Figure 1.2: Locality of Tsako Thabo Secondary School (Author

Figure 1.3: School Learners of Tsako Thabo Secondary School. Photo by Morne du Bois (edited by Author 2019)

Educational Context

Figure 2.1: The unemployment rate among youth in relation to the education level (Sats SA 2019).

Figure 2.2: Visual illustration of the South African Education

(Adapted from Altbeker et al 2017, GCIS 2017/18, 2017, wikipedia.org 2017)

Figure 2.3: Study Focus Group (images adapted from Mamelodi Urban Vision Group Mapping (Gerber & Veldsman 2019))

Figure 2.4: Source of Income of DHET (STATS SA 2016)

Figure 2.5: Blockages restricting Educational Pathways (Author 2019)

Figure 2.6: 'deficit policy lense: rural education, opportunity and inequality' (Ebersohn 2016;2)

Figure 2.7: Precedents of entrepreneurial Learning Incorporated into secondary schools

01. Courtyard in Usasazo Secondary School (Wolff Architects 2004)

02. Traders Edge in Usasazo Secondary School (Wolff Architects 2004)

03. School under construction (Jgt.co.za 2018)

04. Image depicting first phase of school complete (Esbou.co.za 2018)

Figure 2.8: Forced Removals in Pretoria 153-1967 (Van der Waal Collection 2016)

Figure 2.9: Distribution of educational facilities across the Figure 2.29: Entrepreneurial Businesse in Mamelodi East (Author, Mamelodi Landscape (Van der Waal Collection 2016)

Figure 2.10: Forced Removals in Pretoria 153-1967 (Van der Waal Collection 2016)

Figure 2.11: Distribution of educational facilities across the Mamelodi Landscape in 1988 (Van der Waal Collection 2016)

Figure 2.12: Image adapted from Pattern Language of the condition of social infrastructure within a context (Alexander et al 1977)

Figure 2.13: Visual representation of the Mamelodi expansion. (Up Arch Hons History Mapping 2018)

Figure 2.14: "Freestanding" Concept (Author 2019)

Figure 2.15:Mamelodi Urban Vision Group Mapping (Author 2019, adapted from Gerber & Veldsman 2019)

Figure 2.16: Mamelodi Urban Vision Group Mapping (Author 2019, adapted from Gerber & Veldsman 2019)

Figure 2.17: Mamelodi Urban Vision Group Mapping (Author 2019, adapted from Gerber & Veldsman 2019)

Figure 2.18: Mamelodi Urban Vision Group Mapping (Author 2019, adapted from Gerber & Veldsman 2019)

Figure 2.19: Mamelodi Urban Vision Group Mapping (Author 2019, adapted from Gerber & Veldsman 2019)

Figure 2.20: Mamelodi Urban Vision Group Mapping (Author 2019, adapted from Gerber & Veldsman 2019)

Figure 2.21: Mamelodi Urban Vision Group Mapping (Author 2019, adapted from Gerber & Veldsman 2019)

Figure 2.22: Mamelodi Urban Vision Group Mapping (Gerber & Veldsman 2019)

Figure 2.23: Mamelodi Urban Vision Group Mapping (Author 2019, adapted from Gerber & Veldsman 2019)

Figure 2.24: Mamelodi Urban Vision Group Mapping (Author 2019, adapted from Gerber & Veldsman 2019)

Figure 2.25: Mamelodi Urban Vision Group Mapping (Author 2019, adapted from Gerber & Veldsman 2019)

Figure 2.26: Urban Vision Mapping (Author 2019, adapted from Gerber & Veldsman 2019)

Figure 2.27: Mamelodi Urban Vision Group (Author 2019, adapted from Gerber & Veldsman 2019)

Figure 2.28: Edge City (Author 2019)

Figure 2.30: Images of the of Educational Facility boundaries in Mamelodi-east (Author, 2019)

Figure 2.31: Transformation of Eveline Street (UrbanWorks & Sustainable Livelihoods Foundation, 2017: 23).

Figure 2.32: Urban Principles (Author 2019)

Figure 2.33: Mamelodi Urban Vision Group (Author 2019, adapted from Gerber & Veldsman 2019)

Figure 2.34: Mamelodi Urban Vision Group illustrations by Gerber (2019); (Edited by Author 2019 from Mamelodi Urban Vision Figure 2.51: Programmatic Requirements (Author 2019) Group (Gerber & Veldsman 2019))

Figure 2.35: Mamelodi Urban Vision Group illustrations by Gerber 03 (2019); (Edited by Author 2019 from Mamelodi Urban Vision Group (Gerber & Veldsman 2019))

Figure 2.36: Mamelodi Urban Vision Group illustrations by Gerber (2019); (Edited by Author 2019 from Mamelodi Urban Vision Group (Gerber & Veldsman 2019))

Figure 2.37: Mamelodi Urban Vision Group illustrations by Gerber (2019); (Edited by Author 2019 from Mamelodi Urban Vision Group (Gerber & Veldsman 2019))

Figure 2.38: Mamelodi Urban Vision Group illustrations by Gerber (2019); (Edited by Author 2019 from Mamelodi Urban Vision Group (Gerber & Veldsman 2019))

Figure 2.39: Conceptual illustration of Programmatic Intention (Author 2019)

Figure 2.40: Education and Entrepreneurship (Author 2019)

Figure 2.41: Study Area (Author 2019)

Figure 2.42: Natural Context (Author, 2019)

Figure 2.43: Education facilities in the study area (Author, 2019)

Figure 2.44: Adapted from van der Hoven, Konstantinou, Mlabo Nolwazi.

Up Arch Hons 2019 Nested Systems Mapping (Author 2019)

Figure 2.45: Adapted from van der Hoven, Konstantinou, Mlabo Nolwazi. Hons 2019 Nested Systems Mapping (Author 2019)

Figure 2.44: Adapted from van der Hoven, Konstantinou, Mlabo

Up Arch Hons 2019 Nested Systems Mapping (Author 2019)

Figure 2.45: Adapted from van der Hoven, Konstantinou, Mlabo Nolwazi (Hons 2019 Nested Systems Mapping (Author 2019)

Figure 2.46: Entrepreneurial Activity in Tsako Thabo Secondary. Adapted from van der Hoven, Konstantinou, Mlabo Nolwazi. Up Arch Hons 2019 Nested Systems Mapping (Author 2019)

Figure 2.46:Entrepreneurial Activity in Tsomo Street (Author 2019)

Figure 2.47:The Context

(Author 2019)

Figure 2.49: Education Ecosystem in the Context (Author 2019)

Figure 2.50: Programme Illustration (Author 2019)

Argument

Figure 3.1: Continuum of architectural thinking of educational spaces (Author, 2019)

Figure 3.2: One of the classrooms at Tsako Thabo Secondary School (Hons Mamelodi Group, 2019)

Figure 3.3: Adapted from Achi & Venter. Hons Mamelodi Group 2019 (Author, 2019)

Figure 3.4: Drawn explorations of Tsako Thabo Secondary School (Author, 2019)

Figure 3.5: Arrangement of Tsako Thabo Secondary School (Author, 2019)

Figure 3.6: Identified unsafe zones in Tsako Thabo secondary School (Adapted from Achi & Venter, 2019:28)

Figure 3.7: Identified safe zones in Tsako Thabo secondary School (Adapted from Achi & Venter, 2019:28)

Figure 3.8: Identified recreational zones in Tsako Thabo secondary School (Adapted from Achi & Venter, 2019:28)

Figure 3.8 (b): Condition of Tsako Thabo secondary School (Venter 2019)

Figure 3.9: Spatial Conclusions (Achi & Venter. 2019:34)

Figure 3.10: Spatial Issues adapted from Ras (2019.2 Q2 Mapping) (Author. 2019)

Figure 3.11: Architectural Issue (Author, 2019)

Figure 3.12: Shift in Learning environments. adapted from Hertzberger(2008:24) to authors interpretation (Author, 2019)

Figure 3.13: Issues / opportunities identified in the learning context of Tsako Thabo Secondary School (Author 2019)

Design Development

Figure 4.1:Parti diagram of scheme (Author 2019)

Figure 4.2: Site Intentions (Author 2019)

Figure 4.3: Site Intentions (Author 2019)

Figure 4.4: Conceptual Intention (Author 2019)

Figure 4.5: Expression (Author 2019)

Figure 4.6: Informants (Author 2019)

Figure 4.7: The Edge of Tsako Thabo Secondary school (Author 2019)

Figure 4.8: Relationships between nodes (Author 2019)

Figure 4.9: Visual representation of Rhizome and ANT Theory (Pringle & Landi 2017:118) (Author 2019)

Figure 4.10: Entrepreneurial study in Tsomo Street (Author, 2019)

Figure 4.11: Spatial Principles (author, 2019)

Figure 4.12: Source of income proposed for adopting a business strategy (STATS SA, 2016)

Figure 4.13: Unpacking of the buildings that are maintained (Author 2019)

Figure 4.14: Proposed business strategy (Author 2019)

05 Techne

Figure 5.1: Technical Concept (Author 2019)

Figure 5.2: Observed Local labour Skills (Author 2018 & 2019)

Figure 5.3: Existing and proposed material palette (Author 2019)

Figure 5.4: Structural Concept (Author 2019)

Figure 5.5: Technical Exploration (Author 2019)

Figure 5.6: Morphology implemented (Author 2019)

Figure 5.7: Technical Precedents of the reuse of existing roof truss

01. Reuse of existing truss (kateottenarchitects.co.za, 2010)

02. Section through project (kateottenarchitects.co.za, 2010)

03. Entrance of shops (kateottenarchitects.co.za, 2010)

04. Covered walkway (kateottenarchitects.co.za, 2010)

05. New space created in existing roof (kateottenarchitects.co.za, 2010)

06. New space created in existing roof (kateottenarchitects.co.za, 2010)

07. Plan of project (kateottenarchitects.co.za, 2010)

Figure 5.8: Systematic Precedent of

using a solar chimney

01. Section through offices- sun and ventilation control

(Architecture without Boundaries, 2014)

02. Detailed construction section through offices

(Architecture without Boundaries, 2014)

03. Floor Plan (Architecture without Boundaries, 2014)

Figure 5.9: Climatic zone map (SANS 204-2, 2008)

Figure 5.10: Wind Direction (AAL,2016)

Figure 5.11: Implementing Daylight Principles (Author 2019)

Figure 5.12: Factors Affecting Courtyards (adapted from Muller 2013:111)

Figure 5.13: Natural Ventilations System Principles (Icons adapted from the noun project.com)

Figure 5.14: Cross ventilation (adapted from Muller 2013:111)

Figure 5.15: Courtyards as passive cooling strategies (Adapted from Dwidar at al. 2017:7-9)

Figure 5.16: Implementation of Cross ventilation (Author 2019)

Figure 5.17: Natural Ventilation Simulation in Energy2d (Xie 2012)

Figure 5.18: Natural Environment as Informant (Author 2019)

Figure 5.19: Natural Environment as Informant Implemented (Author 2019)

Figure 5.20: Planting Pallet (images sourced from SANBI.org)

Figure 5.21: Water Strategy (Author 2018 & 2019; Energy.gov 2019) Icons adapted from Thenounproject.com

Figure 5.22: Water Strategy Implemented (Author 2019; Energy. gov 2019) Icons adapted from Thenounproject.com

Figure 5.23: Detail Exploration (Author 2019)

Figure 5.24: SBAT Rating (Author 2019)

06 Conclusion

Figure 6.1: Tsako Thabo Secondary School (adapted from Up Arch Hons Mamelodi Studio 2019, Sacred Space)

07 Reflection

Figure 7.1: Final Site Plan (Author 2019)

Figure 7.2: Unpacking the existing (Author 2019)

Figure 7.3: Final Floor Plan (Author 2019)

Figure 7.4: Elevation, Entrepreneurial Implementation, Programme, Access and Boundaries (Author 2019)

Figure 7.5: Final Section (Author 2019)

Figure 7.6: Design responsive Strategies (Author 2019)

Figure 7.7: Design responsive Strategies (Author 2019)

Figure 7.8: Sectional Perspective (Author 2019)

Figure 7.9: Final Detail 1 (Author 2019)

Figure 7.10: Final Detail 2 (Author 2019)

Figure 7.11: Final Detail 3 (Author 2019)

Figure 7.12: Final Entrepreneurial Connection with the Community (Author 2019)

Figure 7.13: Final Established Entrepreneurial Connection n the Edge (Author 2019)

Figure 7.14: Final Reused Classroom (Author 2019)

Figure 7.15: Final new courtyard (Author 2019)

Figure 7.16: Final Presentation (Author 2019)

Figure 7.17: Final Presentation (Author 2019)

Figure 7.18: Final Model (Author 2019)

Figure 7.19: Final Model (Author 2019)

Figure 7.20: The Support

References

ALL Lecture Notes. 2016. Passive ventilation heating and cooling, Some South African Educational Issues," South African Journal of lecture notes. AAL Third Year. University of Pretoria: Department of Education, 29(3), pp. 359–376. Architecture, delivered semester 1.

Alexander, C. 1977. A Pattern language: Towns, buildings, construction . USA: Oxford University Press.

Altbeker, A et al. 2017. No country for young people: The Dewar, D. 2000. Urbanization and Design. Cape Town: University crisis of youth unemployment and what to do about it. Youth of Cape Town. Unemployment: an agenda for action. Centre for Development and Enterprise: Published (online) August 17th, 2017.

Altbeker and Bernstein (2017) No country for young people: The Urban Forum. 25. 10.1007/s12132-013-9201-5. crisis of youth unemployment and what to do about it. Youth Unemployment: an agenda for action. Centre for Development Dudek. 2000:10. Architecture of schools: The new learning and Enterprise: Published (online) August 17th, 2017.

Achi & Venter. 2019. Mamelodi Mapping Quarter 1. RFP. Dyer, E(a). Learning in appropriate spaces. Architectureand Architectural department: unpublished.

Architecture without Boundaries. 2014. [Blog] Gorongosa Blog. Available at: https://www.gorongosa.org/blog/park-news/ architecture-without-boundaries [Accessed 3 Sep. 2019].

Barker J. 2009. "Introduction: Street Life," City and Society, 21(2), pp. 155-162. doi: 10.1111/j.1548-744X.2009.01019.x.

Bell, J., Callaghan I., Demick D. & Scharf F. 2004. & HOME MARCH 3-4, 2017 / ISTANBUL, At Istanbul -Turkey International entrepreneurial education. Journal of International Entrepreneurship, Vol 2, 109-124

Boubekri, M. 2008. Daylighting, architecture and health: Building design strategies. 1st ed. London: Architectural press, pp.111-

Bjørnholt, M. 2014. "Room for Thinking—the Spatial Dimension graph.svg [Accessed 6 Apr. 2019]. of Waldorf Education," Research on Steiner Education, 5(1), pp. 115-130.

Carmona et al. 2003, Public Places Urban Spaces, UK: Architectural Press Publications

Methods in Organizational Research. London: Sage.

CDE. 2014. Young people and opportunity in South Africa's cities, Cities of Hope. Centre for Development and Enterprise. March 2014 by The Centre for Development and Enterprise. ISBN: 978-1-920653-16-3

Planning and Design. Pretoria: Capture Press.

Department of Basic Education 2018. A ccelerated Schools 2:1, DOI: 10.1080/23311975.2015.1052034 Infrastructure Delivery Initiative. Online: https://www.education. gov.za/Programmes/ASIDI.aspx. Accessed: 10 April 2018.

De Wet, C and Wolhuter, C. 2009. "A Transitiological Study of at:

Department of water and sanitation. 2004. National water Resource Strategy: PART 7 - DISASTER MANAGEMENT. September. P109-

Du Plessis, D. 2013. A Critical Reflection on Urban Spatial Planning Practices and Outcomes in Post-Apartheid South Africa.

environment. Routledge Taylor and Francis Group. Architecture Press, London and New York.

education.org. (online). 17 April 2018.

Dyer, E(b). How might the curriculum shape spaces in schools?. Architecture and education.org. (online).17 April 2018.

Dwidar, S & Abowardah, E. (2017). Internal Courtyards One of Vocabularies of Residential Heritage Architecture and Its Importance in Building Contemporary National Identity. INTERNATIONAL ARCHITECTURE AND URBAN STUDIES CONFERENCE HOUSE

Ebersohn, L. 2016. "Enabling Spaces in Education Research: An Agenda for Impactful, Collective Evidence to Support All to Be First among Un-Equals," South African Journal of Education, 36(4).

En.wikipedia.org. 2017. NQF explanation graph.svg. [online] Available at: https://en.wikipedia.org/wiki/File:NQF_explanation_

Esbou.co.za. 2018. Eddie Stemmet Bouers - Building and Construction company based in Montagu, Western Cape, South Africa. [online] Available at: http://esbou.co.za/ [Accessed 29 Jul.

Cassell, C. and Symon, G. 2004. Essential Guide to Qualitative Energy.gov. 2019. Water-Efficient Technology Opportunity: Rainwater Harvesting Systems. [online] Available at: https://www. energy.gov/eere/femp/water-efficient-technology-opportunityrainwater-harvesting-systems [Accessed 12 Sep. 2019].

> European Commission. 2010. Europe 2020: A strategy for smart, sustainable and inclusive growth.

CSIR Building and Construction. 2000. Human Settlement, Fatima Sirelkhatim & Yagoub Gangi. 2015. Entrepreneurship education: A systematic literature review of curricula contents and teaching methods, Cogent Business & Management,

> Friedman, B. 2017. Jakes Gerwel Entrepreneurial School in Bonnievale gives hope for the future. [online] 702. Available http://www.702.co.za/articles/268685/jakes-gerwel-

entrepreneurial-school-in-bonnievale-gives-hope-for-the-future 29 Jul. 2019]. [Accessed 2 May 2019].

South Africa: GCIS. 25th edition. p1-22

Gehl, J. 2010. Cities for people. Washington, DC: Island Press. Available at: INSERT-MISSING-URL (Accessed: April 22, 2019).

Gerber & Veldsman. 2019. Mamelodi Urban Vision Group 2019 Mapping. Pretoria: Department of Architecture, University of Kerzner, E., Goodwin, S., Dykes, J., Jones, S. and Meyer, M. Pretoria.

Gerber. 2019. Mamelodi Urban Vision Group illustrations of Urban Graphics, 25(1). doi: 10.1109/TVCG.2018.2865241. Vision. Pretoria: Department of Architecture, University of Pretoria.

Greyling, L. 2007. The effective integration of entrepreneurial development into the education curriculum as potential stimulus Summer Study. Stockholm: ECEEE, p.1262. for new venture creation, dissertation,

SOUTH AFRICAN CITIZEN Education, Political Subjectivity, and Divided Societies." Citizenship Studies 14 (6): 667-80.

Harber, Parker and Maree. 2018. Taking streets seriously. GCRO Mampane, Ruth, & Bouwer, Cecilia. 2011. The influence of Research Report No 08. Gauteng: GCRO.(Published)

Heystek, J. 2006. "School Governing Bodies in South Africa," Educational Management Administration & Leadership, 34(4), pp. 473-486.

Architecture 3. Rotterdam: 010 Publishers. Hofstee

Higgins, S., Hall, E., Wall, K., Woolner, P. and McCaughey, C. 2005. The Impact of School Environments: A Literature Review, London: Design Council. 7

Social Spaces As Informative for Urban Planning and Design," Challenges of Modern Technology, 7(4), pp. 11-27. doi: 10,5604/01,3001,0010,8785

Jacobson, J. and Forsyth, A. 2008. "Seven American Tods: Good Practices for Urban Design in Transit-Oriented Development Projects," Journal of Transport and Land Use, 1(2), pp. 51–88.

Jansen, J. 2018. The future prospects of South African universities policy and funding options. Viewpoints. Centre for Development Enterprise (CDE). No 1

Jimenez, J. 2018. Opening Paths in Learning Designs, Visual arts 1st ed. Johannesburg: Architective Publications/Daniel Pinheiro. research, 44(1), pp. 21-31.

Jgt.co.za. 2018. Jakes gerwel Technical [online] Available at: https://www.jgt.co.za/?lightbox=dataltem-jihg7wyn2 [Accessed

Kotkin, J. 2016. How to Make Post-Suburbanism Work - Joel GCIS: Government Communication and Information System Kotkin. [online] Joel Kotkin. Available at: http://joelkotkin. 2017/18. Education. South Africa Yearbook (SAYB) 2017/18. com/001284-how-make-post-suburbanism-work/ [Accessed 12 Apr. 2019].

> Kate Otten Architects. 2010. high street shops. Online: http://www. kateottenarchitects.com/projects/parkhurst.html. Accessed:2 October 2019

> 2019. "A Framework for Creative Visualization-Opportunities Workshops," IEEE Transactions on Visualization and Computer

> Kunkel, S. and Kontonasiou, E. (2015). Indoor air quality, thermal comfort and daylight policies on the way to nZEB - status of selected MS and future policy recommendations. In: ECEEE

Hammett, D & Staeheli, L. 2010. "Educating the New National Ling, C; Hamilton, J and Thomas, K. 2006. What makes a city Citizen: Education Review 331 TRANSMON AND THE NEW liveable?. [online] Available at: https://www.crcresearch.org/ case-studies/case-studies-sustainable-infrastructure/land-useplanning/what-makes-a-city-liveable [Accessed 19 Feb. 2019].

> township schools on the resilience of their learners. South African Journal of Education, 31(1), 114-126. Retrieved March 04, 2019, from http://www.scielo.org.za/scielo.php?script=sci arttext&pid=S0256-01002011000100009&lng=en&tlng=en.

Maloka, E. n.d. Chapter 4: The Fruits of Freedom'. Negotiation, Hertzberger, H. 2008. S pace and Learning: Lessons in Transition and Freedom. The Department of Education. Available at: https://www.sahistory.org.za/archive/book- 6-negotiationtransition- and-freedom- chapter-4-fruits-freedom-eddy-maloka [Accessed 3 July 2019].

Maphalla, S.T.. N.d. Perceived barriers experienced by township small, micro and medium entreprise entrepreneurs in Mamelodi, University of Johannesburg: Unpublished Article. Accessed Human, S. and Puren, K. 2016. "An Exploration of Streets As on:https://www.uj.ac.za/faculties/humanities / Department- of-Social- Work /Documents/BOMaphalla%20(1)[2 July 2019]

> Mehta V. 2007. Lively streets: Determining environmental characteristics to support social behavior. Journal of Planning Education and Research 27(2): 165-187

> Muller and Toutain. 2015. The Outward Looking School and its Ecosystem. OECD Economic Studies.

> Muller, T. 2013. Climatic Zones, Architective: Building construction standards for South Africa. Architective Publications (South Africa).

> Moughtin, C. 2003. Urban design: method and techniques. 2nd edn. Oxford: Architectural Press.

Richard Pringle & Dillon Landi. 2017. Re-reading Deleuze and planning. New York: Wiley. Guattari's A Thousand Plateaus, Annals of Leisure Research. 20:1, 117-122, DOI: 10.1080/11745398.2016.1204138 Sanoff, H. 2000. Community participation methods in design and planning. New York: Wiley.

Department of Basic Education. 2011. Action Plan to 2014 -Towards the Realisation of Schooling 2025. Pretoria: Department Housing, Building and Planning. Sweden: Boverket. (May) of Basic Education.

Department of Basic Education. 2014. Delivery Agreement for Outcome 1: Improved quality of basic education. Pretoria: Department of Basic Education.

SAADATJOO, p et al. 2016. EFFECT OF COURTYARD Performance Metrics, Explained. [online] Archlighting.com. PROPORTION ON NATURAL VENTILATION EFFICIENCY. International Journal of Advances in Mechanical and Civil daylighting-performancemetrics-explained_o [Accessed 5 Sep. Engineering, Volume-3, Issue-5, Oct. Tarbiat Modares University

SACAP. 2012. Competencies for the Architectural Profession. Online: https://cdn.ymaws.com/www.sacapsa.com/resource/ collection/B3744FC2-793D-4037-AB99-DD5C8EE4F96C/ Policy_-_SACAP_Competencies_for_the_Architectural_ Profession_(Issued-_January_2012)__.pdf. Accessed: 19 July Weeks, F. H. 2012. The Quest for a Culture of Learning: A South

SACAP. 2018. Client-Professional Project Agreement for Weather. Temperature: Architectural Services. Online: https://www.sacapsa.com/ general/custom.asp?page=ProfFees. Accessed: 11 July 2018. SANS 10400 Building Regulations South Africa

SEIJO,G. 2005. Rhizomes for Understanding the Production of Independent Schools, Washington. Social Science, Organization Management Journal Emerging Scholarship. IAE, Universidad Austral, Argentina. Vol. 2, No. 3, 183-200. ISSN 1541-6518 www.omj-online.org

Sirelkhatim, F & Gangi, Y. 2015. Entrepreneurship education: A systematic literature review of curricula contents and Wolff, H&Wiehager, R., Noero Wolff Architects and Daimler Chrysler teaching methods. Cogent Business & Management, 2:1, DOI: 10.1080/23311975.2015.1052034

Stats SA. 2016. How important are student fees? Statistics South Africa. Available at: http://www.statssa.gov.za/?p=8807 [Accessed 14 Mar. 2019].

Stat SA. 2017. Statistical release P0212. [online] South Africa: Statistics South Africa, pp.p 1-11. Available at: http://www. statssa.gov.za/publications/P0212/P02122015.pdf [Accessed 11 Mar. 2019].

Stat SA. 2018. Youth Unemployment in Mamelodi. [Accessed 11 May. 2019].

Stat SA. 2019. The unemployment rate among youth in relation to the education level). http://www.statssa.gov.za/publications/ P0212/P02122015.pdf [Accessed 17 June. 2019].

Survey of Activities of Young People, 2015. 2017. Statistical release P0212. [online] South Africa: Statistics South Africa, pp.p 1-11. Available at: http://www.statssa.gov.za/publications/ P0212/P02122015.pdf [Accessed 11 Mar. 2019].

Sanoff, H. 2000. Community participation methods in design and

Smit. 2003. Confronting Fragmentation

The Swedish National Board of Housing, Building and Planning. 2017. URBAN DENSITY DONE RIGHT: Ideas on densification of cities and other communities. The Swedish National Board of

Teriman, S., Yigitcanlar, T. and Mayere, S. 2011. "Green Technologies," in Sustainable Urban Development. Information Science Reference, pp. 171-185. doi: 10.4018/978-1-60960-472-1.ch113.

Van Den Wymelenberg, K. and Mahia, A. (n.d.). Annual Daylighting Available at: https://www.archlighting.com/technology/annual-

van der Hoven, Konstantinou, Mlabo Nolwazi. Up Arch Hons 2019 Nested Systems Mapping

African Schools Perspective, South African Journal of Education, 32(1), pp. 1-14.

https://www.places.co.za/html/ temperaturegr.html

Wit R & Orvis J 2010. A 21st century imperative: A guide to becoming a school of the future. National Association of

Wolff Architects. 2004. Usasazo Secondary School - Wolff Architects. [online] Available at: https://www.wolffarchitects.co.za/ projects/all/first/ [Accessed 10 Jul. 2019].

South Africa. 2007. Heinrich wolff of noero wolff architects: daimlerchrysler award for south african architecture 2007. Köln: Seippel Verlag.

Wood. 2018. Interview with Herman Hertzberger (2017): architecture as visual and social connection, architectureandeducation.org. [Accessed 10 Jul. 2019]

Xie. 2012. Interactive Heat Transfer Simulations for Everyone, The Physics Teacher, Volume 50, Issue 4, pp. 237-240.

YB | YehBaby Digital Creatives. (2018). Entrepreneur success story: a community inspired to build miracle school. [online] Available at: https://www.yehbaby.co.za/entrepreneur-successstory-how-local-business-people-inspired-a-community-to-buildmiracle-school/ [Accessed 6 May 2019].

229

Appendices



Faculty of Engineering, Built Environment and Information Technology

Fakulteit Ingenieurswese, Bou-omgewing en Inligtingtegnologie / Lefapha la Boetšenere, Tikologo ya Kago le Theknolotši ya Tshedimošo

Reference number: EBIT/E11/2019 25 April 2019

Prof A Barker, Mr JN Prinsloo & Ms C Karusseit Department Architecture University of Pretoria Pretoria 0028

Dear All

FACULTY COMMITTEE FOR RESEARCH ETHICS AND INTEGRITY

Your recent application to the EBIT Research Ethics Committee refers.

Approval is granted for the application with reference number that appears above.

- 1. This means that the research project entitled "Masters professional dissertation in architecture, landscape architecture and interior architecture" has been approved as submitted. It is important to note what approval implies. This is expanded on in the points that follow.
- 2. This approval does not imply that the researcher, student or lecturer is relieved of any accountability in terms of the Code of Ethics for Scholarly Activities of the University of Pretoria, or the Policy and Procedures for Responsible Research of the University of Pretoria. These documents are available on the website of the EBIT Research Ethics Committee.
- 3. If action is taken beyond the approved application, approval is withdrawn automatically.
- According to the regulations, any relevant problem arising from the study or research methodology as well as any amendments or changes, must be brought to the attention of the EBIT Research Ethics Office.
- The Committee must be notified on completion of the project.

The Committee wishes you every success with the research project.

Prof JJ Hanekom

Chair: Faculty Committee for Research Ethics and Integrity
FACULTY OF ENGINEERING, BUILT ENVIRONMENT AND INFORMATION TECHNOLOGY



Faculty of Engineering, Built Environment and Information Technology

Fakulteit Ingenieurswese, Bou-omgewing en Inligtingtegnologie / Lefapha la Boetšenere, Tikologo ya Kago le Theknolotši ya Tshedimošo

2 May 2019

TO WHOM IT MAY CONCERN

I hereby provide Simoni Veldsman (Student No 14207266), student of the Department of Architecture under the supervision of Dr C Combrinck, permission to include UP personnel and/students as participants in the study: the Knowledge Economy.

I also give consent that the student can partake in the fieldwork component of this research.

I understand that participation will we voluntary and consent will be obtained from all participants and potential interviewees. Participants and interviews will remain anonymous but their words might be quoted in academic or practice related publications.

Yours sincerely

A\
Prof BTJ Maharaj

MIL

Dean: Faculty of Engineering, Built Environment and Information Technology, and

Chair: CEFIM Advisory Board e-mail: Sunil.Maharaj@up.ac.za

Room 7-11.1, Level 7, Engineering 1 University of Pretoria, Private Bag X20 Hatfield 0028, South Africa Tel +27 (0)12 420 4636/5318 Email dean@eng.up.ac.za www.up.ac.za

Fakulteit Ingenieurswese, Bou-omgewing en Inligtingtegnologie Departement Elektriese, Elektroniese en Rekenaar Ingenieurswese Lefapha la Boetšenere, Tikologo ya Kago le Theknolotši ya Tshedimošo

Kgoro ya Boentšenere bja Mohlagase, Elektroniki le Khomphutha



Simoni Veldsman

The Knowledge **Economy**

How can the entrepreneurial Knowledge Economy contribute to space and place-making within a high school in Mamelodi-east.




Fig. 01. Above; The Knowledge economy (Author 2019)

Introduction

Within the Knowledge Economy, higher education is regarded as a knowledge industry that produces a knowledge foundation and employees by reinforcing the capacity to learn and develop competent employees within the workforce (Jimenez 2018:22,23). In South Africa, there currently exists a failure to foster these skills and a culture of learning which in turn leaves learners vulnerable, manifesting in the "South African Skill Paradox" (Weeks 2012:1). Unemployment is an evident consequence of the high dropout levels of pupils in the South African Education System, the inability to find employment and lack of work opportunities (CDE, 2014:4).

Mamelodi, a South African township to the Northeast of Pretoria, is one such instance where, despite the number of schools in the area, a high level of unemployment has been recorded (StatSA, 2018). Typically, schools in this township were constructed as part of stateprovided infrastructure both under the apartheid regime as well as in the postdemocratic era. Schools were used to implement divisions within society and to propagate beliefs in apartheid education (SA

divided into four racial groups to implement segregation, evidence of actions taken pre-1994 is recognised in the Bantu Education Act 47 of 1953 and the educational legislation of the 1960s (de Wet & Wolhuter 2009:365). The state was assigned the responsibility for organising school education departments education allocated to administer and regulate curriculum development, infrastructure and protocols for each ethnic and racial group separately.

Currently, the South African education system is governed by two national departments, namely the Department of Basic Education (DBE) the Department of Higher Education and Training (DHET). Each of the nine provinces in South Africa has its own education departments that are responsible for implementing the policies of the national department, as well as dealing with local issues (South African Yearbook 2017/2018:2).

Tsako Thabo High School is situated next to the Pienaar River that divides Mamelodi into east and west. Tsomo Street provides access to the school on the Southeastern end. The site is surrounded by zoned public History Online). Schools were open space, governmentowned land, on the northern and western sides. The architectural typology found at Tsako Thabo Secondary School subscribes to the idea of the 'Modern Classroom' suggested by Dudek (2000:10) and is reminiscent of a school typology investigated in this study (see Chapter?) and applied across the country, that affects the development of schools.

Literature studies reviewing factors impacting schools and learning environment suggests that the physical environment contributes to the ability of students to learn (Higgins et al, 2005:7). This suggests that some of the problems associated with the current culture of learning and eventual employment or entrepreneurial success may be related to the spatial typology inherited from the legacy of apartheid which has been extended throughout Mamelodi context.

In this study, the research aims to offer a perspective on how architecture may either contribute positively to a culture of learning negatively undermine the ability of learners to acquire the skills necessary employment entrepreneurial education.

The study will then identify the barriers perceived and experienced by learners by using Tsako Thabo Secondary School as a case study to reflect issues apparent in the schools located within the study area of Mamelodi east. settings"

Statement

Spatial conditions inherent to school typologies in South Africa play a role in students' inability to complete their educational pathways (Jimenez 2018:24). The learning landscapes' physical environment contributes to the role of disjunction and spatial legacy occurring in higher education institutions as well as in social problems within the community. Numerous South African schools reflect multifaceted socio-educational problems due to this spatial dysfunction that exists that in turn affected their culture of teaching and learning (Week, 2012:4). The schooling context is shaped by social and spatial patterns that affect the way learners relate to the school and their education, and the values they learn from the world they experience around them (Hammett & Staeheli, 2013:318). When disparity is characterised within society, individuals and communities marginalised 2016:2). (Ebersohn,

Site Selection

Tsako Thabo Secondary School has been chosen as the site for an architectural intervention. It forms part of the learning collaborative of the University of Pretoria's Architectural Department in Mamelodi, investigating "Education in township communities" and creating "strategies for ensuring the long-term success of learners in township (Mamelodi

Collaborative: 2017).

Within this collaborative, the Tsako Thabo Secondary school has a relationship with the University of Pretoria's Mamelodi Campus making this school accessible and valuable to investigate the importance of education within а community as Mamelodi-east. such Secondly, the Department of Architecture Honours group (4th-year students) of 2019 was involved with the school in collaborative mapping in and around Tsako Thabo High School.

History of Tsako Thabo Secondary School

Tsako Thabo Secondary School was originally known as Junior Secondary 3, and part of Mamelodi Junior Secondary School in Mamelodi West. It moved to its current location in 1979. It was known for its excellence in music and sports. Prior to 1994, Woodwork, Sewing and Home Economics were the main subjects taught. The Deputy Principal, also a former student explained that schools back then were built to train and not to educate and attributes the barrackslike feel of the school to apartheid. It was originally open (not fenced off), but over time, due to fear of crime, it gradually fortified itself further. However, this has not solved the security problem (Venter & Achi 2019).



Unemployment

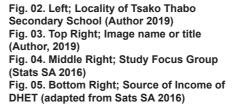
South Africa faces a huge unemployment problem (Weeks 2012:2) which pressing socio-economic crisis (Altbeker & Bernstein 2017:i). Yet businesses and industry are confronted significant skills shortages where people have an abundance of knowledge, experience, and skills finding themselves in a 'skills paradox', with no opportunity to find employment with those skills.

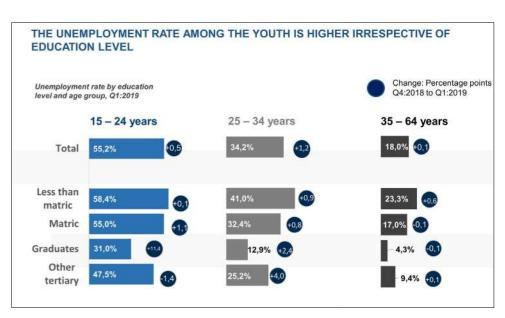
The age group between 15-24 years is the most vulnerable in the South

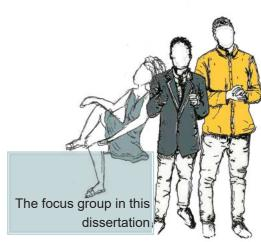
African labour market as The their unemployment rate was **Education System** 55,2% in the first quarter of 2019 (Stat SA, 2019), currently poses as the most resulting in the inability to system. The produce the required growth system is governed by or employment within South Africa's economic strategy (Altbeker & Bernstein 2017:i). Furthermore, nearly 40% of young people (aged Education and Training between 15 and 34 years) are not participating in further responsible for primary basic education, employment, or training (Altbeker & Bernstein 2017:1). Figure 04 illustrates training (GCIS 2017/18:2). In how the unemployment rate the 1996 Bill of Rights of the among youth is still high Constitution of the Republic regardless of the education of South Africa, point 29

South African

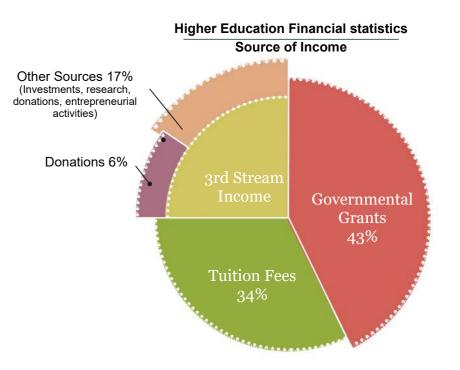
Figure 06 illustrates the South African education education two national departments, namely the Department of Basic Education (DBE) and the Department of Higher (DHET). The DBE is education and the DHET for tertiary education and level (Stat SA, Q1 2019). declares basic education as an inalienable basic human







The Learner/ The Student/ The Entrepreneur



right for all South Africans from grade R to grade 9 (South African Yearbook 2017/2018:2). The educational pathway for higher education from grade 9 onwards becomes limited, optional and restricted.

Focus Group:

The learners of higher education institutions will be the focus group in this study due to the role knowledge plays in employment and learners being equipped for employment. From 'grade 9' learners are provided with various options to continue their studies from secondary school to higher education. These options are varied from continuing with schooling until matric, leaving school or going back into schooling at universities, technical and vocational education and training colleges, artisan training colleges, or community education and training colleges.

Funding the DHET

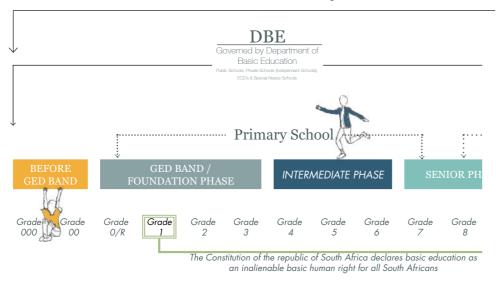
Afurther investigation reveals how tertiary education in South Africa is financially driven. According to the latest financial data from Statistics South Africa's higher education institutions report (Stat SA,2016), higher education institutions depend mostly on government grants to be able to function, secondly on tuition fees, finally on the third stream of income through donations and investments. the dependence makes Governmental input clear.

Education Paradox

Obtaining a higher education qualification is among the most reliable paths to employment in South Africa (Altbeker & Bernstein 2017:22). Higher education branches, such as universities, further education, and training, as well as adult education and training, are the primary engine for the production of higher-level skills and talent for economic growth, technological innovation, societal leadership and the 'in-between' phase for work preparation (Jansen 2018:1). There is a perception that most who enter the system prefer a university degree to a technical and vocational qualification (Jansen 2018:4).

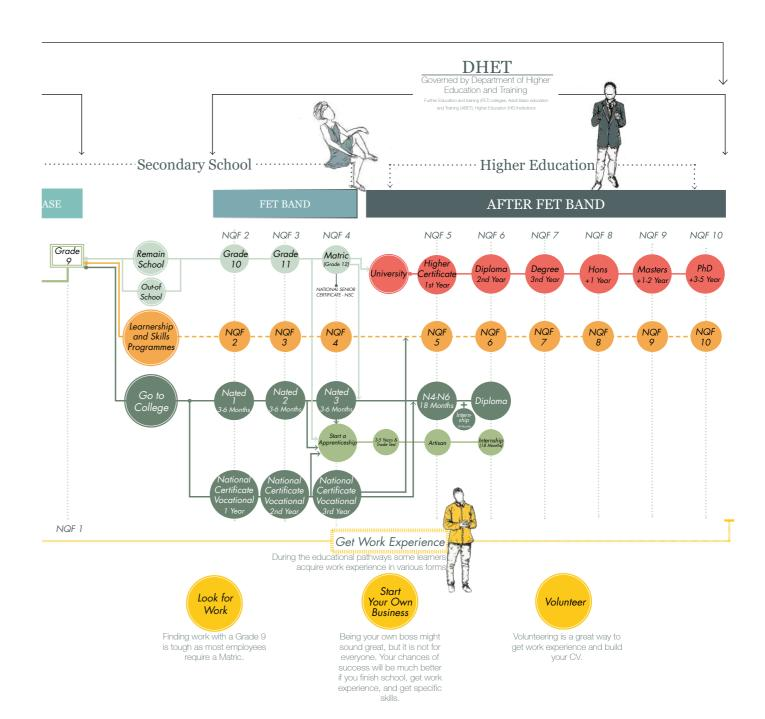
The Knowledge Economy: Skills, Employment and Entrepreneurship Wit and Orvis (2010:6) suggest that

The South African Education System



key:
GET- General Education and Training
DBE- Department of Basic Education
DHET- Department of Higher Education and Training
FET- Further Education and Training
Line Key:
Possible Route, but Unlikely
Most Likely Route

Fig. 06. Above; Visual illustration of the South African Education System (Adapted from Altbeker et al 2017, GCIS 2017/18 2017, wikipedia.org 2017)



learners require new skills for tertiary which is an intervention to make education and careers to keep up with the rapid changes that occur in a Knowledge Economy. Employment generation has been identified as one of the highest priorities within South African society (CDE 2017:1).

The Knowledge Economy relies and recognises intellectual assets (human capital) as a key factor in economic growth (Powell & Snellman 2004:199; Weeks 2012:2) and with inadequate skills makes it difficult for the economy to function effectively (Weeks 2012:2).

The reality is that the majority of people who are potentially economically active in South Africa generate their own employment, entrepreneurial business or activity, usually in the form of 'informal sector' activity (CSIR 2005:10). Being entrepreneurial has been a catalyst in the growth and development of strong economies (Greyling 2007:14). This contributes in terms of job creation, employment and income that can be accredited to entrepreneurial businesses (Belle et al 2004:1).

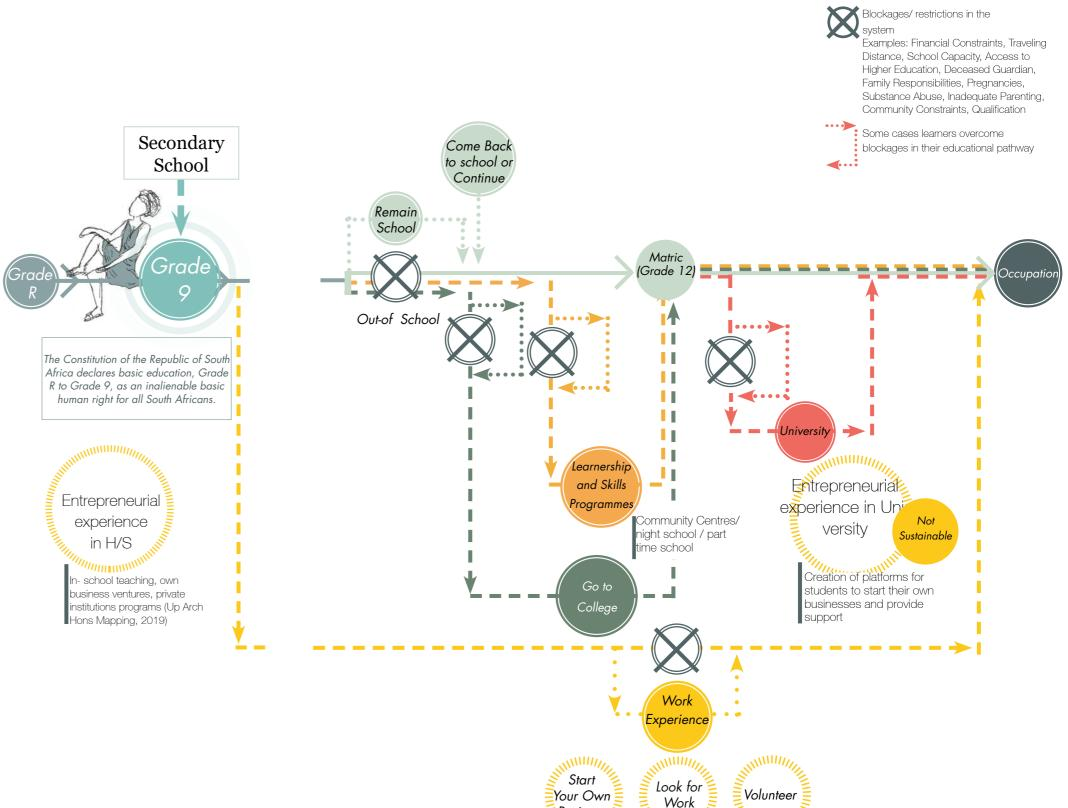
DHET established 'Entrepreneurship Development in Higher Education' (EDHE) within the University branch of higher education,

entrepreneurial education and training accessible for students, equipping them to successfully participate in the economy upon graduation, regardless of whether they are employed or not (EDHE 2019).

Despite the mentioned initiative in higher education, entrepreneurial learning is excluded from all other higher education branches and models previously illustrated in figure 07 such as training centers and colleges where facilities, learners, and economic growth can benefit from entrepreneurial learning within their own communities. It creates a limitation in the economic processes for higher education models to produce relevant skills for careers and what is required in the economy of South Africa.

General Issue

There exists an overall systemic disjointedness between education economic processes that leaves educational systems unresponsive or unsupportive of the relationship with the economic systems apparent in South African society. Unemployment is an evident consequence of this disjointedness between system and process.



Business

Key:

the system

Entrepreneurial Limitations in

Fig. 07. Above; Blockages restricting **Educational Pathways (Author 2019)**

Risk factors as

barriers to education

Social origin of risk:

- In the school-community:
- · exposure to conflict, insecurity, crime
- · lack of, distance to, and barriers to access limited services (health, welfare, transport)
- · lack of school-community participation
- high poverty neighbourhood / village

In the kinship system:

- low levels of parental education
- low household income generating based on parental occupation
- high intergenerational poverty

Individual level (student, teacher, family of origin):

- higher risk for females
- orphanhood as risk
- higher risk of individual with a disability
- negative affect (emotions)
- negative temperament
- low individual self-esteem

Fig. 08. Left; 'deficit policy lense: rural education, opportunity and inequality' (Ebersohn, 2016;2)

Inequality High

Opportunity

Low

Barriers to Education

Barriers affecting and preventing education: Apart from limitations in creating

platforms to enhance the entrepreneurial activity, the education system in South Africa is challenged by many social issues. Emerging economies are regularly exposed to crime and conflict and aggravated by an at-risk social context and social origins (Ebersohn 2016:2). Many students withdraw from schooling (Muller and Toutain, 2015). Factors impacting this withdrawal from the educational pathways range from domestic factors such as substance abuse to systemic factors such as school capacities (CDE 2017:2; Ebersohn, 2016:2; Hammett & Staeheli 2013:323; Weeks 2012:3). Figure 07 illustrates the effect such barriers of education have on educational pathways.

Social barriers affecting educational blockages

Ebersohn (2016:2) provides a risk lens in education research depicting that inadequate opportunity is associated with socially-generated risk factors that impact educational pathways. Figure 08 represents a 'deficit policy lense on rural education, opportunity, and inequality' demonstrating risk factors as barriers in educational pathways.

(Ebersohn, 2016: 2)

Given the above study, issues persist in educational systems that cause these barriers in education, the ability for students to complete their education or come back into learning and the limited entrepreneurial provision made by the

Entrepreneurial Education-an outward-looking school

Thevalueofincorporatingentrepreneurial education into higher education models can assist in developing skills and knowledge to equip people with skills to start-up, organisation and manage their own enterprises (Paltasingh 2012:233). Entrepreneurship Education (EE) is considered as one of the fastestgrowing fields of education globally; it is an indication of the importance of entrepreneurship for the economy of any society (Muller and Toutain 2015:6; Sirelkhatim & Gangi 2015). The possibility exists within the higher education system to develop the necessary knowledge, experience, and skills needed to address the challenges of unemployment to create employment opportunities for people to manufacture, trade and provide services (CSIR 2015: 10). Entrepreneurship Education also invites a wide spectrum of actors around South Africa, it is characterised from within and outside schools to by high levels of unemployment build entrepreneurship as well as and

broadening perspectives on finding creative and new ways of teaching and learning (European Commission 2010; Muller and Toutain 2015).

The intention is, therefore, to promote entrepreneurial learning by suggesting a systemic alteration in the educational system to create an educational platform that promotes entrepreneurial learning and attaches itself to a Higher Education branch, building on the term of being an "outward-looking" school/ facility and the creation of an Entrepreneurial Education Ecosystem.

Muller and Toutain (2015:6) set out two key issues to design and implement entrepreneurial learning for an educational environment to being "outward". The first is to understand the entrepreneurial activity in its context and the second is to understand the systemic nature of interaction beyond the boundary.

In this study, the focus is established to investigate how such a model can be applied to a school. Tsako Thabo Secondary School, located in Mamelodieast spatially through architectural design and processes. Tsako Thabo Secondary school, located in Mamelodi east, similarly to other formal settlements poverty (Maphall

Wolff (2007:26), a well known South African Architect involved in school design, states that the education system is undergoing a fundamental transformation. One of these suggestions is to transform secondary schools to Further Education and Training (FET) Schools and rethinking education facilities being built. FET schools will then be more focused on skills and entrepreneurial training to equip learners to generate their own income during and when they leave school.

Two such examples occur in South Africa where attempts are made to incorporate entrepreneurial learning in Secondary Schools: Usasazo Secondary School and Jakes Gerwel Entrepreneurial School.

01 Usasazo Secondary School Jo Neoro Architects Khavelitsha. Western Cape 2004

school is а conventional high school commissioned by the Department of Education of Western Cape. The design seeks to challenge conventions associated with schools located in townships.

One of the primary issues identified in this project was to create a connection with the street due to the required compact form of the school. The one facade responds to the street edge in scale, proportions, and exchange to reflect existing entrepreneurial businesses that occurs in informal buildings in the street. Hatches open to the street from the classrooms along the edge to allow for trade to occur between the school and community.

02 Jakes Gerwel Entrepreneurial School Department of Education & Community Bonnievale, Western Cape 2017-2018

Jakes Gerwel Entrepreneurial School is located in Bonnievale in the Western Cape. The community is very poor and has a high demand for workers on surrounding farms. Children did not attend school due to the inadequate provision of school facilities and limited resources available in their township. Through community collaboration on donated land, equipment, and resources, Jakes Gerwel Entrepreneurial School was established to resolve issues in the community (Friedman 2017; YehBaby Digital Creatives 2018).

The school is technically driven and acts as two schools in one. Firstly, a mainstream school with technical subjects, and secondly, a skill and training section that is vocationally focused. The school thus creates the opportunity for learners to develop early entrepreneurial skills in their secondary education (Landbou.com:2019; Jakes Gerwel Entrepreneurial School .co.za, 2018).

More importantly, the focus is directed on the architectural response to the schools. Literature studies on factors impacting schools suggests that the physical environment contributes to the ability of students to learn (Higgins et al.2005:7), therefore suggesting that some of the problems associated with the current culture of learning, restrictive educational pathways and eventual employment or entrepreneurial success may be related to the spatial typology of education facilities.

The question then arises as to how architecture affects students' capability to finish their education and secondly, how can architectural design facilitate entrepreneurial education to address unemployment and resolve inherent spatial conditions restricting learners to complete their educational pathways by incorporating an economic system into a school.









Fig. 09. Top Left: Courtvard in Usasazo Secondary School (Wolff Architects 2004) Fig. 10. Bottom Left; Courtyard in Usasazo Secondary School (Wolff Architects 2004) Fig. 11. Middel:Traders Edge in Usasazo Secondary School (Wolff Architects 2004) Fig. 12. Top Right; School under construction (Jgt.co.za 2018)

Fig. 13. Bottom Right; Image depicting first phase of school complete (Esbou.co.za 2018)

Contextualising Education

Educational Landscape of Mamelodi

The second layer of literature studies is initiated to investigate how the current schooling plays out in terms of the built environment and how this is manifested in Mamelodi East.

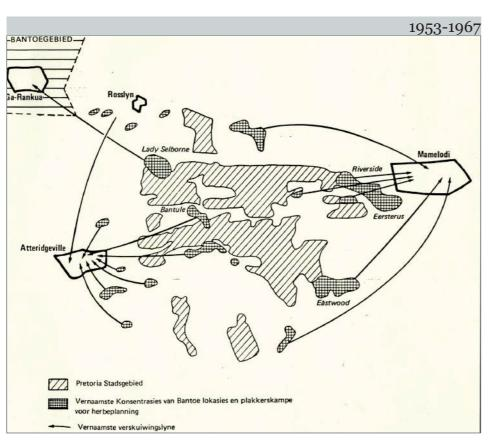
The Urban Condition

Mamelodi is located in the City of Tshwane, under the 1950s Group Areas Act, Mamelodi was classified as a township (Van der Waal, 2000:1). Townships originated as residential developments segregated according to race and income with the intention of removing black people from white proclaimed areas illustrated in figure 14 (Dewar, 2000:5; Smith, 2003:23; Walker et al. 1991:11). Township planning and design pre-1994 were intended for the perpetuation of segregation on various levels (Smith, 2003:23; Walker et al.,1991:11) with education being one of the tools used to enforce segregation.

After the fall of Apartheid in 1994, the new government inherited economic, physical and social imbalances from the past in the provision of public services and housing (Maloka, n.d). The first form of public infrastructure in Mamelodi was the Vlakfontein Industrial School (set up in 1947/8) and in 1953 the first black school, Mamelodi Model School, opened (Porter, 2018). Since then, social infrastructure is distributed across the Mamelodi landscape, figure 15 illustrates the distribution of educational facilities.

Teriman, Yigitcanlar & Severine (2011:173) argue that social infrastructure is crucial to create healthy communities and sustainable environments. Although the democratic government has made significant progress in meeting service delivery challenges in under-serviced areas since 1994, there are still many issues that persist in the spatial legacy left in South African educational landscapes (Hammett and Staeheli, 2013:323).

As observed in mapping and engagement, public infrastructure in the built environment has not become



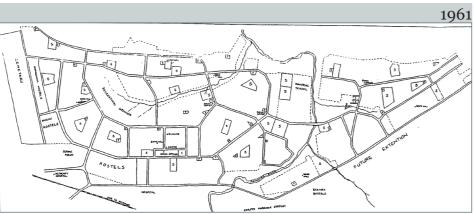


Fig. 14. Top Left; Figure 2.9:
Distribution of educational facilities accross the Mamelodi Landscape
(Van der Waal Collection 2016)
Fig. 15. Bottom Left; Figure 2.9:
Distribution of educational facilities accross the Mamelodi Landscape
(Van der Waal Collection 2016)
Fig. 16. Opposite Top Right;
Forced Removals in Pretoria 153-1967
(Van der Waal Collection 2016)
Fig. 17. Opposite Bottom Right;
Distribution of educational facilities accross the Mamelodi Landscape in 1988
(Van der Waal Collection 2016)

integrated with the Mamelodi context. Infrastructure, such as for learning, worship, exchange, markets, and universities, are highly valued by society and serve as key structural elements or landmarks within communities due to its locality in urban environments and accessibility (CSIR,2005:10).

Dewar (2000:4) raises the issue that South Africa's settlement-making is dominated by the programmatic approach; shelter being the primary priority and being quantitatively driven (for A amount of money= B amount of houses). Secondly, programmes provided are directed towards assisting individual households resulting in an X 'amount' of residential units generating facilities such as firstly primary schools, secondary schools and commercial spaces (Dewar, 2000:4). In this approach, spatial requirements compete to create a balance between planning and design.

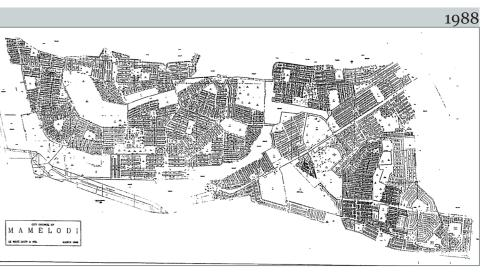
This issue has impacted the typological outcome of these public services provided, with problems associated inherent to the previous legacy of apartheid and uncritically continued in the Mamelodi context.

The 'free-standing unit'

The urban condition of public Infrastructure has the inevitable outcome of sterility, spatial and social injustice and the creation of the concept: the 'free-standing unit' (Dewar, 2000:7) a mono-functional typological issue. Many schools located in disadvantaged communities had inherited a legacy of dysfunction (Weeks, 2012:2). Modernist ideas further shaped the urban form in planning and architecture; free-standing buildings were set back from the street edge to float, separate and alone (Dewar, 2000: 4; GCRO, 2018:5).

Throughout the landscape institutional buildings stand isolated in communities, damaged or limited in resources due to the high demand. This typological phenomenon is a pervasive occurrence in the South African education landscape in both primary and secondary schools and is an architectural typological issue that is played out in scale, it is not only in Mamelodi, but Khayelitsha





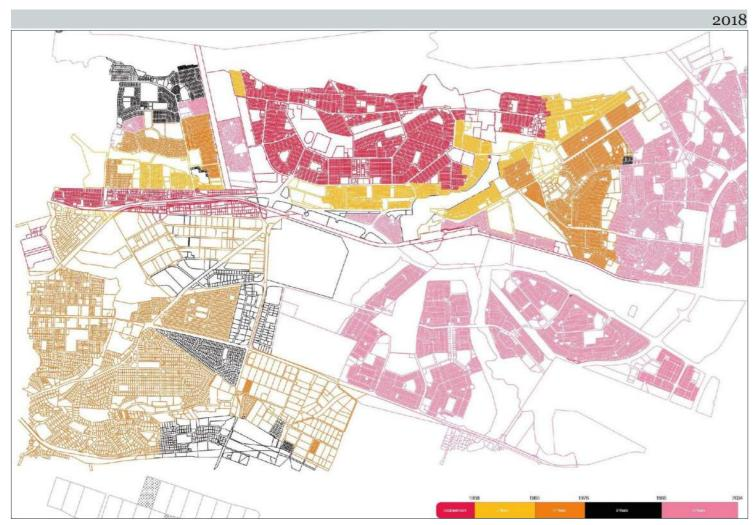


Fig. 18. Top Left; Visual representation of the Mamelodi expansion (Hons History Mapping 2018)

and Soweto as well; all the schools in these areas have the same 'free-standing' typological model.

Methodology:

Scope of research:
The scope of the research includes
Tsako Thabo Secondary School's pupils
and teachers and community interviews
and comparative analysis in the
demarcated study area in Mamelodieast. It is important to note that research
collaboration occurred with findings with
the University of Pretoria's Architecture
fourth year Mamelodi studio 2019 Q1 to
interoperate within the authors' study.

Purpose of the research: The purpose of the research is to provide an impact analysis of the context to identify barriers as perceived by learners through an architectural lens.

Methodological approach:

The type of research conducted in this study is qualitative research. To collect data, textual, visual, mapping, field studies, evaluation research, and case studies. Casell and Symon (2004:11) argue that the goal of a qualitative research interview is, therefore, to see the research topic from the interviewee's perspective and to understand how and why they come to have this particular perspective.

The context of learning:

Learning environments are an integral part of the student learning experience and contribute to the creation of a 'culture of learning' in schools (Jimenez 2018:24). The school environment is the next resource in line to be tapped in terms of providing constructive and supportive environments after home environments (Mampane and Bouwer 2011:114). The physical learning environment serves as a link between design and

behavior as where you learn impacts your learning (Jimenez 2018:21,23; Weeks 2012:1). Teaching and learning in these educational contexts have been recognised as important when creating learning environments (Muller 2015:1).

The built pedagogy is influenced by the way in which a designed space shapes the learning that happens and imposes on how space should be used; depending on the design, the designed space invites students to appropriate the space according to their perceived needs (Jimenez 2018:24). Weeks (2012:4) explains that limited research has been conducted to determine what constitutes a culture of learning in schools in South Africa; the current accent in generated literature rather relates to the understanding of the difficulties encountered in schools, such as violence and poverty, rather than the blockages that are caused by the built environment of educational facilities.

The physical environment of learning landscapes contributes to the role of disjunction and spatial legacy occurring in higher education institutions as well as in social problems within the community (Jimenez 2018:21,23; Weeks 2012:1). This disjunction occurring within the built environment impacts on the ability of learners to complete their educational pathways. Therefore, the study aims to investigate how the culture of learning is impacted by the built form and how social problems in Tsako Thabo Secondary School are in line with barriers preventing educational pathways.

The continuum of learning environments

Learning environments and the creation of a culture of learning play an integral part in the student learning experience. An investigation is made into the continuum of architectural thinking in school design from the 20th century to the present. Examples are used to set out a visual summary illustrated in figure 19 to represent the educational shifts that occurred and have impacted on learning environments and culture of learning at the time.

The study is illustrated in three parts. The first illustrates key moments from the 20th century that shaped education and how learning environments are structured. The second conveys an educational shift made by architects such as Hertzberger, van Eyck and Scharoun that went against the systematic model of educational spaces, and gives attention to the reimagined educational environments which focus on the social role and relationship architecture has with its participants (Dudek 2000:38). The third investigates international and South African examples of how learning environments are constructed within their context. Educational

Further investigation is initiated into education facilities in South Africa by way of a matrix. Two comparison research groups were used: schools that complied with the South African Schools Act: Minimum uniform norms and standards for public school infrastructure from 2009

and 2013 (Department of Education 2013). The intention was to discover the impact that six schools from different provinces in South Africa have on the design of schools and to consider the shift that occurred from 2009 to 2013.

Wood (2018) argues that by revisiting the creation of space, a broader vision of education is created. Dyer (2018b) discusses that limited attention is given to where students learn in schools. These spatial limitations affect learning spaces, the physical space as well as the learning outcome. The following findings were uncovered from this illustrative study which challenges the educational space and so fosters a new culture of learning.

Findings:

Trends impacting learning environments internationally:

Schools abroad are affected by conditions that have a substantial impact on learning spaces in the built environment which in turn affect and create unsuitable learning spaces. The first set of factors impacting learning relates to the physical learning space and includes limited learning spaces within schools, unsuitable learning spaces beyond the classroom, and spatial design implications affecting learning (e.g. noise, interruptions, (Dyer 2018a). privacy)

The second range of factors involving space relates to the interior of learning space and how space affects learning, such as the arrangement of classrooms, the curriculum requirements within a space, the required policy in a learning space and pedagogical decisions (Dyer 2018a; Dyer 2018b).

As observed in this study more recent learning environments are created to respond to contextual influences such as climate, culture, and material available in their specific setting (educational facilities designed by Kere (2015), Neoro (2004) and Wolff (2017)).

The built environment of a school creates gathering spaces across the school that promotes socio-spatial relationships to occur with the built environment. Interaction is promoted by the creation of seating, gathering pockets within the walkways of learning spaces, waterpoints, landscaping and materials used.

An example that stood out in this study was the local precedents illustrated, where both architectural firms, Kere Architects (2015) and Haworth Tompkins (2012), worked within an existing school and suggested alterations to address issues in the school to improve learning environments and learning experiences illustrated in figure 19 part 3.

Trends impacting learning environments in South Africa:

Judging from the matrix, a shift occurred from 2009 to 2013 with the implementation of the South African Schools Act: Minimum uniform norms and standards for public school infrastructure (Department of Education 2013). It is evident that the South African Higher Education Department's goal is to improve the context of learning environments of education facilities, with a set of universal principles, set out for the design of school buildings (GCIS 2017/18).

Many problems occurring in public government schools are socially generated, with difficulties encountered varying from violence to poverty and lack of resources as discussed, figures 07 and 08 (Ebersohn 2016:2).

Thus, the ability for existing schools in townships to reach these goals set out by the Norms and Standards of 2013 to address issues in school may only be in a few years due to schools relying on government funding and resources. This leaves many schools with the same issues and unable to achieve the norms and standards without an alternative strategy (third stream income or private funding, refer to figure 05).

Part 1

Illustrates key moments from the 20th century that shaped education and how learning environments are structured

The Formal Classroom 1908

ouilt form and not external spaces. Each room was allocated a specific unction (Dudek.2000: 6).



'The Idea of Learning Space'

Industrial Era Teaching

earning environments were esigned for mass education and needs due to the large pupil numbers of expanding in cities. lassrooms where to be, factory loor like as functional space. he first schools provided large hoolrooms in which hundreds children could assemble for truction (Dudek, 2000:15).



mple is Robotson's ideal of Early sroom layout with dividing curtain.

Open Air Classroom 1911

Open air schools are the result of a aradigm shift against the industrial era (Crocker, 2017:39). Open air schools responded to the poor conditions that occurred in learning paces during the industrial era. he educational focus was to the iritual well-being and hygiene of underprivileged children in new dustrialized cities, placing learning nvironments in their naturalistic tting (Dudek, 2000:8)



example of such a school is the niteley Woods open air schools



uilt by Eugène Beaudouin & Marcel















The Modern Classroom

Contemporary school design

where rooms and spaces are

ntended to meet precise functional

needs (Dudek, 2000: 10). The

form is prefabricated, difficult to

refurbish and does not consider

Proposed Site:

Tsako Thabo

1978

Secondary School

MARK SEP BE

ko Thabo High School

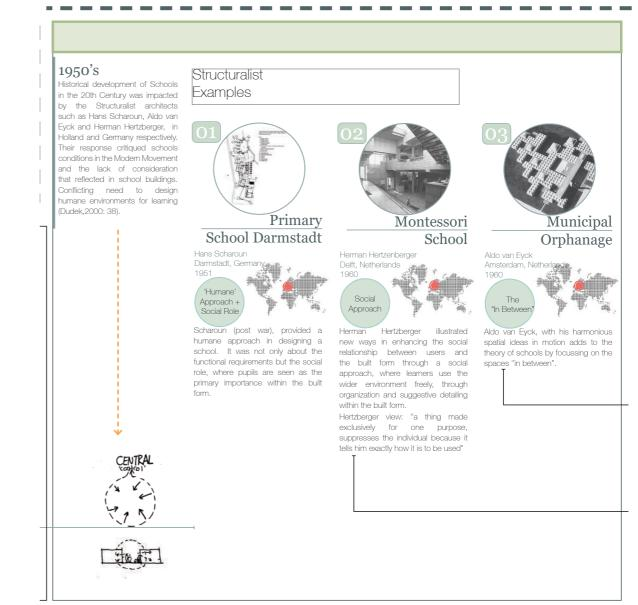
1940's-1950's

environmental standards.

notograph bu Dudek

Part 2

This part conveys the educational shift that gives attention to educational environments which focus on the social role and relationship architecture has with its participants.



Connects

to part 3

Fig. 19. Above; Continuum of architectural thinking of educational spaces (Author, 2019)

Connects

to part 2

2000's

Educational facility design has been moving into a shared learning approch. Building on principles of Hertzberger, van Eyck and Schraudon

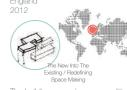
Two key ideas were identified in studies about the designing of schools in international examples. The first, is by inserting new architecture into existing schools to address limitations in the educational condition.

The second is by creating an educational campus that includes the community, contex and climate. Each part is designed to respod directly to the age groups needs.





School



The buildings were in poor condition and suffered from overcrowded corridors. A new circulation spine has been inserted into the existing courtyard to merge new additions to the existing school. Interior walkways have been re-configured to aid modern teaching techniques with new services coordinated throughout.



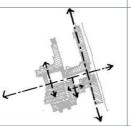


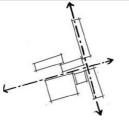
Birmingham Education Campus for Mama Sarah Obama Foundation

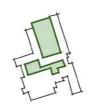


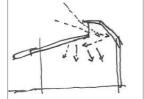
a sustainable approach to strengthening the community and education. Each school is designed for its specific age group and act as a educational campus. The project is to be developed in phases and to rehabilitating existing schools on the











Principles of Universal Design of South African Public Schools







4 Access to water and electricity

Department of education (2013)



education areas













01

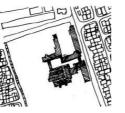
Local

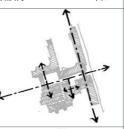
Examples

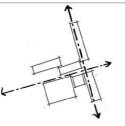
Usasazo High School

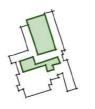


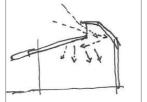

















Fig. 20. Top Left; One of the classrooms at Tsako Thabo Secondary School (Up Arch Hons Mamelodi Group 2019) Fig. 21. Opposite Top Right; Typology Study, Adapted from Achi & Venter. Hons Mamelodi Group 2019 (Author 2019)

The Context of learning in Tsako Thabo Secondary Schoo;

Typological Study

The built environment contributes to socially generated issues impacting the learning environment. This study is a descriptive Case Study reporting on how issues manifest themselves within Tsako Thabo Secondary School and how they play out spatially. The purpose of the analysis is to provide an impact analysis of the context of a culture of learning and to identify barriers as perceived by learners through an architectural lens.

The scope of the research includes Tsako Thabo Secondary School's pupils and teachers, community interviews and comparative analysis in the demarcated study area in Mamelodi East. It is important to note that research collaboration occurred with the findings of this case study with the University of Pretoria's Department of Architecture Honours Mamelodi Studio 2019. Research will be analysed and interpreted within this dissertation.

The Classroom

Tsako Thabo Secondary School is inserted in figure 3.1 to determine where it is placed in the continuum of educational spaces and what impacted the current culture of learning at the

school. As the literature suggests, Tsako Thabo Secondary School's typology and other schools in the study area are influenced by the idea of the 'modern classroom' as suggested by Dudek (2000:10). Thereafter the intention is to unpack how this typology is played out in scale in the study area of Mamelodi East and how it then contributes to socially generated issues in the school.

The 'modern classroom' was first

introduced by Joseph Lancaster, a Systems Architect, who discussed the idea in 1811 in his book: Hints and Direction for Building, Fitting Up and Arranging Rooms. This publication was a turning point influencing the building of schools today and was the inspiration for the idea of a 'modern school building' for that time (Wood 2018b). The book illustrates the system overall, not only in constructing this type but offers a 'set of rules' in arrangement and necessary organisation of this system. Ultimately, it suggests a systematic thinking which can be applied to the way schools are designed. The aim of the system was mass education and incorporation of a holistic system towards control, in other words, the incorporation of architecture, pedagogy, control, decisions of age and gender, theories of learning and hygiene (Wood 2018b).

In 1815, de Lasteyrie (in Wood 2018b) explained that this school system needs

different parts to exist. There are three 'components' to this system: firstly there is the design of the instruction room itself, secondly organising these spaces into an 'articulation' of different spaces, and thirdly the idea of a monitorial system applied across the country and imposed on the development of schools (Dudek 2000:10; Wood 2018b). At that time, in this new idea of school design. the role of the architect was sidelined, to minimise design adaptations through standardised specifications drawings applied to a wide variety of schools (Dyer 2018).

Schools in the Study Area

This same system has played out in the Mamelodi context. Figure 21 illustrates the comparison of Tsako Thabo Secondary School to other secondary schools in the study area. Here, it is evident that the schools in this area are similar in planning, design, and issues affecting school design. Figure 3.3 illustrates how it is played out in scale. These issues are further investigated. illustrated and unpacked in Tsako Thabo Secondary School.

Tsako Thabo Secondary School

Tsako Thabo Secondary School are arranged slightly to the angle of Northeast to South-west, aligned with the contours. There is a strict spatial

Seconday and Tertiary Schools:

1. Lompec Education Centre



2. Modiri Technical School

Secondary Schools:



3. Mamelodi Technical High School



4. Vlakfontein Secondary School



5. Tsako Thabo Secondary School



Higher Education: 7. Mamelodi Community Learning Centre

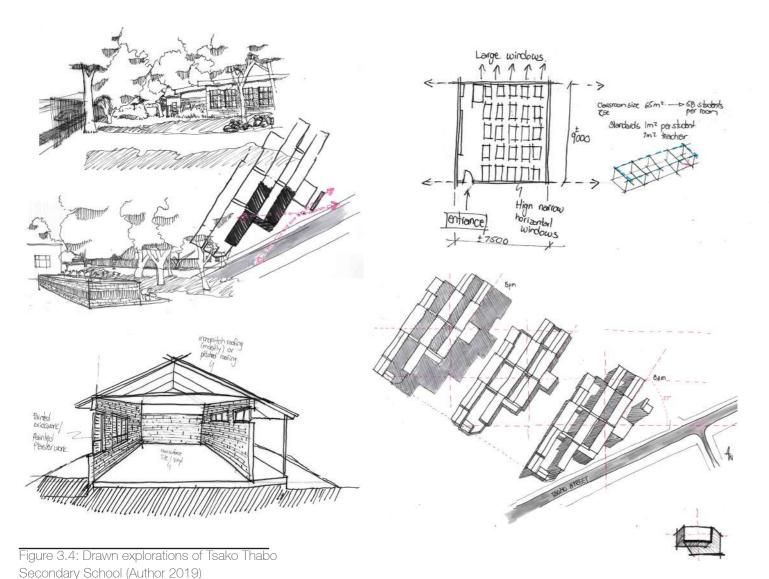


6. Mi Msezane Middle School



8. Reneilwe Community Learning Centre





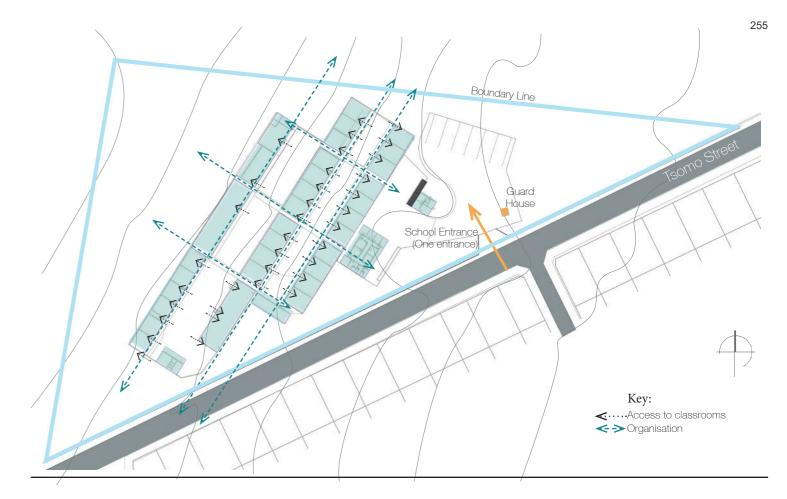
organisation with an articulated access route, with classrooms opening onto corridors. Internal courtyards are formed figure 23).

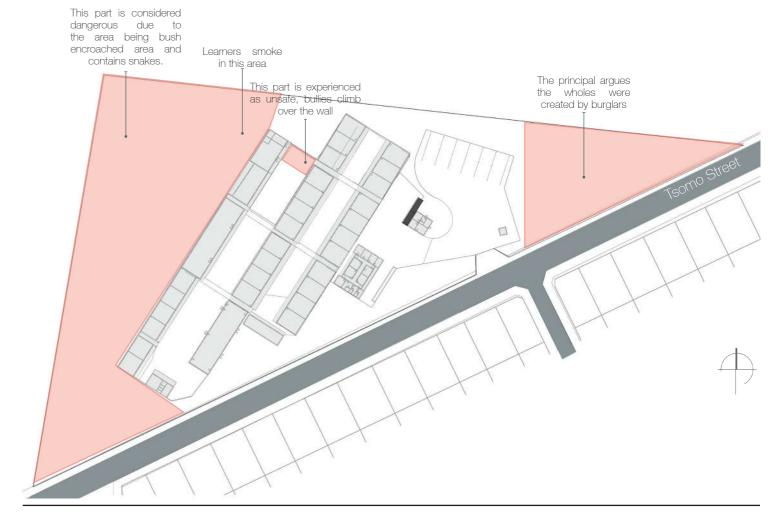
The classrooms are arranged with the instructor in front of the pupils arranged in rows. Hertzberger (2008:24) argues rectangular classroom accommodates instruction with unidirectional transfer side of the walkway and towards the entrance of the classroom. The other side has large steel frame windows. This model of classroom design is

repeated throughout the whole school. The arrangement and orientation of the classrooms in relation to the walkways between the linear buildings (refer to are inconsistent and leave classrooms cold and under-lit. Some classroom entrances are at the South-east end and some in the North-west (refer to figure

that this model of teaching in the Figure 25 illustrates the perceived safe zones identified by the students (Achi & Venter 2019:31); figure 24 identifies of knowledge that forms the basis of the perceived unsafe zones; and, figure teaching. Each classroom has high 3.8 demonstrates the recreational steel frame clerestory windows on the areas in the school. These figures are analysed, together with figure 26, and spatial conclusions are drawn which are illustrated in figure 27.

Fig. 22. Top Left; Drawn explorations of Tsako Thabo Secondary School (Author 2019) Fig. 23. Opposite Top Right; Arrangement of Tsako Thabo Secondary School (Author 2019) Fig. 24. Opposite Bottom Right; Identified unsafe zones in Tsako Thabo secondary School (Adapted from Achi & Venter 2019:28)





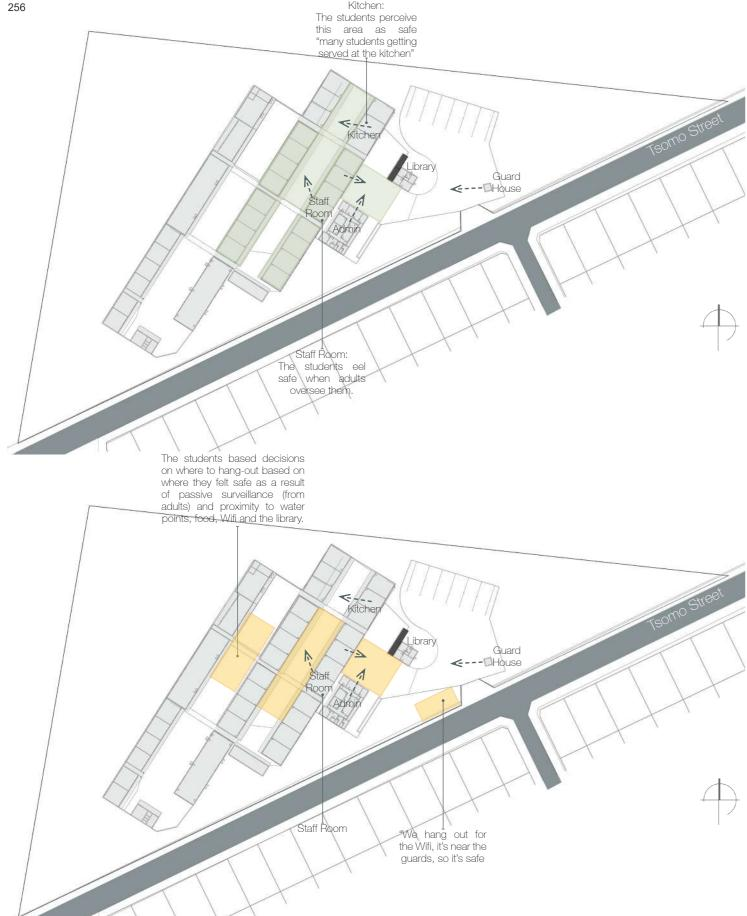


Fig. 25. Top Left; Identified safe zones in Tsako Thabo secondary School (Adapted from Achi & Venter 2019:28) Fig. 26. Bottom Left; Identified recreational zones in Tsako Thabo secondary School (Adapted from Achi & Venter 2019:28) Fig. 27. Opposite Bottom Right; Spatial Conclusions (Achi & Venter 2019:34)

Spatial Conclusion:

These findings look at the school complex as a whole. Spatial organisation of buildings is arranged linearly, creating a uniform language of the built environment applied to each site. Buildings allow for the creation accessed by bullies, external pupils from of internal spaces between buildings (courtyards). The built form has no other spatial contribution to its contexts such as the street or community. The school tends to become isolated and stands alone on its site.

have an inward nature; learners prefer courtyards between buildings due to passive surveillance from pupils

schools is perceived as unsafe (Achi & Venter, 2019:34).

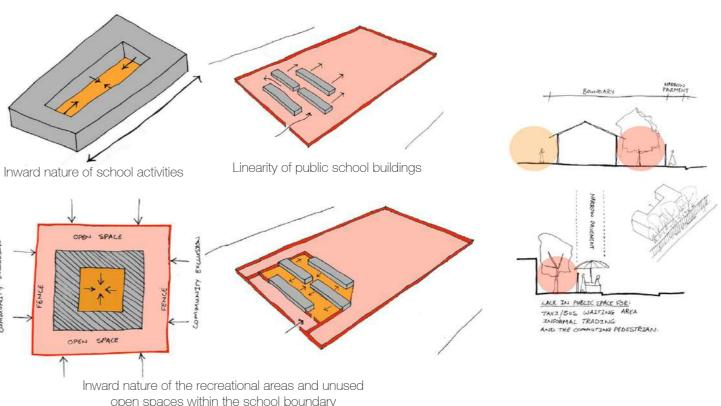
Left-over space surrounding school property is unused and in most cases perceived as unsafe; these spaces are other schools and children not attending school who enter the school causing social issues. Fences of schools are damaged and tend to become unsafe barriers (Achi & Venter, 2019:34).

It is observed that schools tend to schools to the public realm or community such as public transport, waiting areas, allowance for informal trading and for commuters. Due to and teachers. Leftover space around the negative connotation of leftover

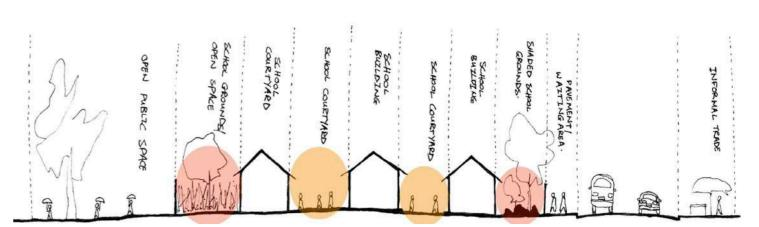
space, the relationship with the street becomes difficult. The school's urban edge is eroded and it becomes difficult for learners or members of the public to engage (Achi & Venter, 2019:34).

Spatial Issues:

The issues illustrated in figures 3.3 to 3.8 are further investigated and the spatial issues become apparent in the built environment of Tsako Thabo Secondary. Through the observations There are no public spaces connecting in this study, it is seen that the built environment contributes to socially generated issues suggested by the CDE (2017:2), Ebersohn (2016:2), Hammett & Staeheli, (2013:323) and Weeks (2012:3).









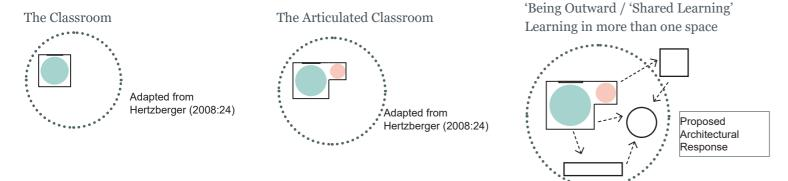
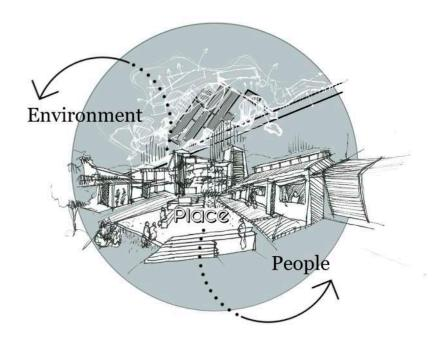


Fig. 28. Opposite Top Left; Spatial Issues adapted from Ras (2019.2 Q2 Mapping) (Author 2019)

Fig. 29. Bottom Left; Shift in Learning environments, adapted from Hertzberger (2008:24) to authors interpretation (Author

Fig. 30. Top Right; Architectural Issue (Author 2019)



Architectural issue

The foremost architectural problem is to address the limitations and shortcomings apparent in educational facilities. The education facilities that are supposed to be servicing this society are struggling with high levels of unemployment and are actually sitting in the landscape as islands of institutional disjunction instead of serving and supporting.

The Classroom Re-imagined

As identified in this chapter, design impacts the learning experience occurring in that space. Design, therefore, aims to investigate how space and place-making within Tsako Thabo Secondary School can assist in activating the knowledge economy through improved learning spaces.

In the investigation of figure 29, the continuum of architectural thinking of educational spaces, Hertzberger (2008:24) suggests a new spatial approach to the idea of the classroom to shift to an articulated classroom. This model creates the opportunity for various models of learning, such as co-learning or shared learning, to manifest alongside the traditional model of learning. This model suggested by Hertzberger (2008:24) is then developed to respond to the Mamelodi context to suggest learning in more than one space, incorporate entrepreneurial learning into a school and address the current spatial condition that is not supportive of the entrepreneurial environment.

Thus. the

opportunities are identified in this study to generate an appropriate architectural response:

-Limited learning space unsuitable to the needs of the learner.

- -Arrangement of the classroom.
- -The co-exist/ shared resources.
- -The need to overcome spatial restrictions in the learning space.
- -The opportunity to design principles set out by the South African Schools Act: Minimum uniform norms and standards for public school infrastructure (Department of Education, 2013).
- -contextual solutions suggested by schools designed by Kere (2015), Neoro (2004) and Wolff (2017).
- -Incorporation of the socio-spatial relationships which occur in the built environment.
- -Working within an existing school to address issues to improve learning environments and learning experiences.

Conclusion:

This dissertation, establishes itself within the educational and economic context, in the creation of educational pathways for the youth of Mamelodi. Unemployment is an evident consequence of the high dropout levels of pupils in the South African Education System, the inability to find employment and lack of work opportunities. Employment generation has been identified as one of the highest priorities within South African Societies. The reality is that the majority of people who are potentially economically active generate their own employment, entrepreneurial activity, usually in the following issues and form of 'informal sector' activity.

Entrepreneurial learning is excluded from most higher education models. Therefore the opportunity to create an architectural response for architecture in this dissertation to facilitate entrepreneurial education to produce relevant skills for careers and the economy of Tsako Thabo Secondary school arise.

In the creation of such a model within a secondary school, Tsako Thabo Secondary School, the current urban condition of schools need to be considered. Thus, a descriptive case study reflects the issues Tsako Thabo Secondary School face and similar schools in the community, reporting on issues apparent and educational shifts that need to be considered in order for a school to become entrepreneurial. Many schools in Mamelodi face social and physical barriers creating blockages and affecting educational pathways of learners.

Spatial conditions inherent to school typologies play a role in students' inability to complete their educational pathways. This study aimed at addressing these spatial restrictions by identifying design opportunity and reimagining educational facilities into a stimulating, supportive and inviting environment. Architectural solutions intended to address the shortcomings apparent in the current learning environments of Tsako Thabo Secondary School by incorporating an entrepreneurial language.

Referances

Alexander, C. 1977. A Pattern language: Towns, buildings, construction . USA: Oxford University Press

Altbeker,A et al. 2017. No country for young people: The crisis of youth unemployment and what to do about it. Youth Unemployment: an agenda for action. Centre for Development and Enterprise: Published (online) August 17th, 2017.

Altbeker and Bernstein (2017) No country for young people: The crisis of youth unemployment and what to do about it. Youth Unemployment: an agenda for action. Centre for Development and Enterprise: Published (online) August 17th, 2017

Achi & Venter. 2019. Mamelodi Mapping Quarter 1. RFP. Architectural department: unpublished.

Barker J. 2009. "Introduction: Street Life," City and Society, 21(2), pp. 155–162. doi: 10.1111/j.1548-744X.2009.01019.x.

Bell, J., Callaghan I., Demick D. & Scharf F. 2004. International entrepreneurial education. Journal of International Entrepreneurship, Vol 2, 109-124

Cambridge Dictonary, 2019

Carmona et al. 2003. Public Places Urban Spaces. UK: Architectural Press Publications

Cassell, C. and Symon, G. 2004. Essential Guide to Qualitative Methods in Organizational Research. London: Sage.

CDE. 2014. Young people and opportunity in South Africa's cities, Cities of Hope. Centre for Development and Enterprise. March 2014 by The Centre for Development and Enterprise. ISBN: 978-1-920653-16-3

De Wet,C and Wolhuter, C. 2009. "A Transitiological Study of Some South African Educational Issues," South African Journal of Education, 29(3), pp. 359–376.

Department of water and sanitation. 2004. National water Resource Strategy: PART 7 - DISASTER MANAGEMENT. September. P109-116

Dewar, D. 2000. Urbanization and Design. Cape Town: University of Cape Town.

Dyer (2018b)

Du Plessis, D. 2013. A Critical Reflection on

Urban Spatial Planning Practices and Outcomes in Post-Apartheid South Africa. Urban Forum. 25. 10.1007/s12132-013-9201-5.

Ebersohn, L. 2016. "Enabling Spaces in Education Research: An Agenda for Impactful, Collective Evidence to Support All to Be First among Un-Equals," South African Journal of Education, 36(4).

En.wikipedia.org. 2017. NQF explanation graph. svg. [online] Available at: https://en.wikipedia.org/wiki/File:NQF_explanation_graph.svg [Accessed 6 Apr. 2019].

Esbou.co.za. 2018. Eddie Stemmet Bouers – Building and Construction company based in Montagu, Western Cape, South Africa. [online] Available at: http://esbou.co.za/ [Accessed 29 Jul. 2019].

European Commission. 2010. Europe 2020: A strategy for smart, sustainable and inclusive growth.

Fatima Sirelkhatim & Yagoub Gangi. 2015. Entrepreneurship education: A systematic literature review of curricula contents and teaching methods, Cogent Business & Management, 2:1, DOI: 10.1080/23311975.20 15.1052034

Friedman, B. 2017. Jakes Gerwel Entrepreneurial School in Bonnievale gives hope for the future. [online] 702. Available at: http://www.702.co.za/articles/268685/jakes-gerwel-entrepreneurial-school-in-bonnievale-gives-hope-for-the-future [Accessed 2 May 2019].

GCIS: Government Communication and Information System 2017/18. Education. South Africa Yearbook (SAYB) 2017/18. South Africa: GCIS. 25th edition. p1-22

Gehl, J. 2010. Cities for people. Washington, DC: Island Press. Available at: INSERT-MISSING-URL (Accessed: April 22, 2019).

Greyling, L. 2007. The effective integration of entrepreneurial development into the education curriculum as potential stimulus for new venture creation, dissertation.

Hammett,D & Staeheli, L. 2010. "Educating the New National Citizen: Education Review 331 TRANSITION AND THE NEW SOUTH AFRICAN CITIZEN Education, Political Subjectivity, and Divided Societies." Citizenship Studies 14 (6): 667–80.

Harber, Parker and Maree. 2018. Taking streets seriously. GCRO Research Report No 08. Gauteng: GCRO.(Published)

Heystek, J. 2006. "School Governing Bodies in South Africa," Educational Management Administration & Leadership, 34(4), pp. 473–486.

Higgins, S., Hall, E., Wall, K., Woolner, P. and McCaughey, C. 2005. The Impact of School Environments: A Literature Review, London: Design Council. 7

Human, S. and Puren, K. 2016. "An Exploration of Streets As Social Spaces As Informative for Urban Planning and Design," Challenges of Modern Technology, 7(4), pp. 11–27. doi: 10.5604/01.3001.0010.878

Hertzberger, H. 2008. S pace and Learning: Lessons in Architecture 3. Rotterdam: 010 Publishers. Hofstee

Higgins, S., Hall, E., Wall, K., Woolner, P. and McCaughey, C. 2005. The Impact of School Environments: A Literature Review, London: Design Council. 7

Jansen, J. 2018. The future prospects of South African universities policy and funding options. Viewpoints. Centre for Development Enterprise (CDE). No 1

Jimenez, J. 2018. Opening Paths in Learning Designs, Visual arts research, 44(1), pp. 21–31.

Jgt.co.za. 2018. Jakes gerwel Technical [online] Available at: https://www.jgt.co.za/?lightbox=dataltem-jihg7wyn2 [Accessed 29 Jul. 2019].

Mampane, R & Bouwer, C. 2011. The influence of township schools on the resilience of their learners. South African Journal of Education, 31(1), 114-126. Retrieved March 04, 2019, from http://www.scielo.org.za/scielo.php?script=sci_arttext&pid=S0256-01002011000100009&Ing=e n&tlng=en.

Maloka, E. n.d. Chapter 4: The Fruits of Freedom'. Negotiation, Transition and Freedom. The Department of Education. Available at: https://www.sahistory.org.za/archive/book-6-negotiation-transition- and-freedom- chapter-4-fruits-freedom-eddy-maloka [Accessed 3 July 2019].

Maphalla,S.T.. N.d. Perceived barriers experienced by township small, micro and medium entreprise entrepreneurs in Mamelodi. University of Johannesburg: Unpublished Article. Accessed on:https://www.uj.ac.za/faculties/humanities / Department- of-Social- Work / Documents/BOMaphalla%20(1)[2 July 2019]

Muller and Toutain. 2015. The Outward Looking School and its Ecosystem. OECD Economic Studies.

Muller, T. 2013. Climatic Zones, Architective: Building construction standards for South Africa. Architective Publications (South Africa). 1st ed. Johannesburg: Architective Publications/Daniel Pinheiro.

Department of Basic Education. 2011. Action Plan to 2014 – Towards the Realisation of Schooling 2025. Pretoria: Department of Basic Education.

Department of Basic Education. 2014. Delivery Agreement for Outcome 1: Improved quality of basic education. Pretoria: Department of Basic Education.

Sirelkhatim,F & Gangi,Y. 2015. Entrepreneurship education: A systematic literature review of curricula contents and teaching methods. Cogent Business & Management, 2:1, DOI: 10.1080/23311975.2015.1052034

Stats SA. 2016. How important are student fees? Statistics South Africa. Available at: http://www.statssa.gov.za/?p=8807 [Accessed 14 Mar. 2019].

Stat SA. 2017. Statistical release P0212. [online] South Africa: Statistics South Africa, pp.p 1-11. Available at: http://www.statssa.gov.za/publications/P0212/P02122015. pdf [Accessed 11 Mar. 2019].

Stat SA. 2018. Youth Unemployment in Mamelodi. [Accessed 11 May. 2019].

Stat SA. 2019. The unemployment rate among youth in relation to the education level). http://www.statssa.gov.za/publications/P0212/P02122015.pdf [Accessed 17 June. 2019].

Survey of Activities of Young People,2015. 2017. Statistical release P0212. [online] South Africa: Statistics South Africa, pp.p 1-11. Available at: http://www.statssa.gov.za/publications/P0212/

P02122015.pdf [Accessed 11 Mar. 2019].

van der Hoven, Konstantinou, Mlabo. 2019. Up Arch Hons 2019 Nested Systems Mapping. University of Pretoria: Department of Architecture. Weeks, F. H. 2012. The Quest for a Culture of Learning: A South African Schools Perspective, South African Journal of Education, 32(1), pp. 1–14.

Wit R & Orvis J 2010. A 21st century imperative: A guide to becoming a school of the future. National Association of Independent Schools, Washington.

Wolff Architects. 2004. Usasazo Secondary School - Wolff Architects. [online] Available at: https://www.wolffarchitects.co.za/projects/all/first/ [Accessed 10 Jul. 2019].

Wolff, H & Wiehager, R., Noero Wolff Architects and DaimlerChrysler South Africa. 2007. Heinrich wolff of noero wolff architects: daimlerchrysler award for south african architecture 2007. Köln: Seippel Verlag.

YB | YehBaby Digital Creatives. (2018). Entrepreneur success story: a community inspired to build miracle school. [online] Available at: https://www.yehbaby.co.za/entrepreneur-success-story-how-local-business-people-inspired-a-community-to-build-miracle-school/ [Accessed 6 May 2019].

262	263

FIN