


THRESHOLD CONSULTAN

uspech the powerest condition

Don't loge conquetern to orba realor

emphesis on averyday!



The preceding chapters have described the theoretical, programmatic, contextual and conceptual informants which underpin the dissertation intentions, and guide the design development. This chapter will present the synthesis of these components alongside the physical exploration of these notions. Although this process is not linear by nature, the body of work is arranged chronologically so the reader may be guided through the author's decisionmaking process. This is a process of using the measurable

to create the unmeasurable.


Fig. 158. Maquette - Iteration VI.

(June 2016).



#### PREMISE

### Finding the way



The underlying notion which has driven this study starts with the normative position, and questioning the role of young South African architects in the continuum of this discourse. This question developed into a response to the conditions discovered in Atteridgeville, which is reinforced by the desire to create beautiful architecture:

"Those of us who have been trained as architects have this desire perhaps at the very centre of our lives: that one day, somewhere, somehow, we shall build one building which is wonderful, beautiful, breathtaking, a place where people can walk and dream for centuries."

- Alexander (1979:9)

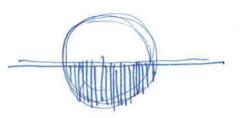
By investing this type of emotion into the design process, there is potential to create beautiful spaces which achieve what Alexander describes. Perhaps, if we adopt this approach, we will create beautiful spaces which give back to the community, and maybe, it will provide relief from the mundane. In light of our rushed lives in the name of progress and development, the simple and incredibly valuable aspects of what it is to be human are neglected. The study up until this point has investigated extensive theories and approaches to ensure the integrity of the project is upheld.

Fig. 160. Negotiating terrains.

PAGE 129

#### REVERIE

### Conceptual ideas, notions, scenarios



The design concept is an amalgam of the preceding literature review and contextual study. The aim is to translate these conceptual notions and scenarios into spatial approaches and devices by refining a conceptual response to inform spacemaking decisions.

The subject of investigation is the everyday. The extensive mapping and theoretical study acts as design generators and informants in an attempt to celebrate and enhance the quotidian by allowing for moments of serendipity and reverie.

The introduction of the selected programmes provides a new pattern of events to be hosted by a new surface for the extraordinary in the midst of the mundane.

Fig. 161. The realm between the mundane and the extraordinary.





### MAKING SPACE

This iteration was the first formal response to the site. The exploration was informed by the act of 'making space' and containing activity in a large empty site within a dense suburban neighbourhood. The large recessed plaza provides a covered gathering space open to the public while the programme spaces define the outer limits of the site.

As an interpretation of a courtyard typology, this scheme severs a direct relationship with the street, preventing opportunities for cross-pollination between sites.




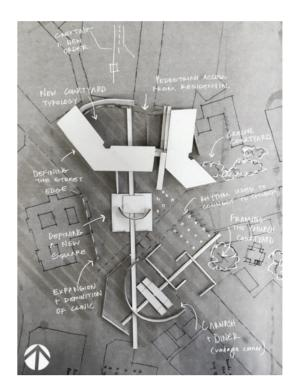




Fig. 162. Iteration I maquette 01 (Mar).
Fig. 163. Iteration I maquette 02 (Mar).
Fig. 164. Iteration I maquette 03 (Mar).
Fig. 165. Plan interpretation (Apr).



#### **ROUTES + LEGIBILITY**

This conceptual model exposes the search for a new order on the site. Responding to the existing forms, new connections were created across the ground plane, while using the vertical plane to create pockets of space on the vacant site. This exploration was mostly suggestive of the design intentions, but reappears later in the design process due to the success of these new connections and legibility.





Fig. 166. Iteration II maquette 01 (Apr). Fig. 167. Iteration II maquette 02 (Apr). Fig. 168. Iteration II maquette 03 (Apr).

PAGE 131 PAGE 132



#### SITE STRATEGY

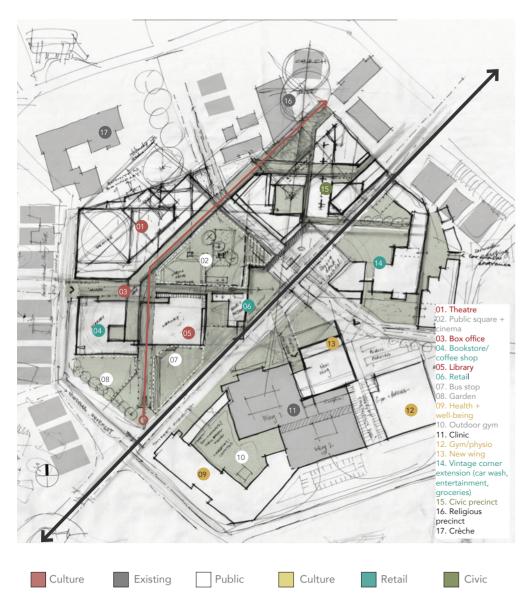


Fig. 169. Iteration III. The above iteration is informed by an adapted street typology creating a new route between the cultural precinct and the church. The public square is screened from the busy street edge and smaller gardens and courtyards are provided. Existing programmes are retained, allowing for growth and densification. The intention is to create a clearly defined civic node

#### SITE INTENTIONS

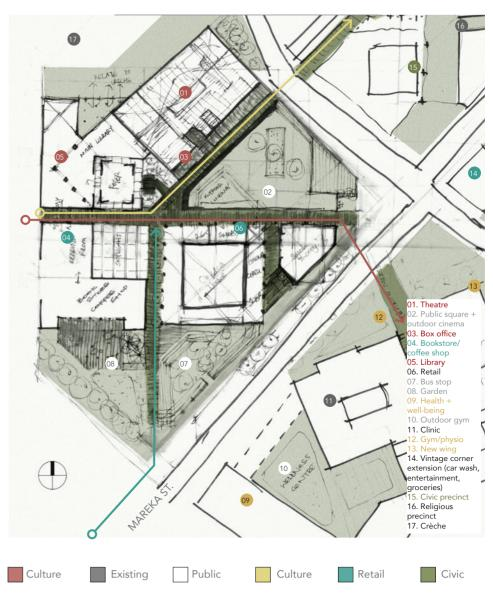
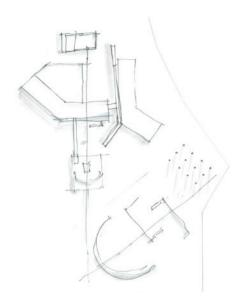


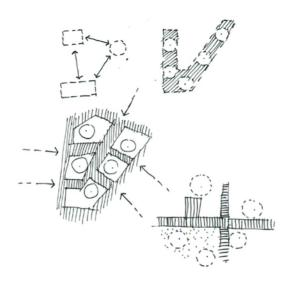
Fig. 170. Iteration III. The articulation of edge conditions is vital to successfully connect the various supporting spaces. The relationship between light and greenery is used as a tool to tie spaces together. Surface treatment in the public spaces will aid in defining the new routes, and blur the boundaries between inside and outside. The new configuration and extension of the clinic allows for an integration into the series of public spaces. These decisions were informed by the activity, interface and connect intentions identified in Volume I.



### REFLECTION

### Fragmentation and mediation





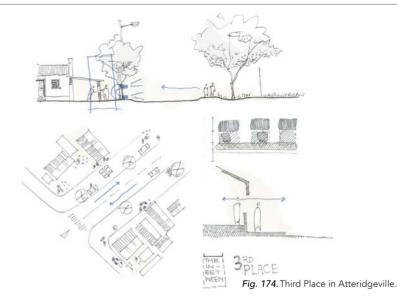
The design development has investigated the relationship between the different programmes with one another and with the existing programmes on site. The challenge was to understand whether a single form containing all the programmes framing a large public space was appropriate or whether a series of forms dispersed independently across the site connected by narrow avenues would be more appropriate. At this stage, Iteration II was referred to in order to develop a mediation between the fragmented schemes of Iteration III, and a legible ordering system. The notion of public intimacy was the main informant leading to the decision to create a campus typology for the various programmes with a layering of public spaces.

Fig. 171. Sketch of early maquette

Fig. 172. Interrogating street typologies.

#### INDOOR STREETS

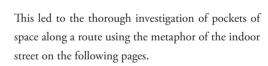
### Routes and the third place



To discover an appropriate typology, the *third place* condition identified in Atteridgeville was reconsidered. How could this articulation of the private and public realm in relation to the street be recreated at a larger scale for public buildings?

This thinking was in-line with the approach taken by Aldo van Eyck for the Amsterdam Orphanage.

This thinking was in-line with the approach taken by Aldo van Eyck for the Amsterdam Orphanage. Van Eyck created many in-between conditions in the building, which interrupts the hierarchy of spaces. A large, decentralised node with many points of interaction provided a non-hierarchical scheme for the orphanage (Righini 1999:127-9).



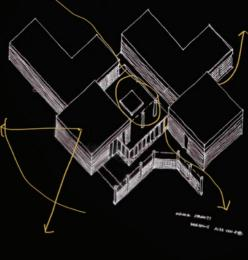



Fig. 173. Sketch of van Eyck's indoor streets.

PAGE 135 PAGE 136



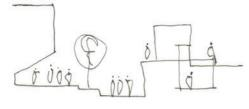
## THE ROUTE


# Understanding relationships



These diagrams present an interpretation of spatial relationships between programmed spaces, contained activity adjacent to the public and unprogrammed support spaces. How these spaces interact with the street and thresholds determines the integration into the existing context.










Fig. 175. Interaction on the street (May).

Fig. 176. Shared spaces (May).

#### PAGE 137

### **SERENDIPITY**

## Movement as space

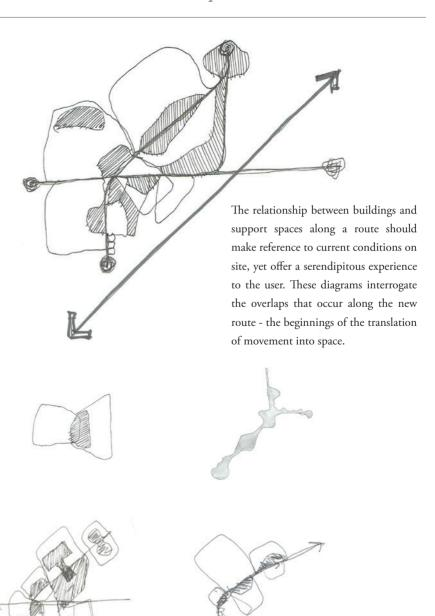


Fig. 177. The route (May).

05 | MAKING SPACE

### **LAYERS**

## Understanding relationships

Creating a geography of real and imagined spaces allows the designer to develop relationships with the site allowing for a richer interpretation of existing conditions. The diagrams on this page form part of the analysis of the grid and the street of Ramohoebo Square as an attempt to uncover the latent potential of the empty portion of site.

The existing urban structure is identified (1) and then the presence of the active programmes is indicated (2,3). An island of potential energy is outlined and relationships or overlaps suggest gathering spaces and alleys (4,5,6,). A mediation of scale is proposed, followed by a new collection of places.

By uncovering these layers, it was evident that a new structure was required to bring these elements together. The image on the opposite page presents a new pattern to be superimposed onto the site developed from the existing patterns identified.







Fig. 178. Structure and overlap (May).
Fig. 179. New Patterns (opposite), (May).










05 | MAKING SPACE



Fig. 181. Pattern and mass (May).

### INTIMACY

## Massing patterns



05 | MAKING SPACE





Fig. 183. Intimacy and mass (May).

Models were used as a physical interpretation of the new pattern proposed for Ramohoebo Square. The massing exposes the areas which offer intimate and exposed experiences in relation to the programmed space. A clear connection has been established with the eastern civic precinct while pauses are offered along the route.




#### 05 | MAKING SPACE



## FINDING FORM

# Public buildings

The following images form a study of public buildings understood through drawing. These buildings were selected based on scale, programme, their contribution to the public realm and form.



#### 05 | MAKING SPACE




Fig. 184. Drawing public buildings.





### COURTYARDS

### Testing typologies

The diagrams to the right represent the early configuration of the site. The original mass model was manipulated to develop an articulated courtyard space. The metaphor of the 'indoor street' is constantly referenced to create harmony across the site, and define the relationships between the various programmes.

Main public entrances to the square are placed to respond to the programmes outside of the new cultural precinct, making reference to the relationships established by the new patterns imposed onto the site. This allows for an easily accessible public space, although it is protected from the busy Mareka street. The intention is to provide a space by which the user is immediately aware that they have crossed the threshold into a new experience.

The various programmes have been arranged according to a hierarchy of intimacy as one moves to the northern portion of the site, while the edge conditions offer a more vibrant interaction.

The proposal for the courtyard responds to a need identified during the contextual study. Currently the streets of Atteridgeville host a variety of activities but this precinct would cater for places of gathering and facilitate happenings not possible on the sidewalk or street. The configuration allows for a 'slowing down' before entering the new precinct which responds to the conceptual intentions.



Fig. 185. Courtyard 01 (May). Grading experience



Fig. 186. Courtyard 02 (May). Clear definition of courtyard space and potential for points of permeability.



Fig. 187. Courtyard 03 (May) - programmatic considerations in response to courtyard typology.

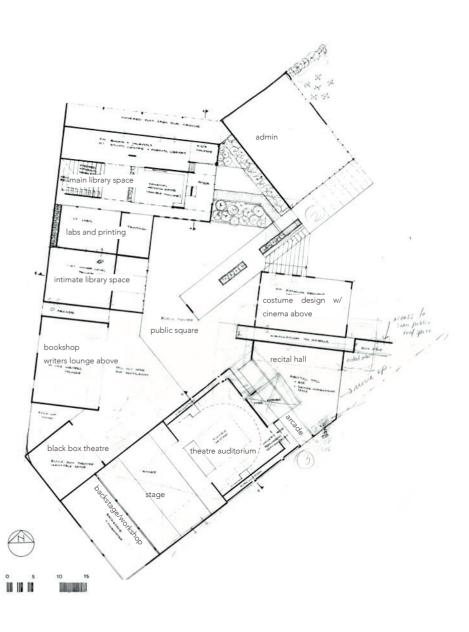


Fig. 188. Iteration IV (June). Translation of mass model into plan diagram establishing relationship between programme and space.

PAGE 147 PAGE 148



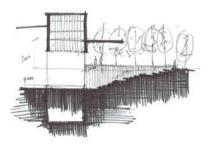


Fig. 189. Theatre diagram: scale and public interface.

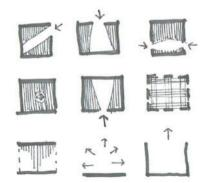


Fig. 190. Light and the contribution to spatial qualities enhancing the experience of getting lost.

### DRAWING

# Exploring space making

These images form part of the investigation of place making based on the preceding design informants.



Fig. 192. Investigating the corner on the street.

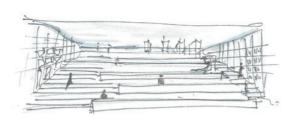


Fig. 191. Testing the manipulation of stairs into space.




Fig. 195. Library spaces



Fig. 194.A place to do nothing amongst light and plants

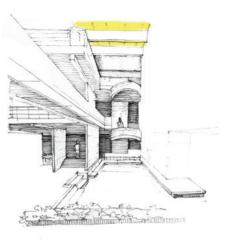


Fig. 193. Layering space in the library



# Views, light and thresholds

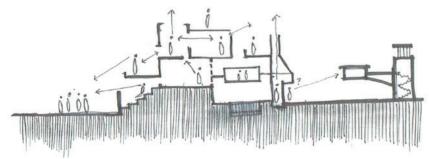


Fig. 196. The exploration of relationships in volume.



Fig. 197. A recessed realm.

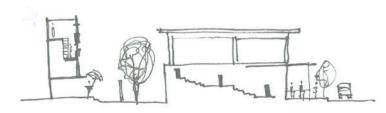


Fig. 198. Thresholds.




Fig. 199. Heavy shelter.

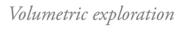




Fig. 200. Volumetric exploration of library spaces and thresholds.

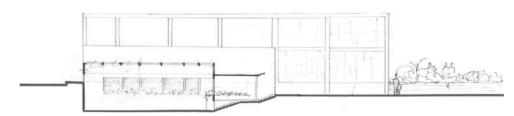


Fig. 201. Volumetric exploration of lower library offering quiet refuge.

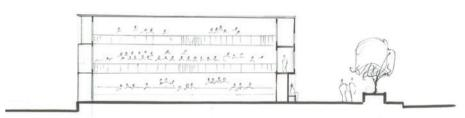


Fig. 202. Volumetric exploration theatre auditorium scale in relation to street edge.

#### 05 I MAKING SPACE

"A great building must, in my opinion, begin with the unmeasurable, must go through the measurable in the process of the design, but must again in the end be unmeasurable. The design, the making of things, is a measurable act.

[...]

What is unmeasurable is the psychic spirit. The psyche is expressed by feeling, and also by thought, and I believe it will always remain unmeasurable.

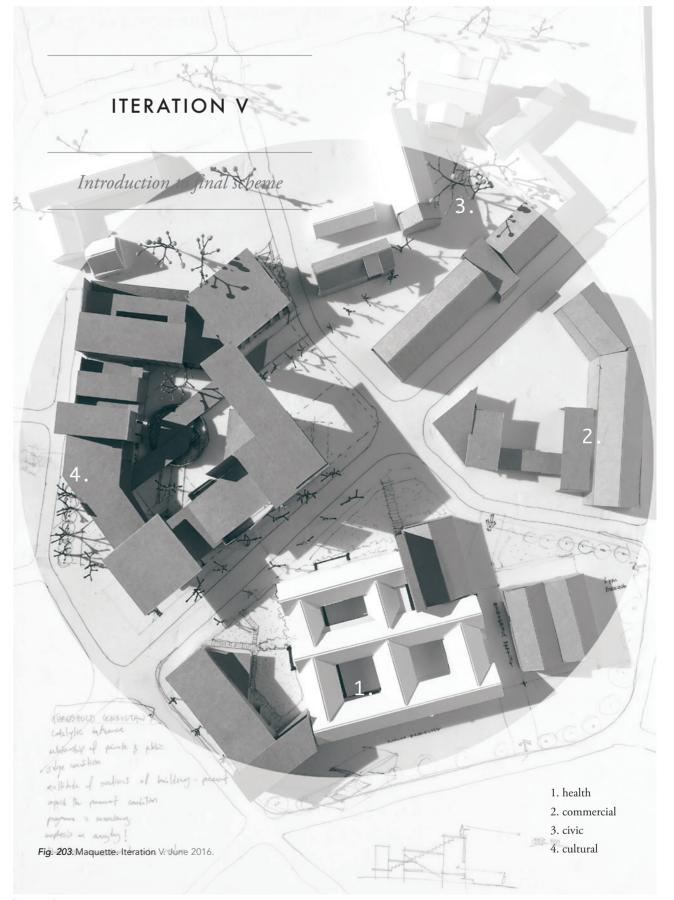
[...]

To accomplish a building you must start in the unmeasurable and go through the measurable. It is the only way you can build, the only way you can bring the building into being - it is through the measurable. You must follow the laws, but in the end, when the building becomes part of the living, it must evoke unmeasurable qualities. The design phase involving quantities of brick, methods of construction and engineering is over, and the spirit of the buildings existences takes over."

Louis Kahn (1930:11)

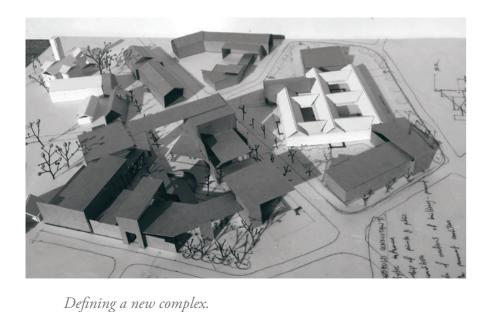
PAGE 153





© University of Pretoria







Layering space.



og space. Articulation of scale.




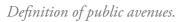
Fig. 204. Defining a new complex (June)

Fig. 205. Layering space (June)

Fig. 206. Articulation of scale (June).









Defining an entrance.



Legibility of the public entrance.



PAGE 157 PAGE 158





Prominence of social anchors.



Cutting the corner.

Fig. 210. Prominence of social anchors (June)

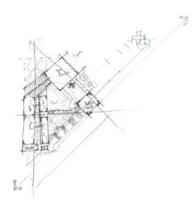
Fig. 211. Cutting the corner (June)

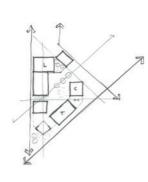


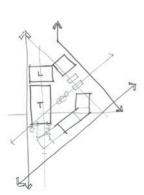


### CONFIGURATION

### Lessons from model building







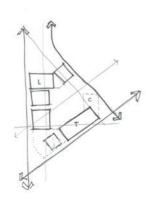




Fig. 212. Diagrammatic exploration of programmes in relationship to the street evaluating the hierarchy of activity.

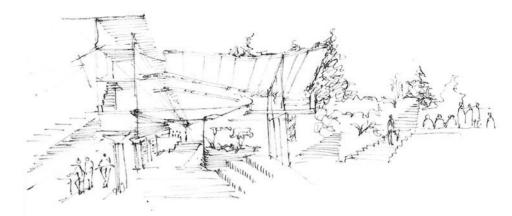


Fig. 213. Inducing slowness.

The preceding maquette exploration demonstrates the value of civic anchors in a suburban context. The public square provides refuge from the busy street. Connections are created across sites, tied together by a new surface - inviting a new *pattern of events* to occur.

The configurations explored in the diagrams on the opposite page test the value of a protected public square, responding to the programme requirements and the street edge. The street edge is defined, clearly indicating a change of pace as one enters the site.

This *slowness* experienced upon entering the campus allows the user to be truly present, attuned to the spirit of the collective. The new heart of Atteridgeville offers visitors a place to *get lost*; within pockets of familiarity, unexpected aural and visual stimuli prompt reverie, enabling the site to become a repository of dreams and memories.

The following pages develop the maquette formally through the use of plans and sections in an attempt to develop a spatial expression of the conceptual intentions.

PAGE 161 PAGE 162



05 | MAKING SPACE The plan above demonstrates the investigation of a new urban-courtyard typology. The pattern imposed onto the site is exposed in the surface treatment of the ground plane, creating routes which traverse boundaries and connect

Fig. 214. Ground Floor Plan. Iteration V (June).

experiences. These connections are enhanced

by providing space for nature, highlighting our

connection to the rhythms of the natural world.

A variety of entrances is provided, each preparing

the user to slow down upon entering the space.

05 I MAKING SPACE

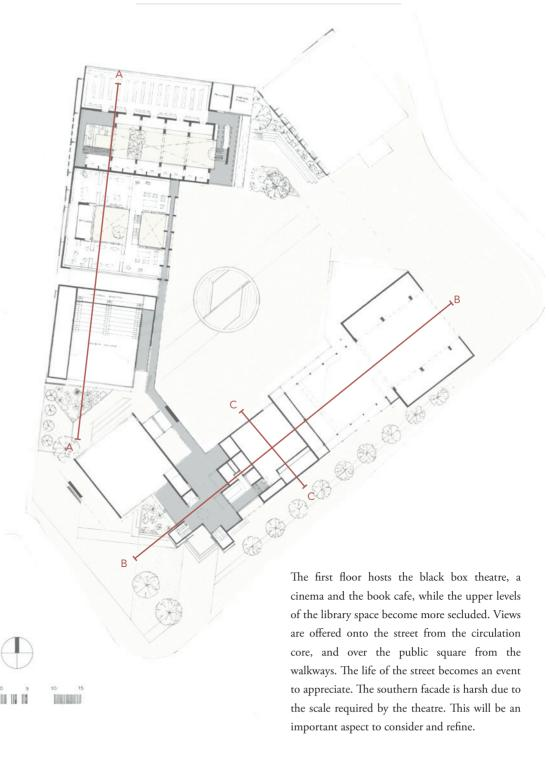


Fig. 215. First Floor Plan. Iteration V (June).

PAGE 163 PAGE 164



#### LIBRARY

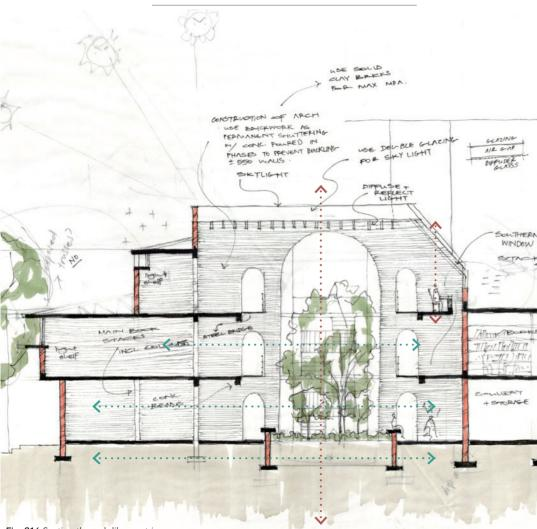


Fig. 216. Section through library atrium.

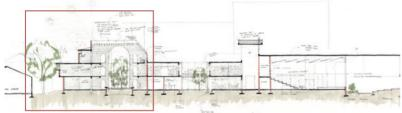


Fig. 217. North-south section from library to blackbox theatre (July).

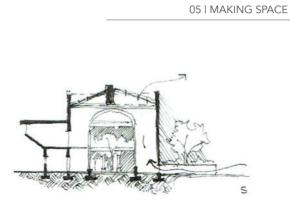


Fig. 218. Library ventilation

These images demonstrate the investigation of the library volume. The intention is to create an open, well-lit volume with a large atrium enhancing the height of the space and the connection to the sky. Views across the atrium connect users to one another and focus the experience on the tactile qualities of the space. The stereotomic mass of the masonry construction is contrasted by the emphasis on the verticality. This exploration considers skylights spanned between each arched wing (approximately five metres across). Solar heat gain is a serious concern in this regard, so double-glazing with a substantial air gap is considered, with baffled panels below to reflect and diffuse light.

Initially a concrete structure was considered. This would have resulted in a heavy, wasteful structure, and not achieve the desired aesthetic. An alternative option would be to use brickwork as permanent form-work, and the concrete would be cast in phases to prevent buckling.

The concrete floors on each level become lighter towards the atrium and de-materialise as bridges are suspended between the brick work, almost floating between openings. This reinforces the lightness and verticality of the atrium space.

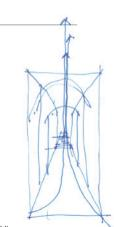


Fig. 219. Views.

To control thermal comfort, cool air is brought into the building by taking advantage of the constant temperature below ground (18°C at 600mm below ground level) using earth tubes. Openings on the northern facade will allow air to enter from the predominant direction for cross ventilation. Heated air will collect at the highest point, with controlled extraction. The thermal mass of the masonry and concrete allow for the flywheel effect. Heat will be retained in the structure and night flushing will rid the building of heat in summer, or it could be utilised in winter months. Finally, the use of a planted atrium will also aid in the thermal comfort and contribute to the overall experience.

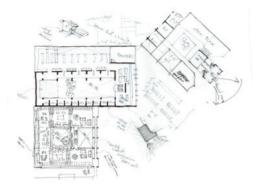
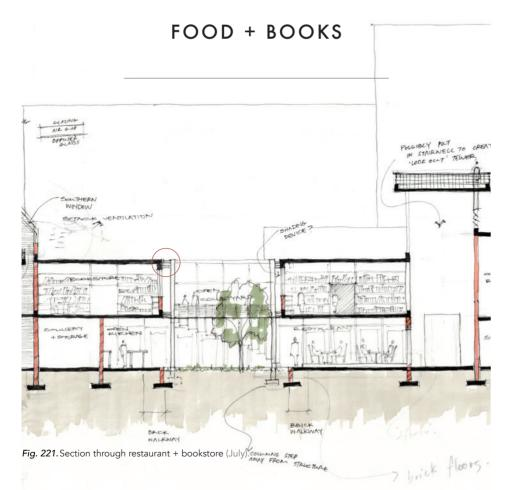


Fig. 220. First floor plan of library and restaurant.





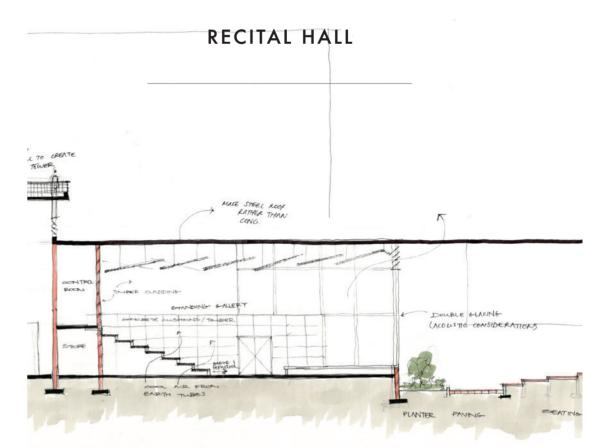
The restaurant is hosted at ground level, allowing for a direct connection to the public interface on the east. An open courtyard allows for an outdoor space, more intimate than the larger square. Similar to the library, as one gets closer to The bookshop is elevated from the street level the central courtyard space, the heaviness of the brickwork lightens through the use of concrete

columns, and this junction is highlighted. The courtyard allows for stack ventilation to occur on both levels.

providing quiet spaces with a view over the



PAGE 167



PAGE 168

Fig. 222. Section through recital hall (July).

The recital hall is a simple, rectangular space that opens into a courtyard. It is vital that the box is acoustically sound so that outside noise does not interfere with a private performance. The walls should increase to at least a 330mm cavity wall, aided by the variety of adjustable acoustic panels. Since a visual connection is desired, glazing is proposed on the southern facade. This would require at least two 6mm laminated glass planes

separated by a 150mm cavity with absorptive panels within the frame.

Side walls will host reflective acoustic panels while the back of the hall should be absorptive. The central aisle of overhead acoustic panels should be reflective and the outside, absorptive.



### **ENTRANCE**

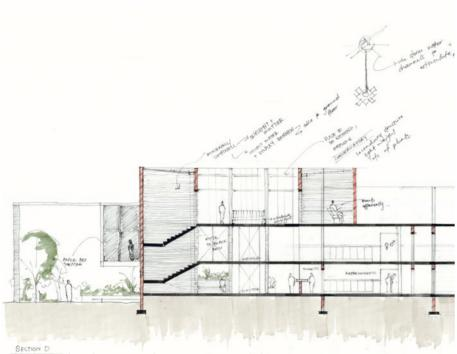


Fig. 224. Section through entrance and cinema service space (July).

vertical circulation core, again highlighting through the use of skylights. the stereotomic qualities of the masonry but using these points as lights wells, allowing the sunlight to wash down the textured walls. This space combines the very open public foyer with

The entrance on the south western corner a very public, yet contained cinema and then (Mareka street) announces a pedestrian point the writers refuge above. The design achieves the of access. This space functions as the main same principles of diverting attention to the sky

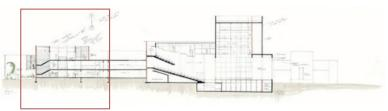


Fig. 223. Section BB. Iteration V (July).

PAGE 169

### CINEMA




Fig. 225. Plan and section through cinema (July).

The cinema requirements include a stereophonic sound system in an acoustically dead auditorium with zero reverberation. The side walls should not be parallel, which will be catered for using acoustic panelling. Thicker walls are necessary for sound isolation, rather than cavity walls. Also, corner echoes are a concern, and will be resolved through the use of an appropriate material, for example carpeting.

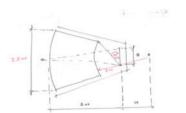



Fig. 226. Cinema requirements.





#### THEATRE

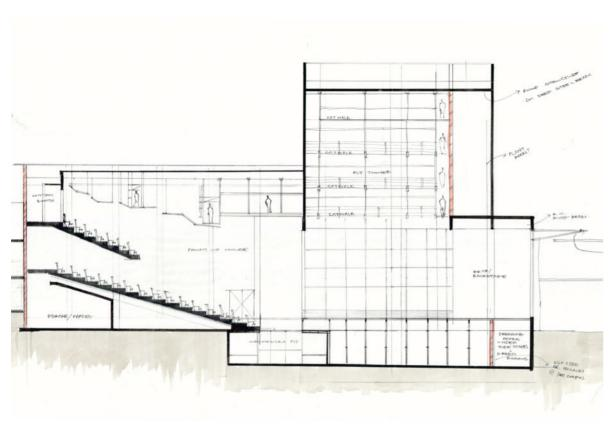
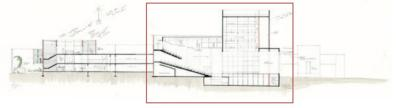


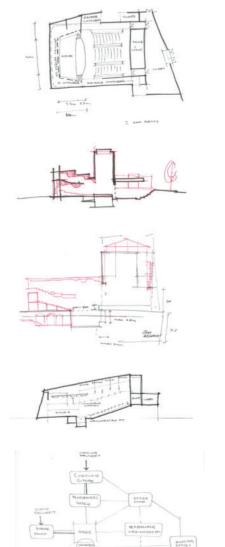
Fig. 227. Section through theatre (July).



PAGE 171

Section BB. Iteration V (July).

Fig. 228. Exploration of theatre configurations and basic requirements.



Theatres of this scale require substantial facilities to ensure traveling performances can use the space adequately. One of the main requirements for a versatile theatre which could accommodate opera, music, dance and drama, is the stage size and proscenium opening. This needs to be supported by a flytower of at least 2.5 times the height of the opening. The proscenium opening is 7 x 13m, with a stage of 7 x 14mm, flanked by two side stages and a small rear stage.

Various configurations were considered with regard to the stage position. It was decided that the stage should open into the public square, thus a closed back stage was not an option. These spaces have been moved into the basement level, flanking the traproom. The massive flytower requires a large superstructure that allows for maximum freedom to avoid interruptions on the stage. A concrete structure has been chosen, using ring beams to carry the walls with tie beams in between.

330mm cavity walls have been considered with solid timber doors at the sound lobbies. The acoustic considerations will utilise the absorptive qualities of the face brick walls in conjunction with acoustic panels. The underside of the raked seating will be treated to absorb sound.

Thermally, a hybrid system has been considered to reduce the load and reliance on mechanical systems. This is dealt with later in the document.



## **PERSPECTIVES**







Fig. 233. View of the square and restaurant.








Fig. 232. Library entrance.





#### FINAL SITE INTENTIONS

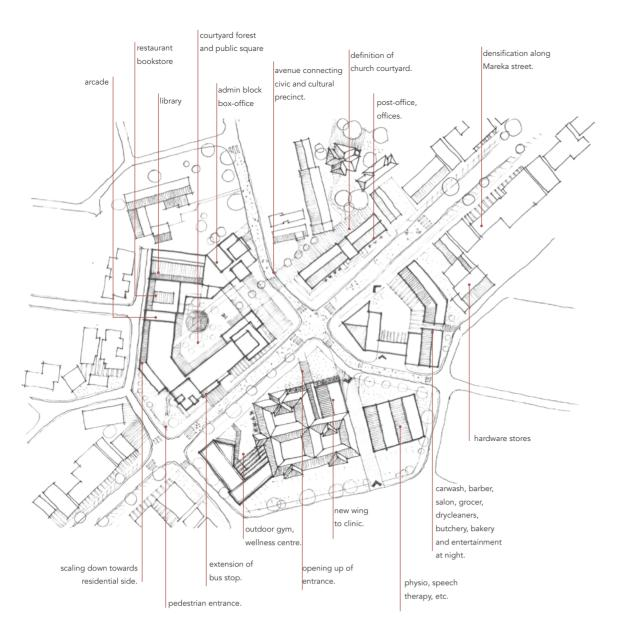


Fig. 234. Site intentions refined - larger square (Sept.).

### REFINING EDGES

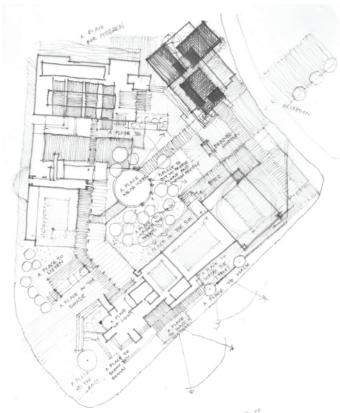


Fig. 235. Site intentions - refined edges (Sept.).

The diagrams on this spread illustrate the refining of the site intentions. At a large scale, it is envisioned that densification of the square, definition of the separate quadrants, and articulation of public space will encourage growth along the main street, connecting Ramohoebo square to the larger south-western node and W.F. Nkomo to the north-east.

At a smaller scale, the relationship between the street edge and building were interrogated and manipulated to strengthen the conceptual intentions and vision intentions of Volume I, in response to the three themes: activity, interface and connect.

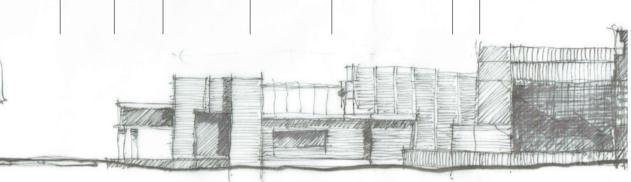
The restaurant was pulled out into the public square, routes beside programmed spaces were widened to create opportunity for pause, the bus stop was accentuated and the route along the southern facade was defined with vertical articulation and surface treatment. The open corner to the south is enhanced by planting and the avenue to the civic precinct is highlighted.



#### THE STREET

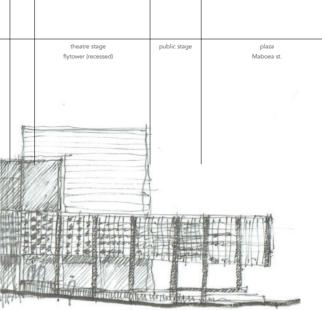
### Designing elevation











The southern facade on Mareka street hosts the most selfish programmes: the theatre and cinema. Both programmes require large volumes and solid exteriors due to the 'black box' nature of the activity within.

To address this issue, the modularity and human scale of the brick module was exploited. The articulation of the facade reduces the perceived scale. Stepping back of larger portions, the flytower especially, ensures one is not confronted by the tower whilst walking beside the building. The circulation of the theatre auditorium is exposed on the south to create a visual connection between the passer-by and audience member for a moment.

Trees are proposed to line this avenue, bringing down the scale and contributing to the experience and combat the heat island effect. Ceramic tiles or glazed bricks are introduced to break the vast wall of brickwork, introducing colour and reminders of internal conditions. The movement of water from the roof to the street level is highlighted to begin the relationship with water across the site.

Despite these considerations, the structure appeared too heavy. The second elevation explores breaking-up the structure further through the introduction of a pergola structure. The bus stop is enlarged the bus stop to accentuate pause spaces along a route. This iteration is unsuccessful and will be explored further.

PAGE 177 PAGE 178






Fig. 239. Carlo Scarpa's Brion Tomb, 2013.

#### **AUTHOR'S NOTES**

I have been fascinated by Scarpa's architecture from the moment I saw a photograph of the water feature at the Brion Tomb (Figure 238). I then lost myself in Scarpa's world of intricate detailing. Although I still find it impossible to comprehend his work, despite numerous visits to his projects, I continue to be inspired by the art of putting things together. The layering, material palette, complexity and magnificent composition allows me to get lost and feel connected at the same time. There is a familiarity in his work.

The intention is to learn from this master and devise similar techniques to create connections across the site and create the same magic Scarpa seems to so effortlessly create.
















Fig. 242. View of the library from the garden, Wright & Wright.

#### WRIGHT & WRIGHT, 2020

LAMBETH PALACE LIBRARY EXTENSION

PROGRAMME

FORM

PRECEDENT

Wright & Wright's proposal for the first new addition to Lambeth palace, one of the United Kingdom's oldest libraries. The historic home of the Archbishop of Canterbury, the Lambeth Palace Library has had a publicly accessible collection since 1610. This library is the main archive for the Church of England and is the second-largest collection of religious texts in central Europe after the Vatican (Winston 2016).

The project is described as "'an occupied wall' with an eight-storey tower at its centre." The red clay brick structure pays homage to the surrounding Palace buildings which forms a screen enclosing a pond, and protects the garden from pollution and traffic noise. The top of the tower offers views towards the Palace of Westminster while the main public reading room faces outwards towards the palace's gardens. Large areas of glazing allow for maximum natural light (Winston 2016).

PAGE 185



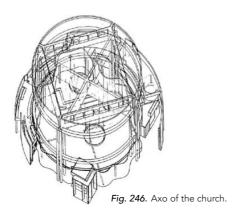
05 I MAKING SPACE



#### **AUTHOR'S NOTES**

Wright & Wright's design displays a sensitivity to context despite the large scale required for the library addition. The use of face brick creates a monolithic structure but the articulation of the surface through the manipulation of brick courses breaks the facade into smaller portions. The lighter elements hosted at the top of the eight-story tower allows the structure to de-materialise as your eye follows it skyward, creating a beacon of light.

The architects argue that libraries will continue to be valuable spaces in cities despite the rapid pace at which technology develops. They describe libraries as the new 'cathedrals' of the city (Winston 2016). It is a reminder that cities and spaces for the everyday city-dweller should remain a priority.



# KAMMEŸER, ROZENDAL, CARTER-BROWN THE CATHEDRAL OF THE HOLY NATIVITY, PIETERMARITZBURG, SOUTH AFRICA

The national competition for the design of the Cathedral Church of the Holy Nativity in Pietermaritzburg was won by Heinrich Kammeÿer and Norbert Rozendal. The cathedral was required to bring together the High and Low Churches of St Peters and St Saviours. The design considered an entire cathedral complex including worship facilities and supporting programmes which were required to respond to the pedestrian walkway and the unbuilt shopping mall. It was vital for the cathedral to be integrated into the urban fabric and respect the existing architecture (Theron 2015: 50-2).

Considering the vast scale of a cathedral - a large, mostly empty space, it is given back to the people in the dense fabric of the city. The structural solution responds to the intention of creating a 'container' - a large brickwork 'drum' is carried on heavy concrete beams - a square inside a circle providing a unified, free volume below. "The geometric purity and simplicity of the drum, gives way to an increasing complexity as one moves towards the outside: a transition of space and symbol." (Theron 2015: 52).

Theron (2015:52-3) describes how the structure carrying the roof becomes part of a universal language. The cross makes reference to religious symbolism, but spatial orientation as well (the four cardinal points) while making reference to St Peters and the street. The architects not only acknowledge the spiritual connection, but also the Cathedral's connection to it's human counterparts and context.

Each time a person visits the Cathedral, they are made aware of the climate which is a part of a higher order. Light is used to emphasize the separation of elements. Windows are purely to modulate light, this modulation becomes an expression of the window itself: the aesthetic lies in the making. (Kammeyer quoted by Theron 2015:53).

Theron (2015:52-4) explains how Rozendal and Kammever explored detailing to heighten the experience of visiting the Cathedral. The intention was to communicate the human scale through detailing and also making the various parts or forms of the Cathedral visually obvious. The structure was to be read as a complete experience rather than just a supporting element. To achieve this, the columns step away from the wall, and each subsequent layer is treated independently: the walls, beams and balustrades.

> A centre is created for the convergence of a diversity of values and influence (Theron 2015:55)

The theme of hidden spaces or "spaces behind" is repeated throughout the Cathedral complex suggesting that there are hidden spaces revealed only through exploration. The roofscapes, walls, fenestration and structure hint of this. The garden and sky are revealed, suggesting an extension of the architecture. Even the building is revealed bit by bit.



Fig. 250. Courtyard.







Fig. 247. Stairway Fia. 248. Thresholds. Fig. 249. Rhythm. All photos by Theron & Kammeÿer. 2015

#### **AUTHOR'S NOTES**

Theron exposes the sensitivity and control adopted when responding to a highly symbolic and spiritual programme. The cathedral's requirements with regard to scale were achieved by manipulating materials, structure and light to ensure a human scale, in a super human-scale structure. The result: awe-inspiring volumes making reference to the spiritual and physical world. The cathedral does not function as an isolated object in space, but makes a contribution to the community through well designed intermediary spaces. When considering public spaces and public buildings, which are vital in our developing cities, this Cathedral offers many valuable lessons.

PAGE 187

0