


DESIGN D







EVELOPMENT

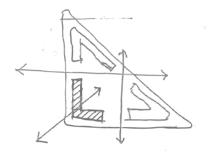
Exploration of ideas, concepts and themes

- > Urban relationships_
- > Design concepts + themes_
- > Develorment timeline_




>site plan_

- Integration with surrounding functions



- Tram stop to increase pedestrian traffic on site

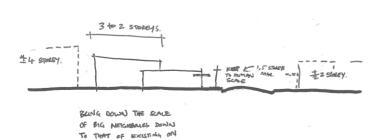


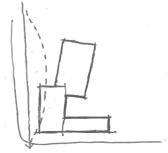
- ALLOW FOR ACCESS
 - THROUGH BUILDING
 - 1. CONVENIENCE
 - 2. TRADE
 - 7. AWALENESS

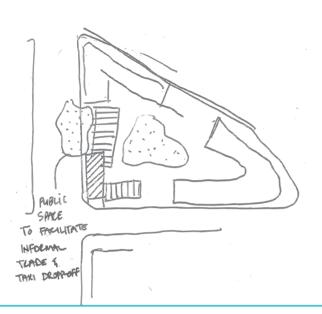
CREPTION OF PUBLIC SQUARE THAT LINKS TO OTHER ACCESS ROUTES SEE GRP FRMWK.

opposite GENER.

- Response to surrounding buildings - Continuation of pedestrian movement





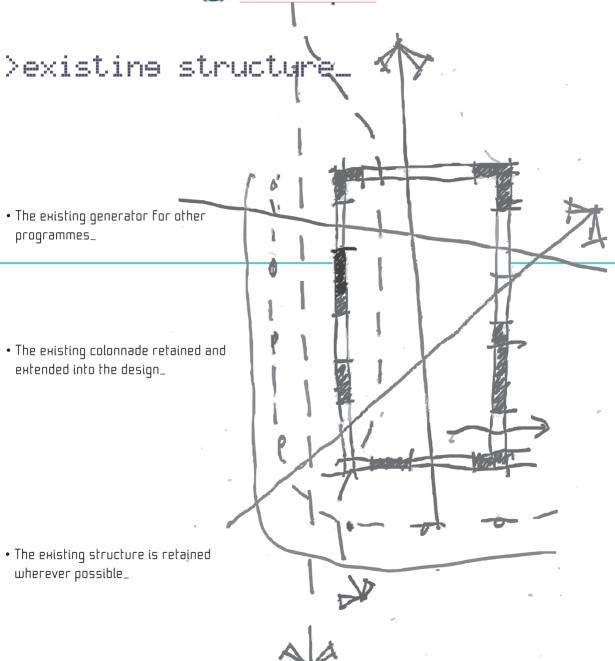


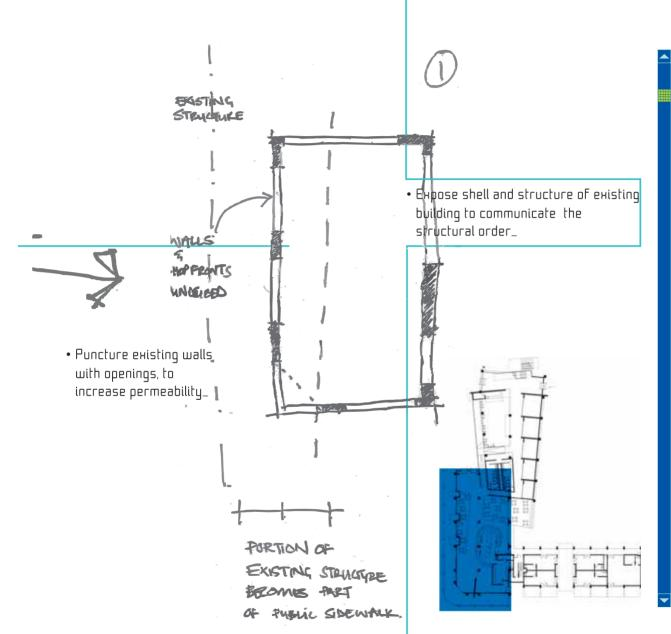
>>Create a hierarchy of public spaces_

The design aims to create space that can be used by the public. The public square is the most obvious way of achieving this objective, and it opens up the site to pedestrian activity. On the square, changes in level and floor finishes are introduced to the user, and different views frame the development.

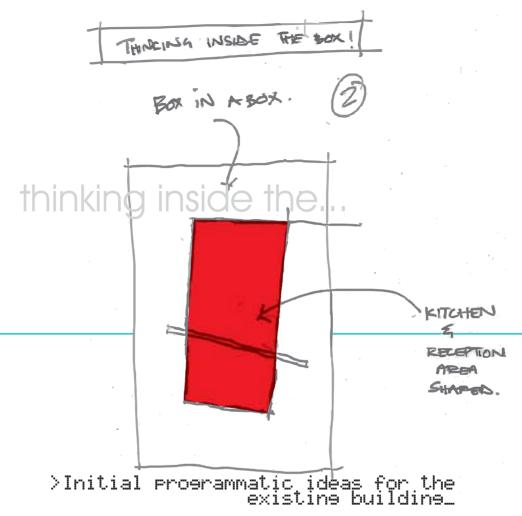
Along the west and south facades the design incorporates existing uses. An enlarged area for taxi pick-up and drop-off activities together with informal spaces for trade is, envisioned. These spaces are defined in such a manner so as to allow high levels of interaction with the street.





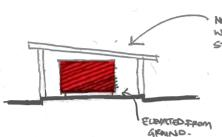




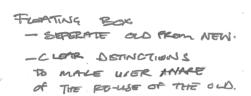


- Reception_
- Coffee shop/ bar/ etc._
- Public access from Prinsloo street facade and into proposed square_

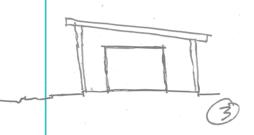





NEW STRUCTURE, WITHIN EXISTING STRUCTURE.



CD ADAPTABILITY ?





>Materials_

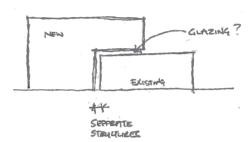
- Contemporary materials_
- Glass-reinforced plastics/ polycarbonate_
- Steel_
- Aluminium_
- Concrete_
- Existing materials are retained where possible_



>dimital media school and .exhibition space_

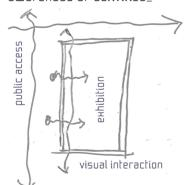
- .To showcase digital media and technology_
- .To promote awareness of technology_
- .To educate_
- .To involve_

.New to be seperated from existing_

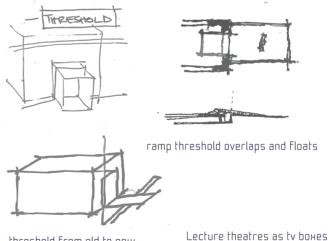


thinking outside the...

Internet cafe and exhibition area to be integrated into one space to facilitate awareness of activities



.Public accessibility and visibility from exterior_



threshold from old to new Lecture theatres as tv boxes allowing visual interaction from the outside:

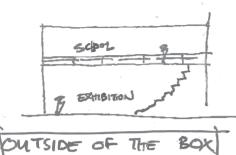
lecture

lecture

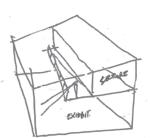
lecture

exhibition

.School accommodation on upper floors_

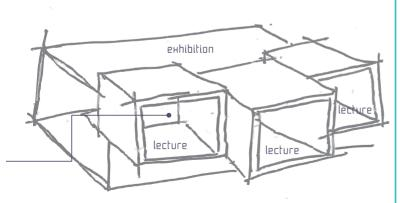


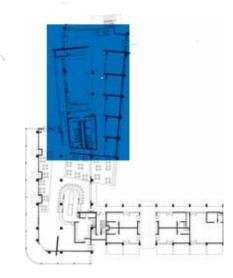
.School to overlook exhibition area_



- •3-4 lecture/classrooms hosting 20-40 students each_
- •A multi-functional approach, allowing spaces to be used as studios, labs, discussion areas, etc._

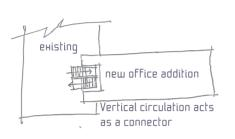








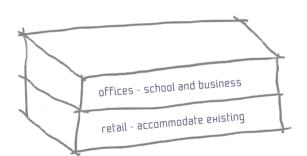
>offices and retail component_

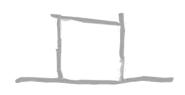


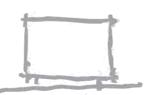
.Retail space on ground floor to accommodate existing retail Functions_

.First floor to accommodate offices for school, as well as extra offices providing rental income_





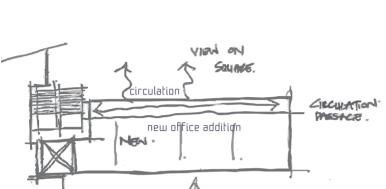


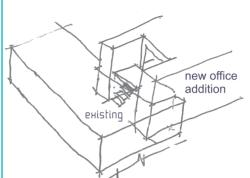


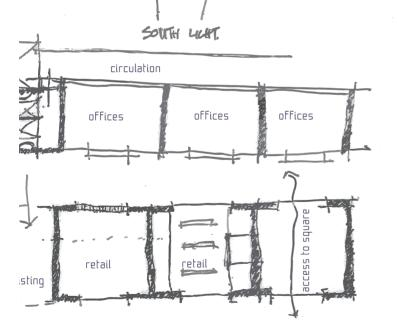


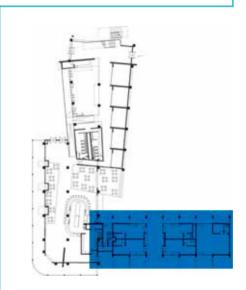






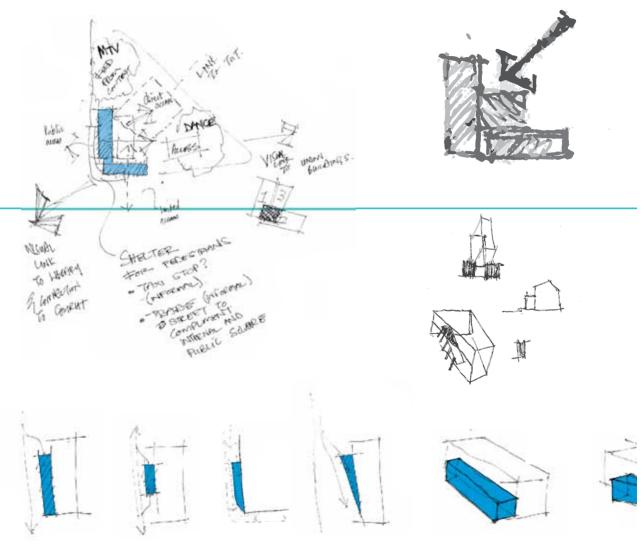






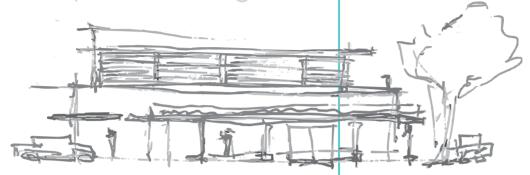


>02_05_07_



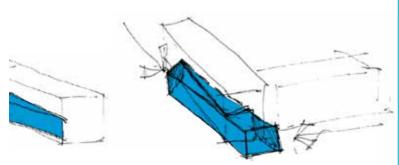


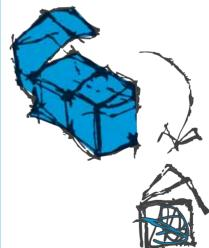
conceptual massing from Prinsloo street



7_14

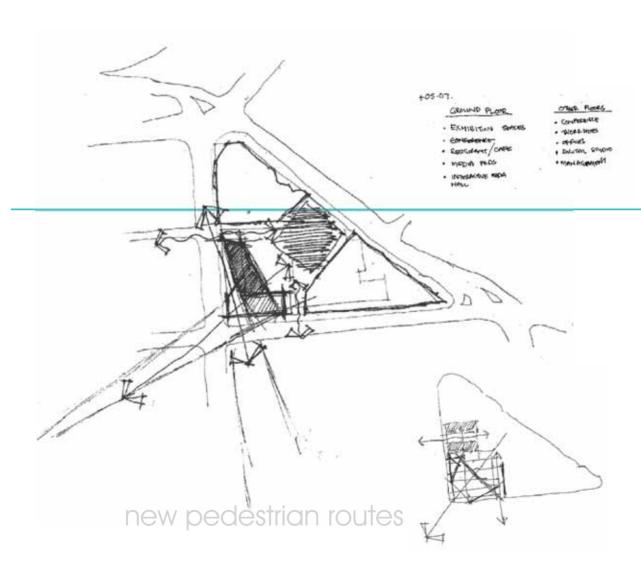
articulating pedestrian flow






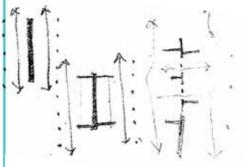


>04_05_07_

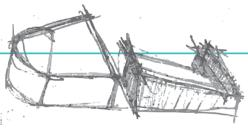


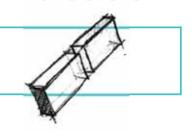


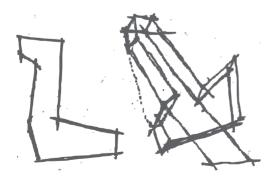


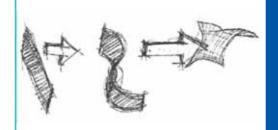


structure



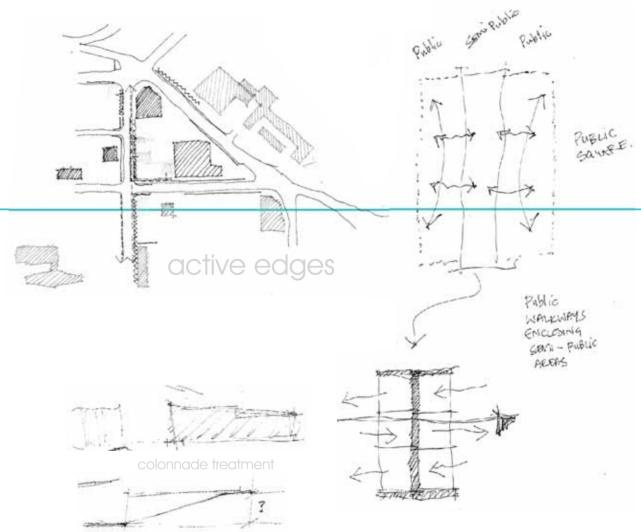


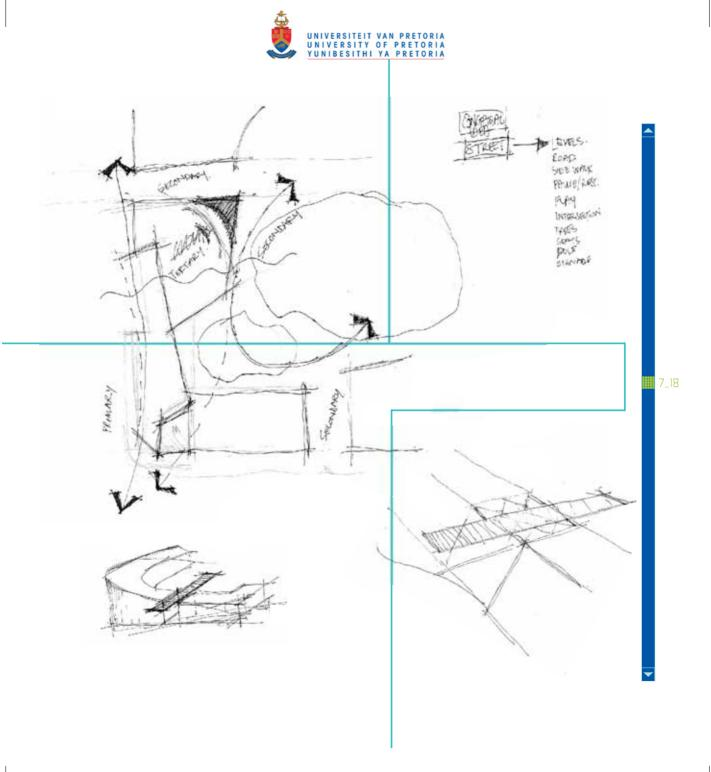






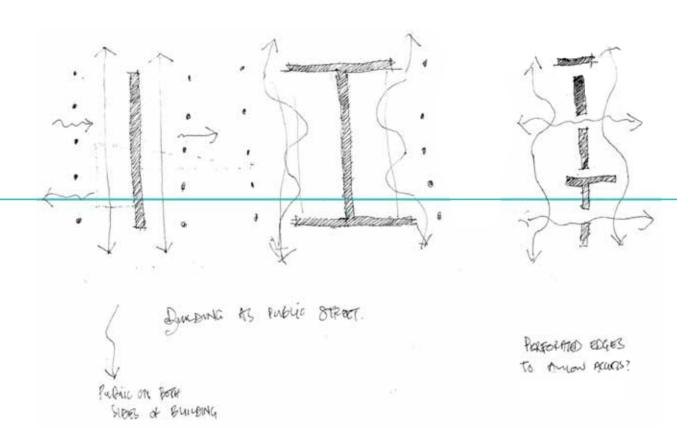
>09_05_07_





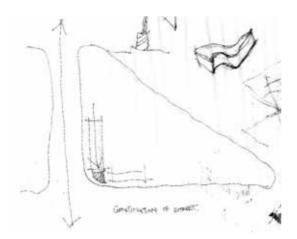


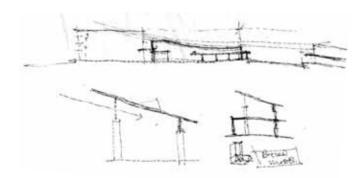
>14_05_07_



continuation of street.....





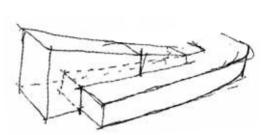


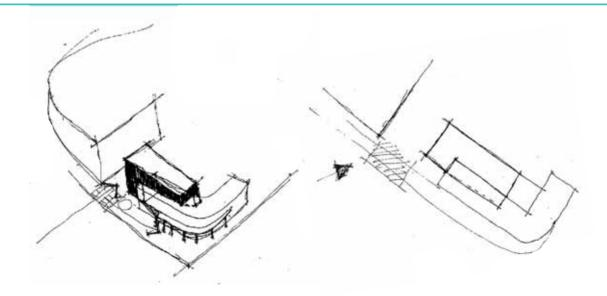
building as street



>20_05_07_

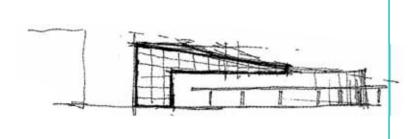
facade treatment

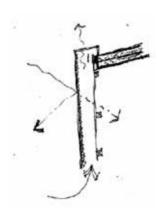


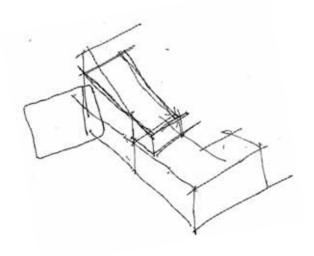


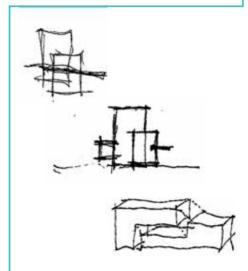
massing and volume





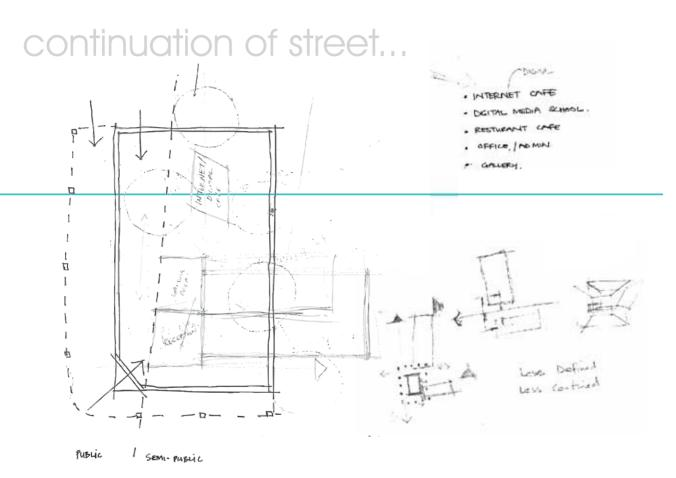






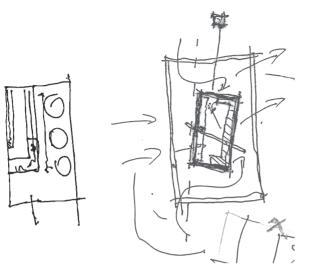


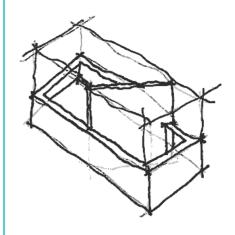
>28_05_07_

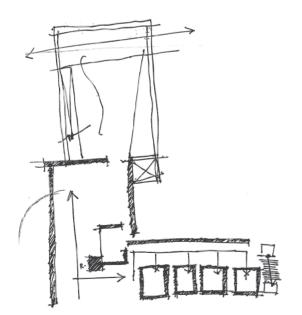


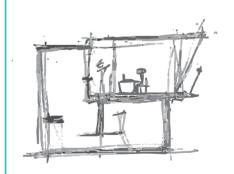
...public flow through building



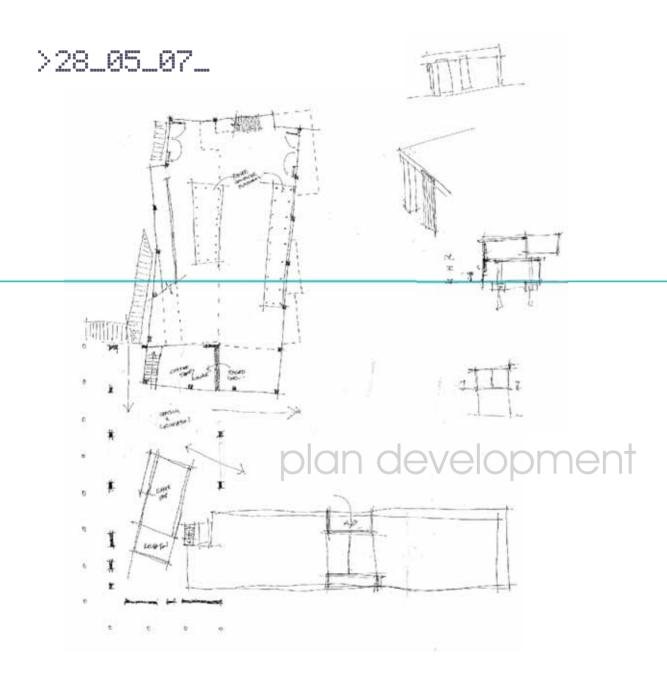




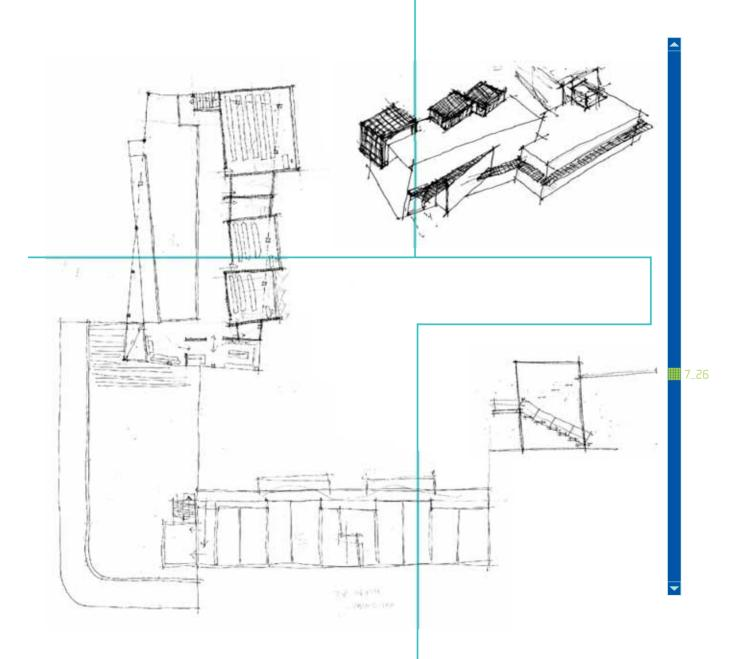






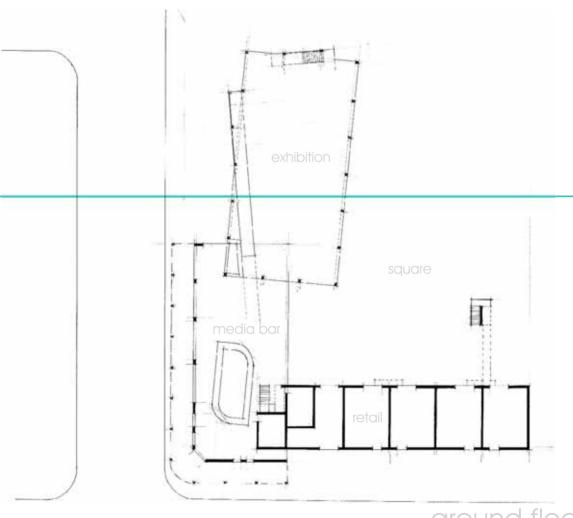






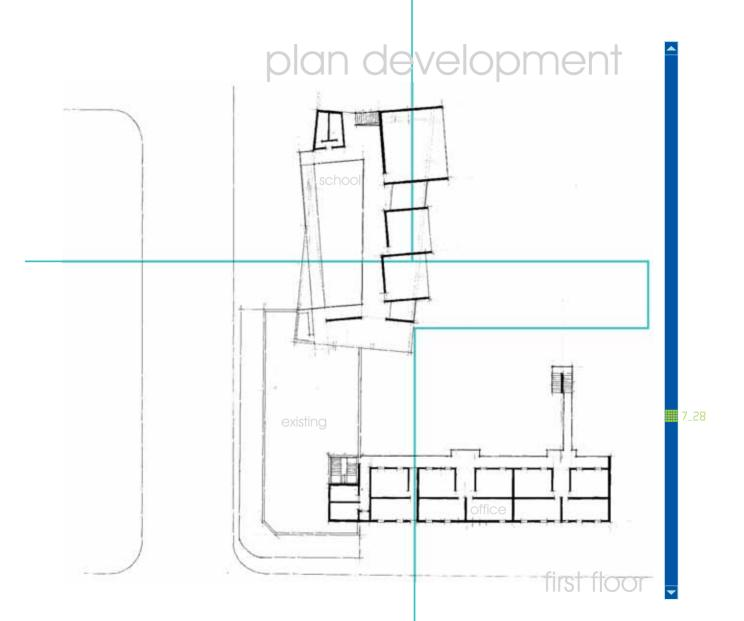


>04_06_07_



ground floor

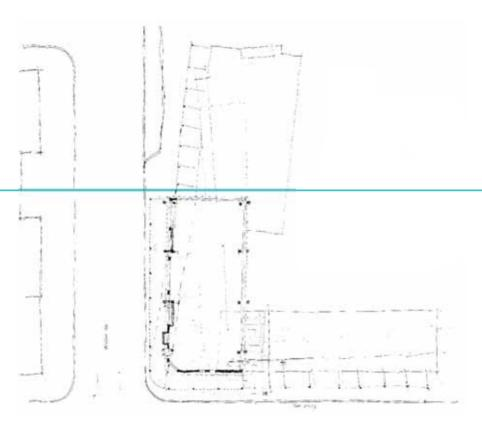


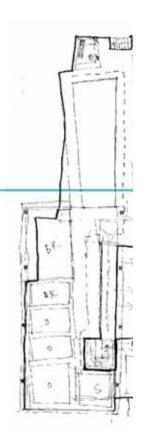


current 007 Design Development 08 June 2008 01:58:49 AM



>28_05_07_

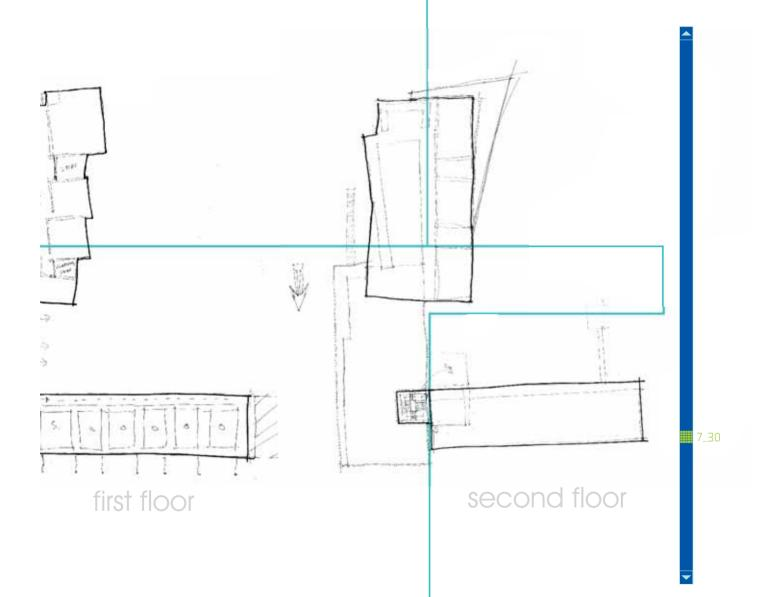




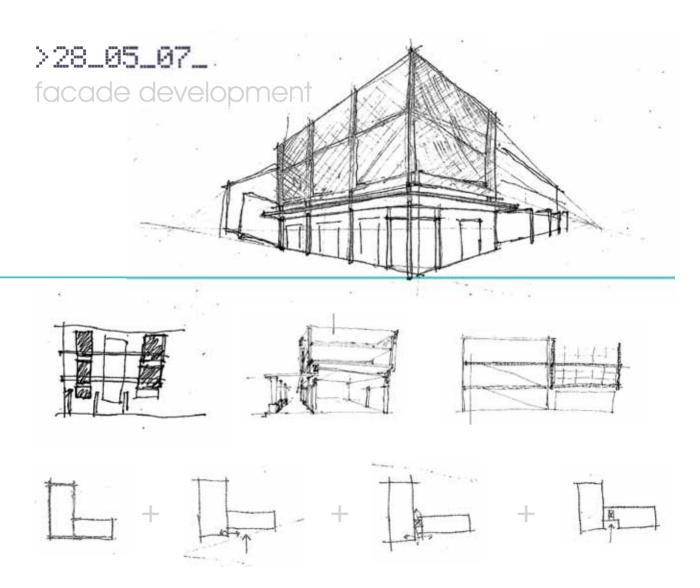
ground floor

plan development



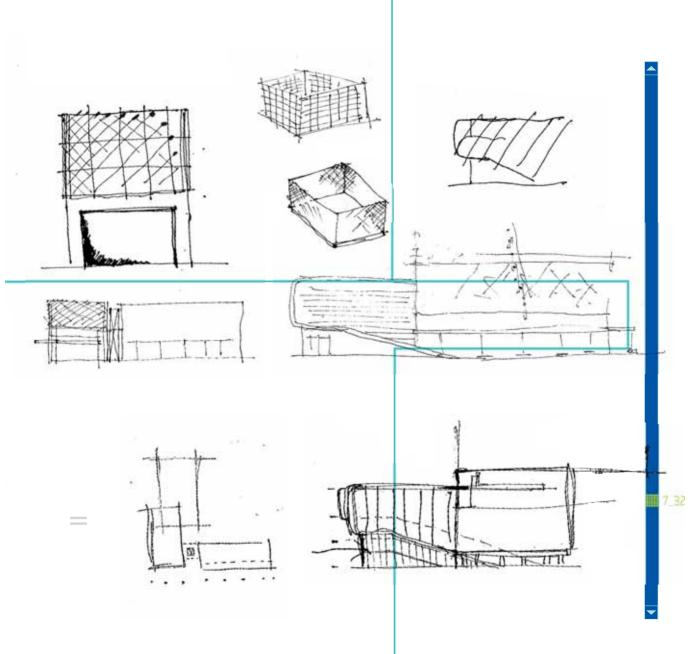






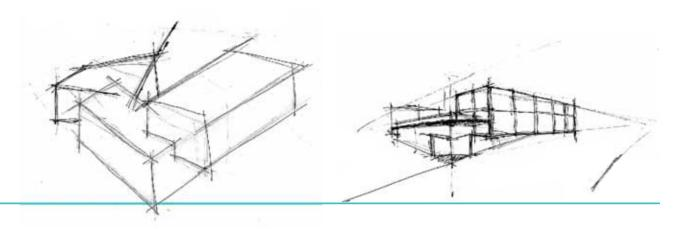
plan development



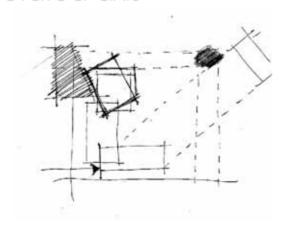


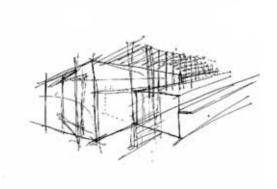


>28_05_07_



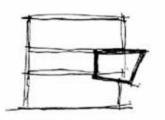
rotated axis







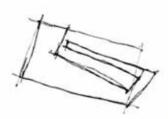
sectional layering



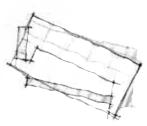


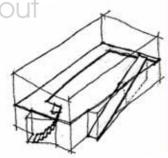


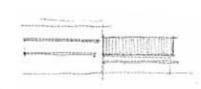


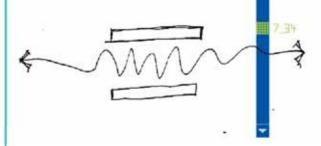






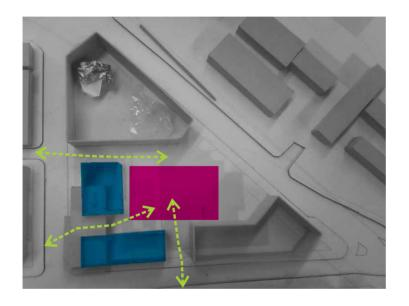










>concept model 001_




urban response



building connec



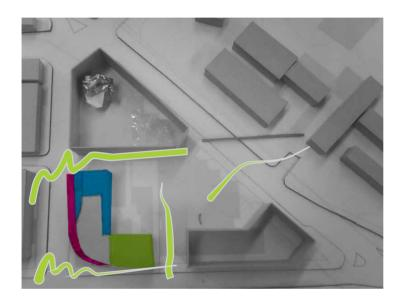
ections




colonnade



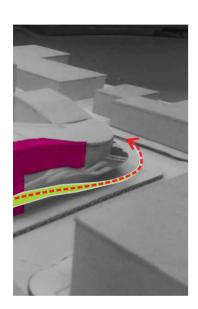
>concept model 002_




urban response



building set bac flow

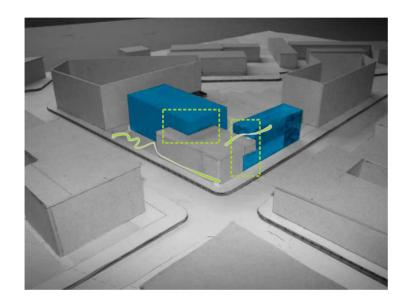





ck to increase continuation of colonnade



>concept model 003_




articulation of connections



public space a



and routes



public square