



169 / 169⁹/

169 /

© University of Pretoria

This chapter discusses the technical resolution of the design based on the theoretical and programmatic requirements. The technical concept underpins all tectonic decisions regarding structure, materiality, systems and technology.

. . .

Thresholds are spatial components of landscape and architecture that provide integrated, subtitle, and complex transitions through landscape and architecture (Dee 2011:69). This chapter aims to translate the theoretical and design intention into a coherent technical resolution. The technical concept underpins all technical design decisions regarding the structure, materiality, systems and technology. The application of environmental strategies and passive systems is discussed as it relates to the building and its surrounding context.



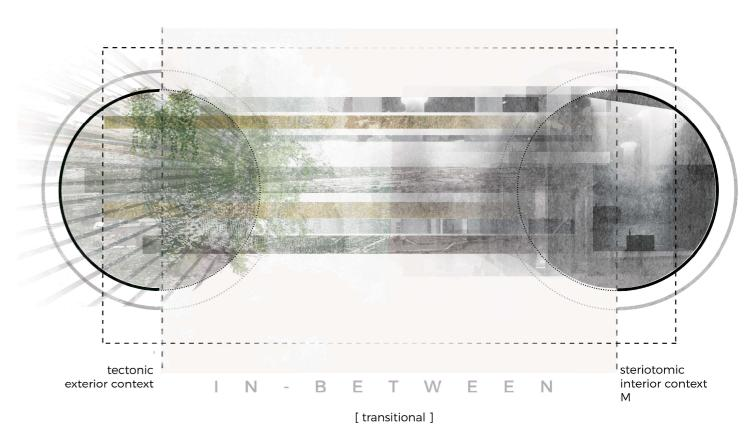


Figure: 7.1: Conceptual diagram of tectonic intention (Author: 2018).

TECTONIC CONCEPT

The technical approach is rooted in the theoretical background as it echoes the primary consideration of the design, which considers the threshold conditions. Framed within the themes of liminality, as suggested by Van Gennep (1960), the symbolic value of the rites of passage represents three stable states: the state of separation, the state of transition and the state of integration. The first (separation) and the last (integration) are considered to be two distinct opposites. The structural investigation, based on the theory, aims to resonate with a similar theoretical premise within the field of architecture. German architect, Gottfried Semper (1803–1879) in his book

'Die Vier Elemente der Baukunst' (Four Elements of Architecture), argued that architectural composition can be divided into two distinct opposites: the stereotomic and the tectonic. The stereotomic relates to solidity and the tectonic defines dematerialisation (Semer 1995:3). Kenneth Frampton (1990) best defined the stereotomic and the tectonic. According to Frampton (1990:518) the inherent opposites in architectural materiality are cosmological opposites of each other, where the tectonic symbolises the sky and the stereotomic the earth.

The technical concept therefore considers the tectonic and stereotomic within the themes of liminality in order to define each state. In the design the state of separation (beginning state) is represented by the tectonic, the state of integration (final state) is represented by the stereotomic and the state of transition (in-between state) is represented by the relationship between the two opposites of the tectonic and the stereotomic. The adaptive re-use project of the water reservoir utilizes the main architectural elements of the granolithic concrete basement floor with the monolithically cast concrete walls, the concrete roof and concrete columns as the primary

structural elements which provide the context to define the stereotomic. Through this understanding of the typology of the stereotomic, an appropriate typology for the tectonic language, as the state of separation can be established. The use of steel, timber and organic shaped rammed earth walls is chosen to express a 'lighter' typology.





STRUCTURAL INTENTIONS

The structural intention is seen as an extension of the design concept.

The reuse of an existing structure as a transition device allows movement, change and conversion of the elements within and moving through the building.

The structural qualities of the adapted building harness attributes of both the original and the new.

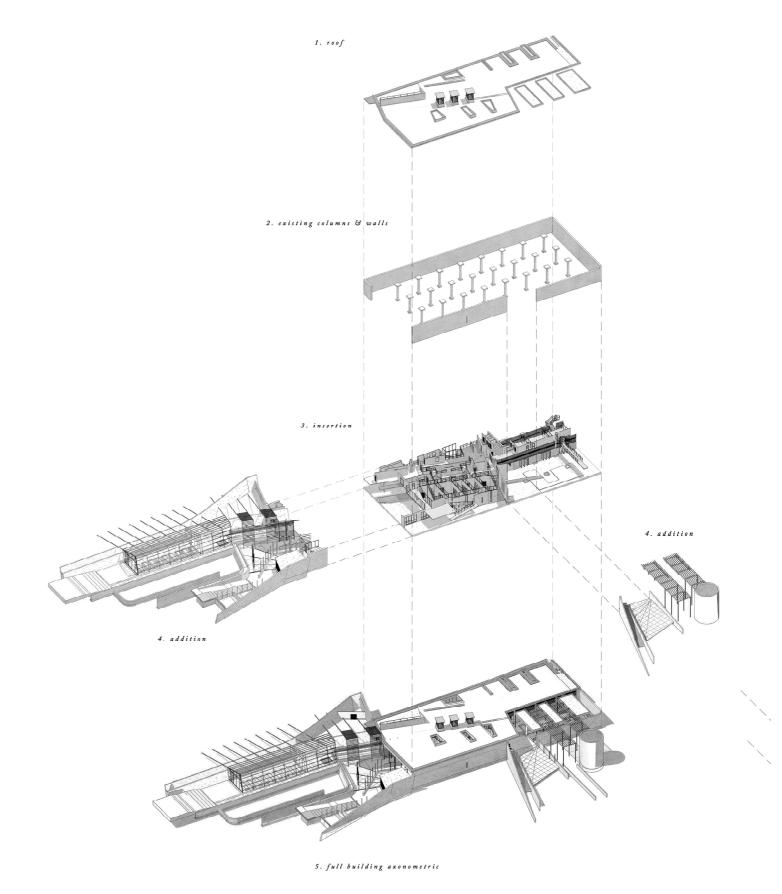
Furthermore, the project utilises adaptive spatiality though architecture of the monolithic, flat and enclosed structure to

transition to a lighter and 'open' structure.

The adapted Magalies Reservoir now has a series of public and recreational spaces at the lower level, that of the original basement floor. Also on this level, a series of water channels reinstates the original function of the building. Though a process of natural filtration systems, the water channels suggests the circulation and separation of public activity and private activity of the building.

ROLES

Tectonic = (state of separation) [preliminal]
Stereotomic / Tectonic = (state of change) [liminal]
Stereotomic = (state of integration) [postliminal]



AXONOMETRIC

axonometric diagram highlighting key parts and responses to existing water reservoir

Figure: 7.3: Axonometric: Structural Intention (Author: 2018).



MATERIAL PALETTE

The material palette responds to the qualitative and quantitative attributes in order to satisfy the experiential and functional requirements of the scheme.

As part of the tectonic concept, a robust material palette of three materials for the eastern chamber of– steel, aluminium and concrete as contemporary partners of the historic concrete was chosen to match the stereotomic aesthetic.

In contrast the western chamber of the host three lightweight roofs floats above the entrance leading to the original basement floor. The entry points to the reservoir are guided with organically shaped landscape walls feeding from the surrounding landscape. The rammed earth walls from reclaimed earth in combination with indigenous planting soften the approach to the structure. A lighter quality of steel and timber were chosen for the tectonic language of the western chamber.


The reservoir roof blends in with the surrounding landscape with the simple gesture of a gently inclined grasses plane with indigenous species.

Tectonic = timber + steel + new concrete (state of separation) [preliminal]

Stereotomic / Tectonic = existing+ new concrete + timber (state of change) [liminal]

Stereotomic = existing concrete (state of integration) [postliminal]

 $\frac{177}{177}$ /



177 /

© University of Pretoria



WATER

Water in this scheme is a main agent for in the design. The integration of water harvesting, filtration and circulation though the building enhance the architectural experience through the regenerative and corrosive qualities of water. Furthermore, the sensory experience of water is expressed within the circulation of people and processes in the building. The synergy of water and energy systems in the building is seen as an extension of the project concept. Water and energy systems are combined in the transitional moment of the distilling of plants to essential oils.

The primary system in the building Is water specifically the circulation and treatment of water.

This system of water in the building can be explained though the water diagrammed. The on-site treatment of surface runoff to usable and potable water is understood though using the Advanced Grey water treatment (AGT) system .

> WATER DEMAND

- a. Grey water
- Flushing of toilets

b. Potable water

- Essential oil Distillation
- Restaurant
- Hand wash basin
- Washing of vegetables and herbs.

Potable water is required for the essential oil distillation process as well as domestic use in the kitchen and hand wash basins. Rainwater is collected

and stored in a tank, where it moves though a sand filter system, then though a UV treatment and into a clean water storage tank for domestic use. The water for the essential oil distillation process is stored on the mezzanine level as the system does not require a lot of pressure.

Grey water is recycled from the hand wash basins in the building and cleaned through the constructed wetlands in the building.

Blackwater and other water that cannot be recycled cannot be reused as grey water, will be sent into the municipal sewer system.

> WATER HARVESTING

The storm water management plan includes the harvesting and filtration of rainwater, which will then be used in the building for domestic and production purposes.

Rainwater is harvested from the surface runoff from the South sloping mountain hill. The northern retaining wall of the service yard is designed as a berm wall (point B) with a constructed swale for storm water harvesting. Excess water at this point will overflow as runoff into the street and handled as storm water. From B water is fed into the system, where it is throttled (allowing a maximum and controlled amount of water flow).

The water then flows into the Stack Bio-filter (sand filter) that removes the organic and degradable wastes. Between B and C the water is used for the greenhouse, and fruit orchard, then the runoff is still collected and pumped back into the biofilter.

The bio-filter uses bio-reactors containing living material to capture and biologically degrade pollutants) From the bio-filter, water is purposed into

the Multimdia Filter at point D - the multimedia filters have different media of: plants and reeds and fish and sand that are used to filter the water.

At point E the effluent then enters a deep bed multimedia filter to remove the very fine particles and organic materials.

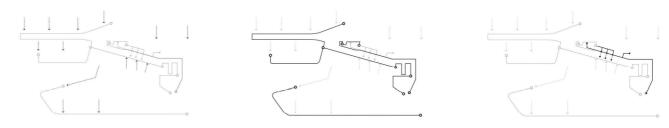
From there the water is now treated where it can now be used as grey water but t is not yet potable.

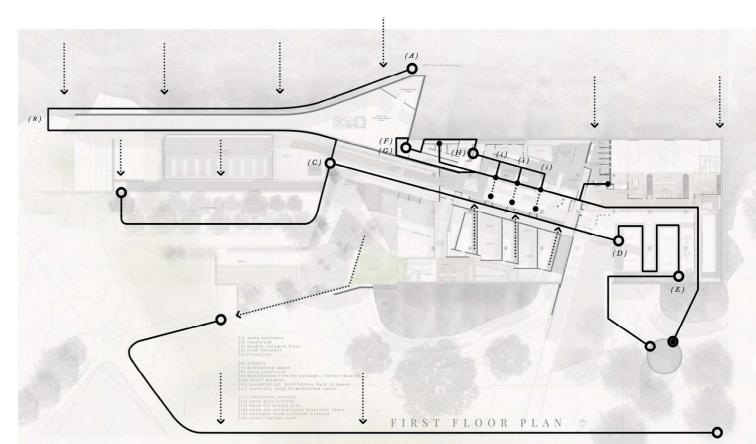
From the storage point the treated water can be used. From this point the water can be pumped back into the building where it then meets the uv and chlorine filter at point F. Here the water the flows to the granular Activated carbon Filters to remove dissolved organic materials ad dissolved salts. This system and the uv filtation system is located in the mechanical room on the ground floor.

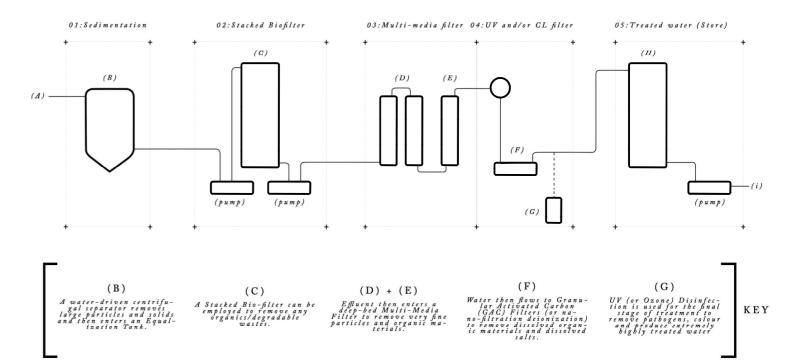
The potable water is then pumped to point H which is a storage tank located on grade of the existing roof.

SYSTEM: WATER

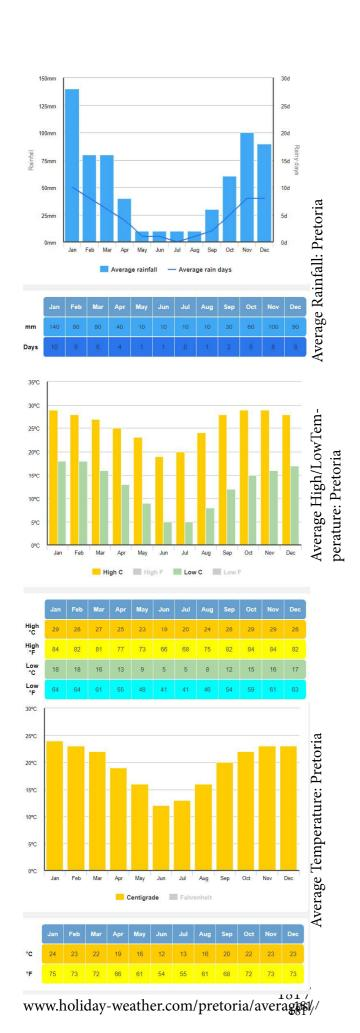
the on-site treatment of surface runoff to usable and potable water standards using the Advanced Grey Water Treatment (AGT) system











From this point the water system **transitions** though to the energy system for the essential oil distillation process. The energy of heat source for the process is generated thought the use of parabolic trough collector that uses the energy from the sun. these are located on top of the existing concrete roof, facing north at 26 degrees.

From point H the water is heated though the parabolic solar collector system and fed into the steam line connected to the three stainless steel distillation units (i) inside the building.

1. ESSENTIAL OIL DISTILLATION PROCESS

> Process of steam distillation

There are various types of distillation processes available to produce essential oils. Some of the common types include Hydrodistillation (HD), Steam distillation (SD), Solvent extraction, Enfleurage, Cohobation, and Maceration which are the roughly traditional and generally used method.

Steam distillation is the chosen method for essential oil production as this is the most common method. It is a more modern version of the traditional technique that follows the same principle.

The process of steam distillation involves the flow of steam into a chamber holding the raw plant material. The steam causes small *sacs* containing essential oil to burst. The oil is then carried by the steam out of the chamber and into a chilled condenser, where the steam once again becomes water. The oil and water are then separated; the water referred to as a 'hydrosol', can be retained as it will have some of the plant essences.

Advantages apparent in this method such as the controllability of the amount and quality of steam, there is a lower risk of thermal degradation as temperature generally is not above 100°C, it is a widely used process, therefore employability is easier, it produces a high quality of essential oil and it is the most cost-effective method.

STEAM DISTILLATION

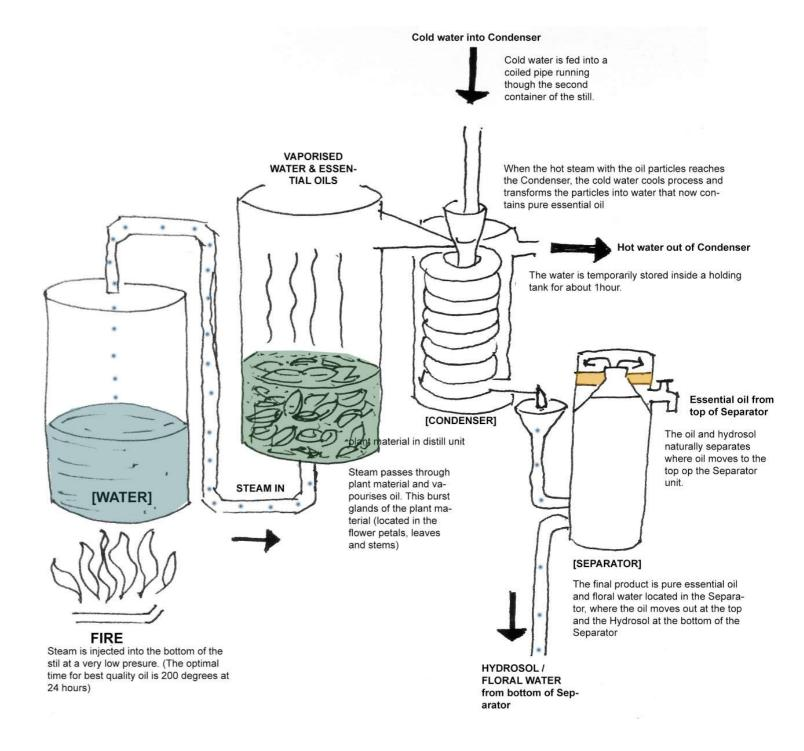


Figure 7.5: Essential oil distillation process (Author 2018).



> Products from the PLANTS and ESSENTIAL OILS

i) Essential oil

The essential oil is the primary product of the distillation process. The oil is bottles and stored where it is used in the food at the restaurant, sold for pharmaceutical purposes.

ii) Hydrolate

The Hydrolate or hydrosol (floral water) is the distilled water enriched with plant violates that is the by-product generated water the water and oil has been separated in the condenser. This by-product is bottled and stored

iii) Value Adding products identified as soap and candles.

iv) Medicinal and herbal teas

> Steam Distillation Components

> A steam generator

>Still / Condenser

The sill is where the oil is displaced from the biomass material placed inside by the steam coming from the steam generator. The still is made of food grade stainless steel (SS₃O₄ or SS₃I₆). It consists of a round

steel column, inside it has a perforated grid where the pants in placed on and steam from the bottom of the still is injected and passes through the plants. At the top of the still there is an outlet for the steam to move to the condenser.

> Condenser

The condenser cools down the steam carrying the essential oil water mixture to separate the water from the oil particles.

>Separator

The Separator separates the oil and hydrosol. Designed for the machine's flow rate and oil properties of plant material used. The separators are available for oils lighter and/or heavier than water.

The state of the s

Figure: 7.6: Process illustration and Location of essential oil distillation units (Author: 2018).

183 /

7.8 ENERGY

The synergy of water and energy systems in the building is seen as an extension of the project concept. Water and energy systems are combined in the transitional moment of the distilling of plants to essential oils.

> Parabolic tough collector

The energy system of a Parabolic tough collector is used to generate steam for the essential oil distillation process.

A parabolic tough is made up of long parabolic-trough mirrors, each with a heat-collecting tube when sunlight is reflected by the silver mirror to the central heat-collecting tube it heats up the synthetic oil composites inside the tube. The temperature at the focal point is 70 times higher than normal sunlight. The thermal energy collected is used to heat up the liquid oil composites. The high temperature liquids flow into the exchanger from the tubes, through a water chamber, causing the water to boil at an extremely high temperature, thus generating steam as it passes through the water chamber and though to the steam line to the distillation units- where the steam then passes through the distiller units filled with plant materials. The steam passes through the plant material and vaporizes water and essential oil. When the hot water and the oil particles reach the condenser, the cold water cools down the process and transforms the particles into water and pure essential oil.

The final stage is the separator where hydrosol or floral water is tapped from the bottom of the separator and the essential oil from the top of the separator.

The reasons for using this system as the energy source for the distillation process is that there is a lot of challenges and safety issues when a furnace as the heat source is placed inside the building, and economically, the gas is too expensive.

> Photovoltaic Panels

The secondary energy system utilises Photovoltaic Panels (PV panels) for supply of electricity to the building.

Energy uses is for artificial lights, cooking and mechanical equipment such as fridges. The PV panels are located on top of the greenhouse structure and angled at 26 degrees to the north to maximise the available solar gain.

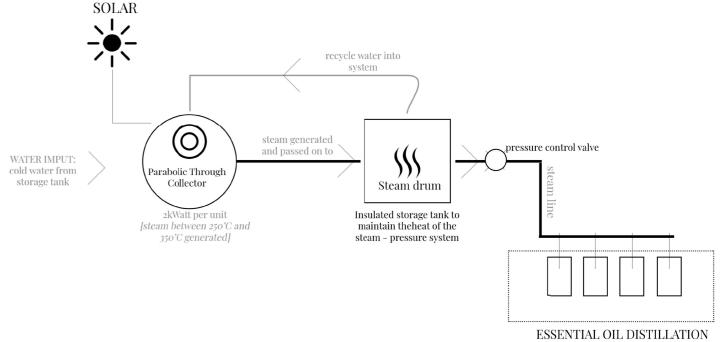


Figure: 7.7: Parabolic Trough Collector Strategy (Author: 2018).





				E	DISTILL ENERGY CALCULATIO	NS						s	OLAR DEMAND C	ALCULATION	
appliances	WATT (W)	kW	USAGE (H/DAY) Q	ΤΥ	SPEC	AREA	total kWh/day (H)	kWh/month	kWh/year		solar array (pta) (L)	Solar panel Wattage (M)	(N) kW -solar array (H/L)	panels required (N/(M/1000))	panels total
streetlights (independent lighting)	30	0,03	8	50	BEKA SOLAR	parking, sidewalk	12	7,2	86,4	4320	8,8	300	1,363636364	4.545454545	
interior lights	30	0.003	4		LED Solar Solution	unlit building zones			4,32	432					
interior lights	3	0,003	4		BEKA BEACON LED 30W,	~	2,1	0,36	4,32	432	8,8	300	0,136363636	0,454545453	ر ن د
garden lights	30	0,03	8	45	OPAQUE OR FLUTED DIFFUSER	site light	10,8	7,2	86,4	3888	8,8	300	1,227272727	4,090909091	1 4
computer	180	0,18	4		Generic (Desktop & monitor)	FF: study area	1,44	21,6	259,2	518,4	8,8	300	0,163636364	0,545454545	5 0,
refrigerator	90	0,09	19	2	energy saver 250 L	GF: Kitchen	3,42	51,3	615,6	1231,2	8,8	300	0,388636364	1,295454545	5 2
freezer	105		4	2		GF: Kitchen	0,84	12,6	151,2	302,4	8,8	300	0,095454545	0,318181818	3 0,5
water pump for potable water to solar heater	300	0,3	8	1				72	864	864					1
pump- wetland circulation	450	0,45	8	2		pump room	7,2	108	1296	2592	8,8	300	0,818181818	2,727272727	7 3
pump - storm water to irrigation taps	650	0,65	8	2		pump room	10,4	156	1872	3744	8,8	300	1,18181818	3,939393939) 4
					Bundu Power 300 Watt, 36V Solar Panel						total solar par	nels required:			19
TOTAL:							46.46	351.6	6 4219.92	16725.6					

Figure: 7.7 Electricity Calculations (Author: 2018).

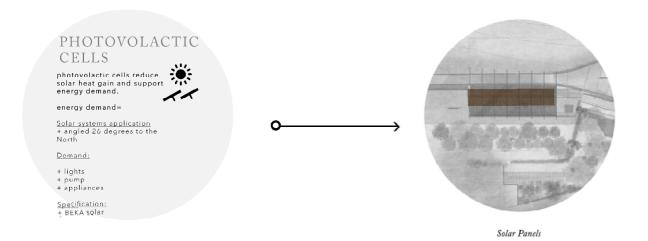


Figure: 7.8: Solar Panel location (Author: 2018). 185 / .185./

ENVIRONMENTAL PERFORMANCE SBAT RATING

7.9

Sustainable Building Assessment Tool

In order to establish the effects of the proposed intervention within the threshold in terms of sustainability the SBAT analysis tool was used. The diagram illustrated the study that was made to identify that numerous social, economic and environmental issues have been improved though the proposed intervention.


The areas that show the most successful that either meet or exceed the target is the service and products, social cohesion, water, transport, management, access and health. The greatest rating of it all is the service and products as a major part of the program includes cultivation of plants and herbs, as well as small scale agriculture to supply the building with produce. The building target is met in terms of water, social cohesion and transport. The achieved Environmental, Economic and Social overall rating of 4.2 is very successful as it is 0.8 from the target. In conclusion, the project is successful in creating synergy between social and environmental performance.

SUSTAINABLE BUILDING ASSESSMENT TOOL RESIDENTIAL

1,04 SB SBAT REPORT SB1 Project Distil SB2 Address Threshold between End Street and Magaliesberg, Mamelodi West	Achieved 4,2
Services and Products Services and Products Education Health Access Local Economy Social Cohesion 7,0 Water 6,0 Waste 3,0 0,0 Halth Transport Resource Use Management	□ Actual □ I arget

SB4 Environmental, Social and Economic Performance	Score
Environmental	4,2
Economic	4,0
Social	4,4
SBAT Rating	4,2
SB5 EF and HDI Factors	Score
EF Factor	4,4
HDI Factor	3,2

SB6 Targets	Percentage
Environmental	84
Economic	80
Social	89



Signature

SB9 Validation Report Version

IVR

ADAPTIVE REUSE

Adaptive reuse architecture is a special form of refurbishment that poses a number of sustainable implications, as well as clear economic, environmental and social benefits (Gewirtzman, 2016). These include advantages of significantly lower impact on the environment when compared to the development of new structure as well as the amount of energy consumed is significantly less than that of a new building.

DAYLIGHTING

Adequate day lighting into the interior spades is achieved through the opening of the existing structure's perimeter walls on the Western edge and a portion of the Southern edge. The entrances to the entrance threshold of the building allows for ample amounts of natural light into the interior space. Furthermore, the existing roof is opened at specific spaces in order to allow for natural daylight into deep internal spaces of the building.

Figure: 7.9: SBAT Rating (Author: 2018).



CONCLUSION

In conclusion, the initial intention of the creation of architecture as enabler resulted in the reappropriation of an abandoned infrastructure to facilitate transition and connection.

In memory of the original function of the abandoned building the role of water takes on the role as the main agent to enable change.

Though which the way water naturally moves though the site, and is harvested and utilized in the building, aids in the transition of the physical place, elements of place and people. Architecture of transition harnesses the intangible, social, and environmental opportunities of the specific context to distil values by defining the liminal space.













"liminal"


occupying a position at, or on both sides of, a boundary or threshold.

Adaptive reuse of an abandoned water reservoir at the limen between the urban and natural environments



DISTIL Marni van der Hoven 12136728

171/



GENERAL ISSUE

Magalies Mountain range conservation regaio stops eastwards from Wonderboom gateway



Urban encroachment threatening the biodiversity of the natural environment



ARCHITECTURAL ISSUE

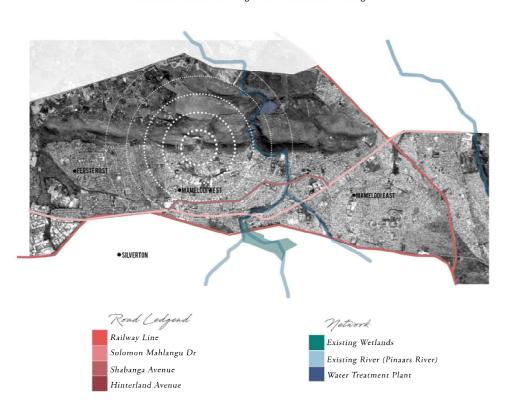
The threshold in-beween the urban and natural environments





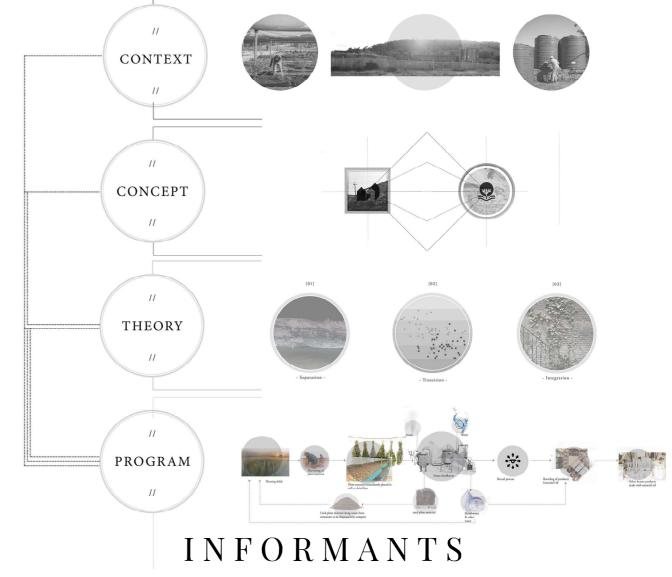
MACRO MAPPING

Mamelodi West & Magalies Mountain Range



MACRO MAPPING

study aea in relation to surrounding urban precinct



hierarchy of design informants




SITE CONDITIONS

hand drawings of activities at Mothong













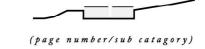
















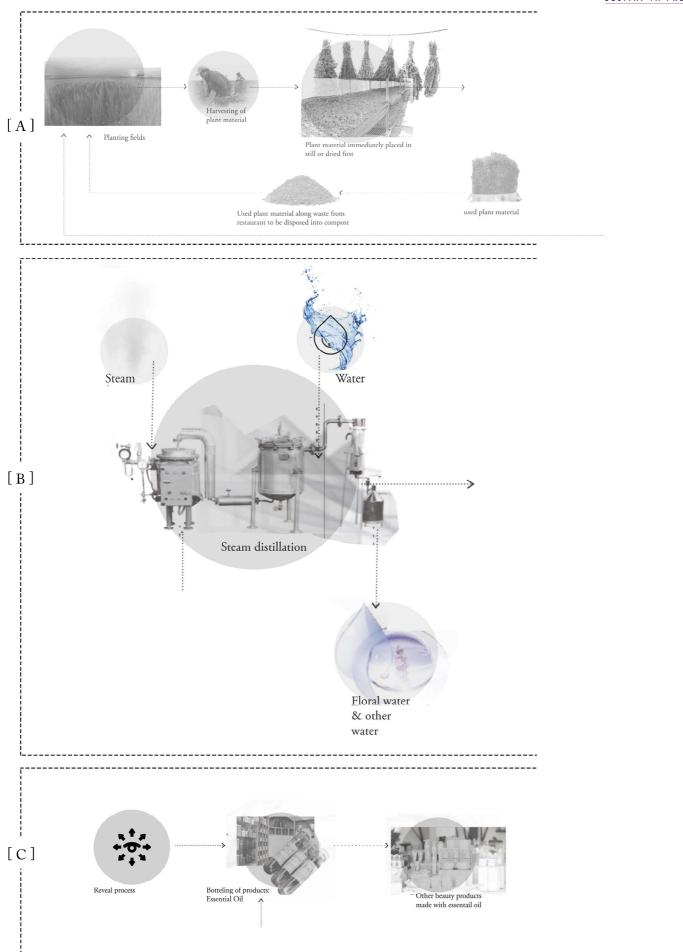




INTENTIONS

connection / transition / harness

MESO MAPPING




PROGRAM

approach and application

LIMINALITY

The three phases of Liminality in Rite of Passage

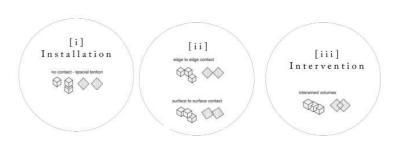
Arnold Van Gennep (1977) Victor Turner (1960)



ADAPTIVE REUSE

Approaches to remodeling existing infrastructure

Graeme Brookner and Sally Stone (2004)



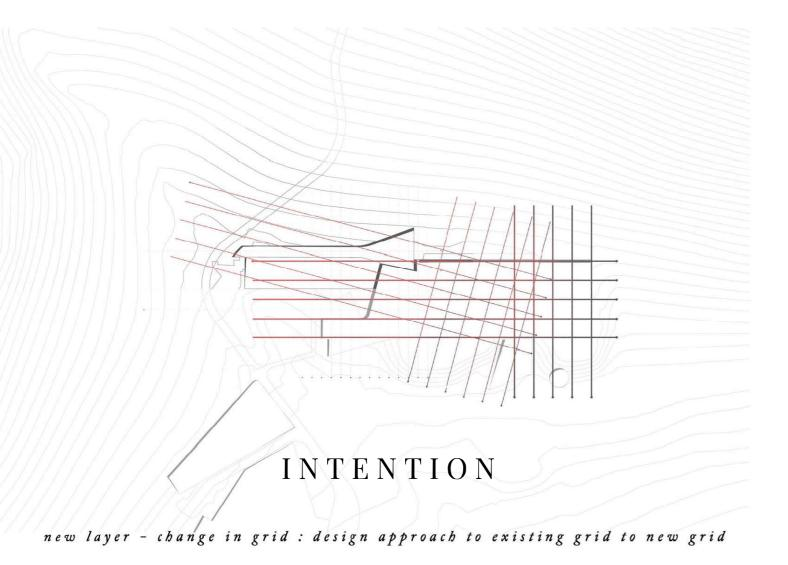
THEORY

sub-heading in lower case - elaborate on main heading




INTENTION

parti diagramme of builing in embeddedness & distilling moment



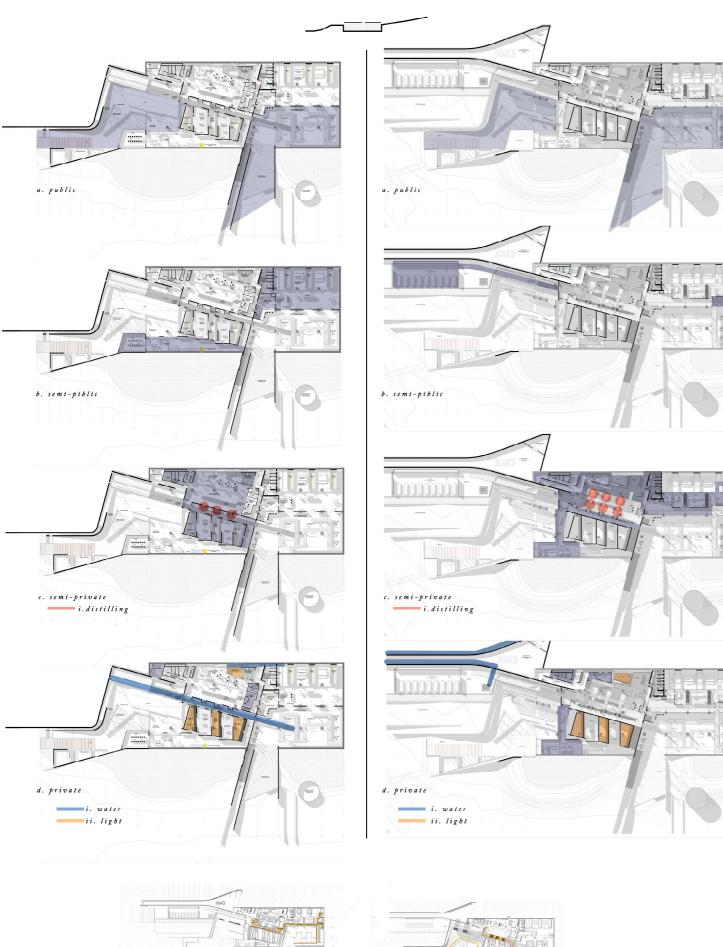







HARVESTING PASSAGE

PERSPECTIVE: water channel and secondary entrance from Western side of builling







internal open courtyard with water channel and planting

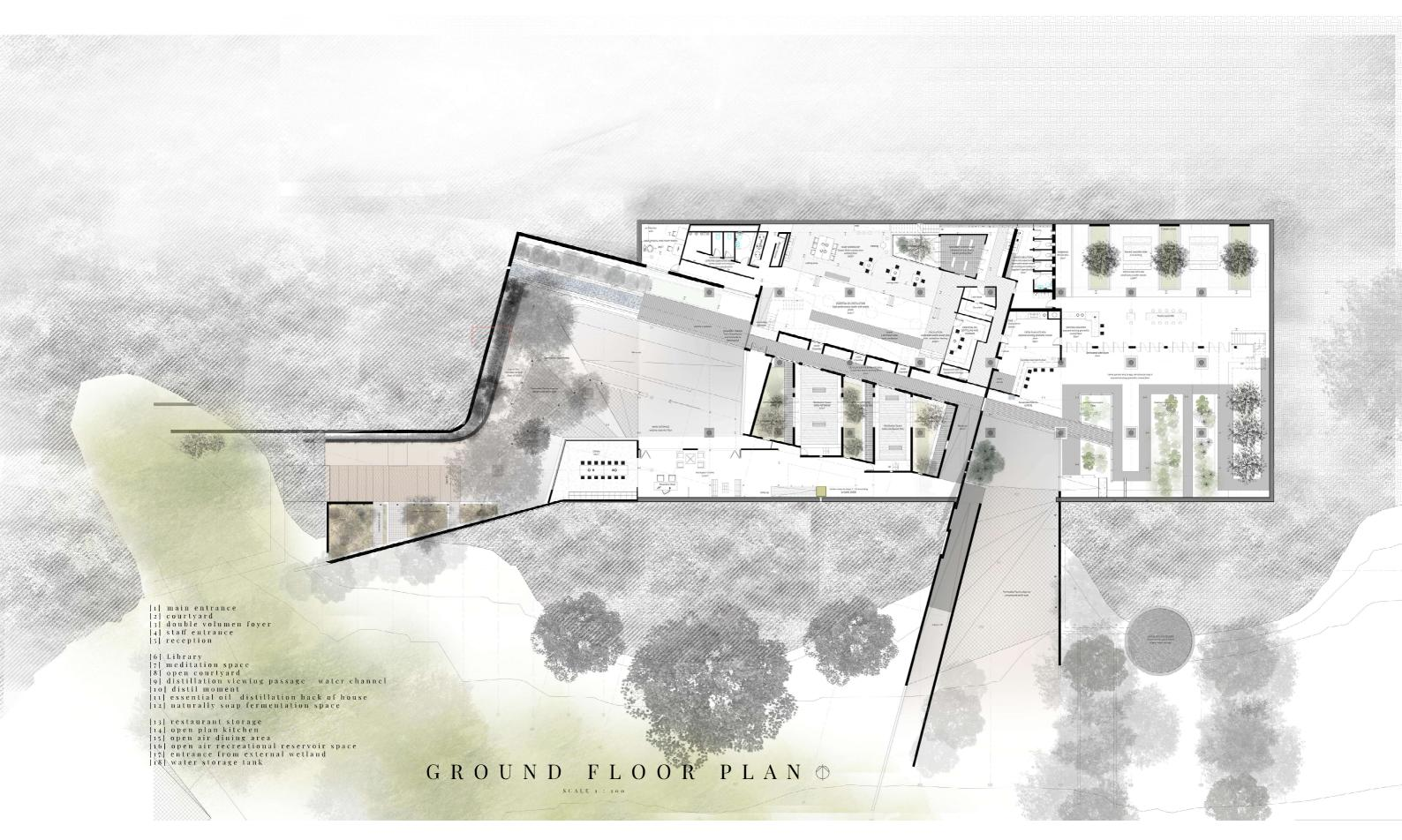




ENTRANCE leading into recreational space

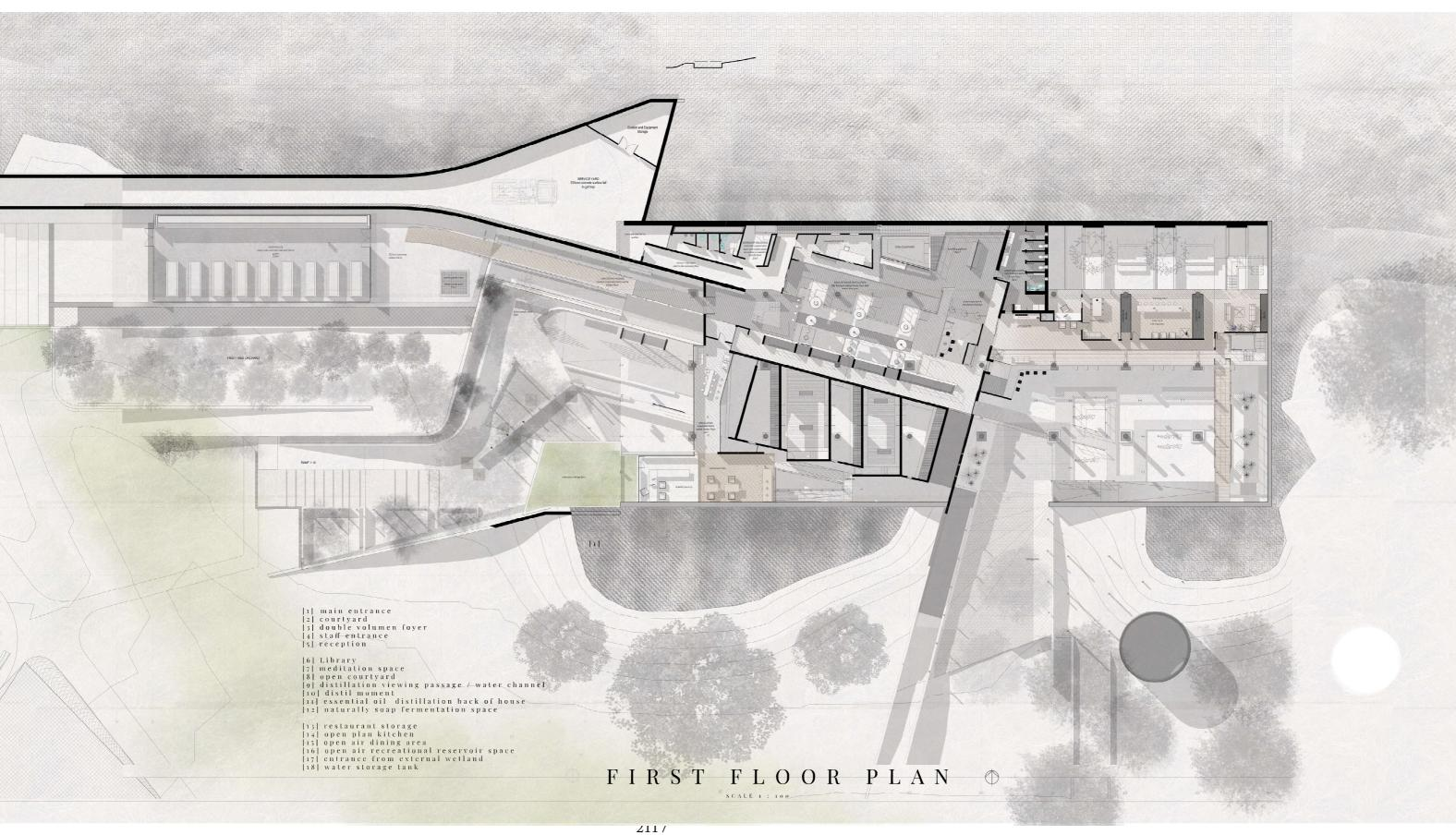
PERSPECTIVE 03: Southern Entrance

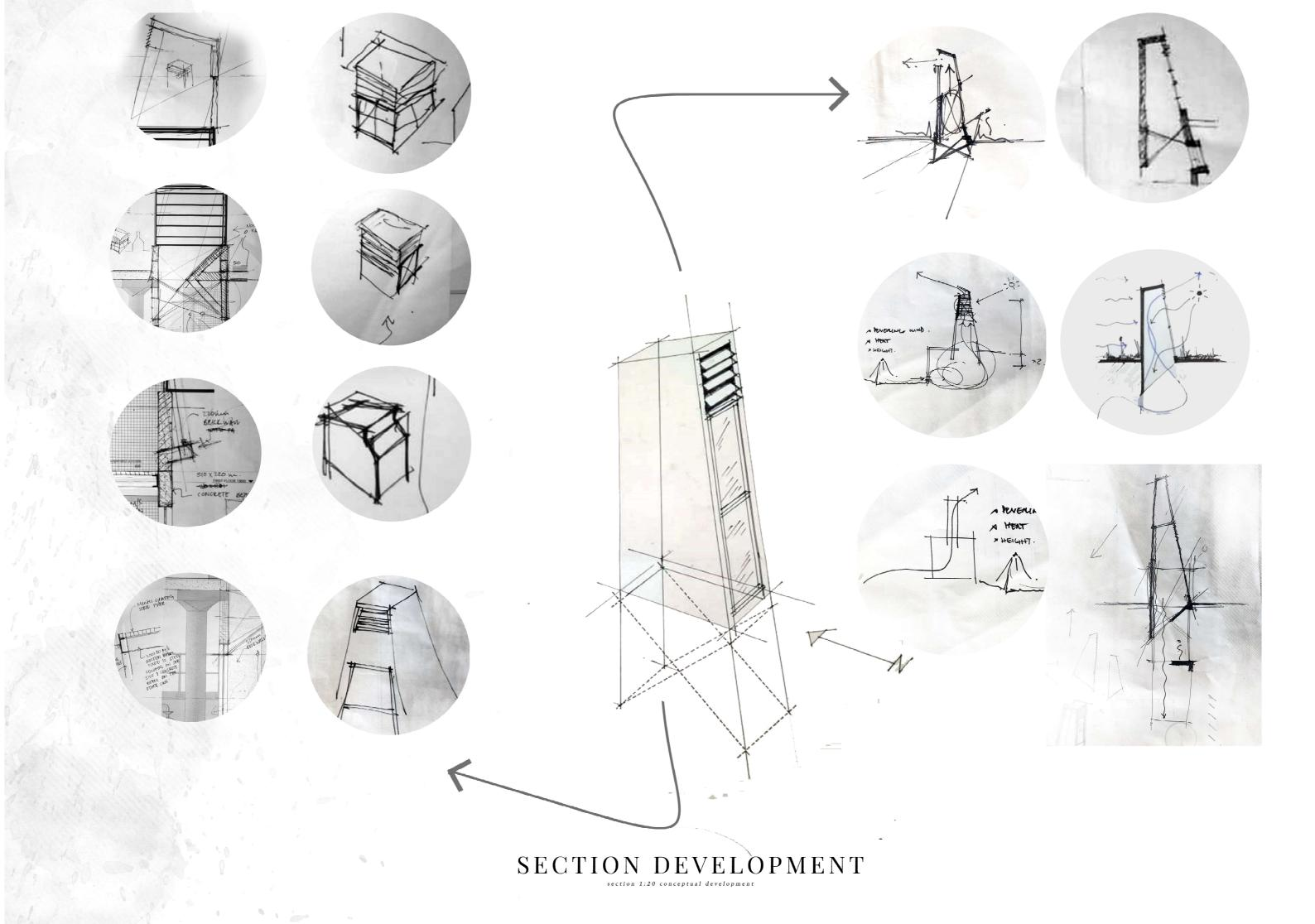


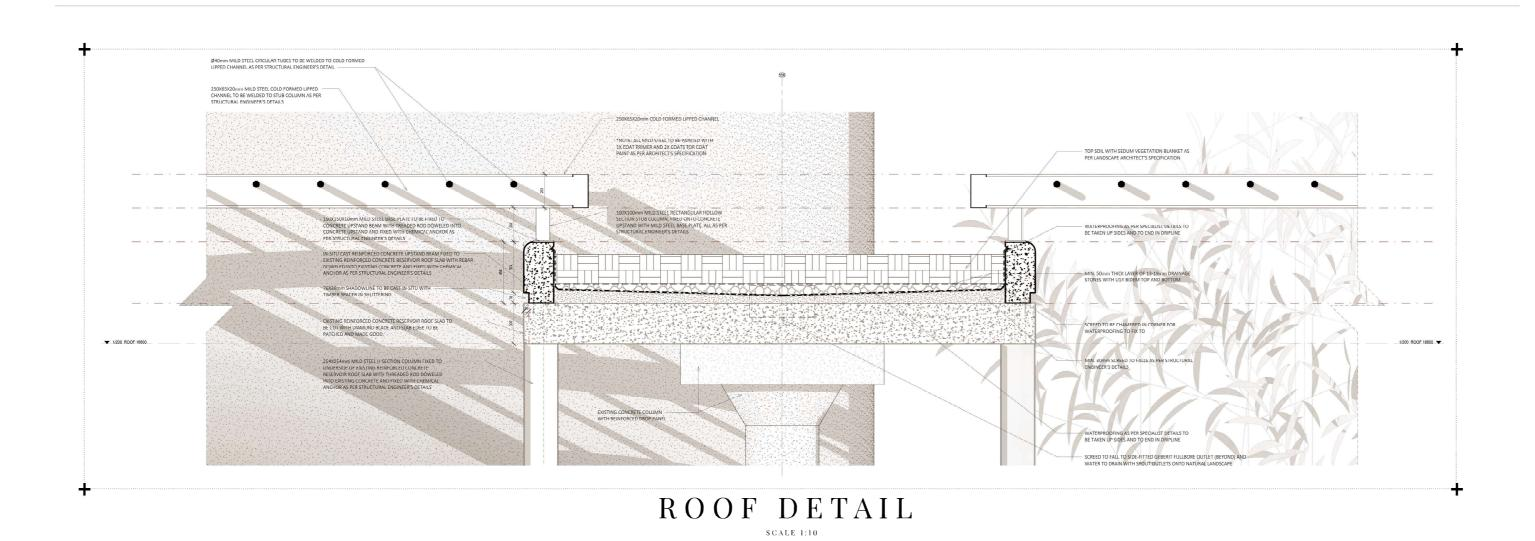


209 /











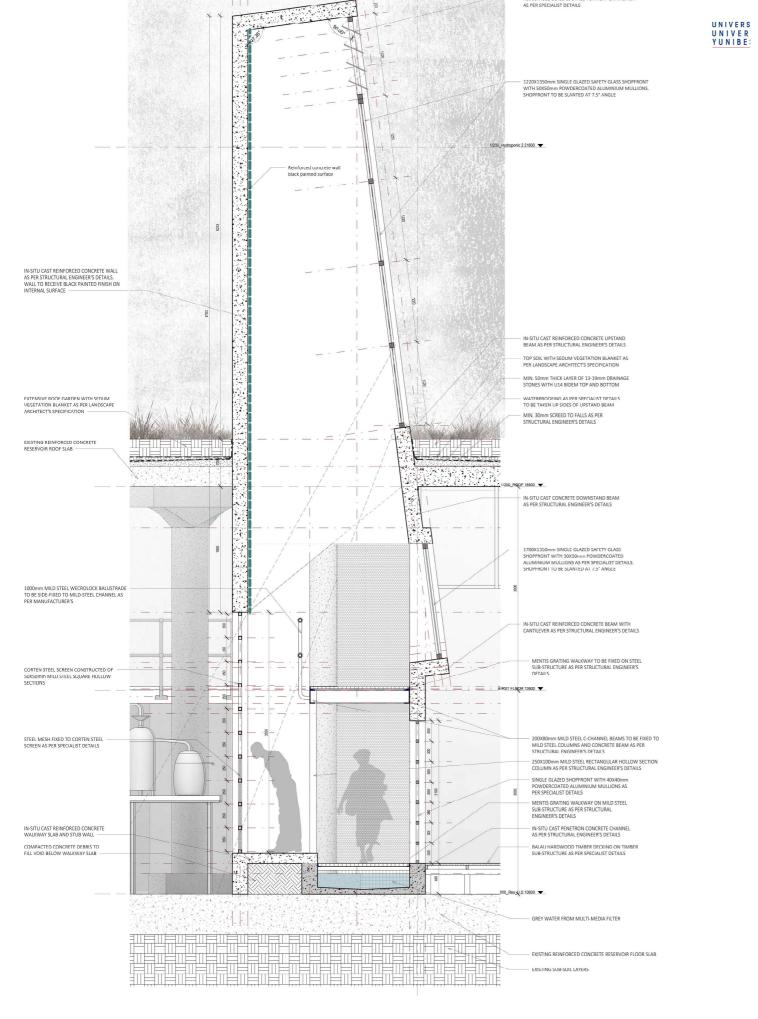
SECTION A-A



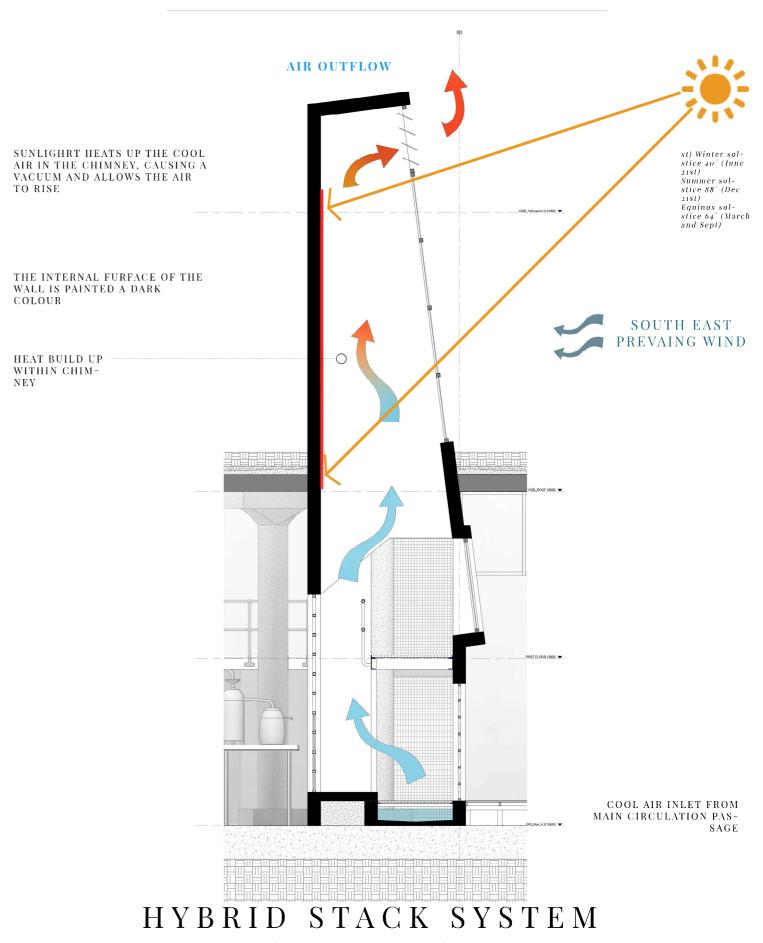


IN MEMORY

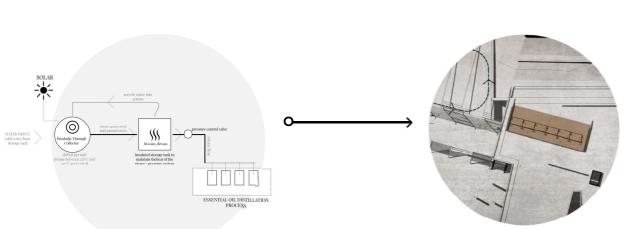
tectonic and stereotomic relationship at opening of reservoir perimeter wall and roof



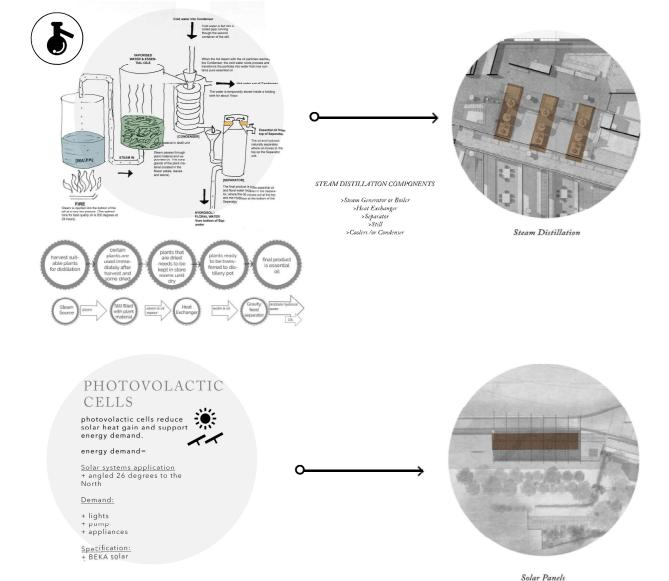
1: 20 SECTION DETAIL



SOLAR CHIMNEY AND LIGHT SHAFT



Parabolic Solar Reflector This system is used to generate steam for the essential oil distillation process as well was warm water for the building,

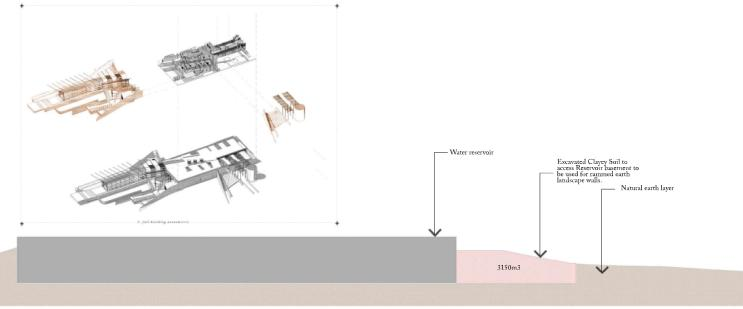


SYSTEM

essential oil distillation process and strategy

Natural and Artificial 1:

© University of



Rammed earth is a mixture gravel, clay and concrete. Rammed earth con-struction has a long history of being used espacially during economically challanging times.

ADVANTAGES:

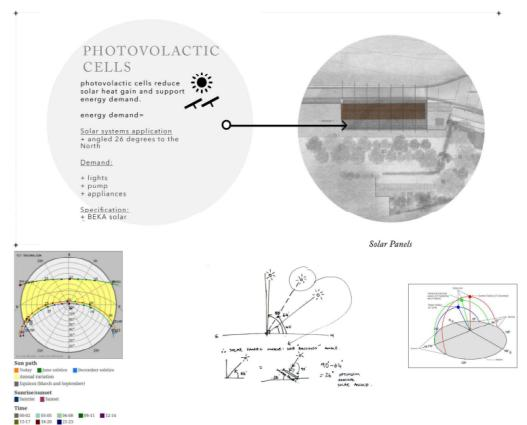
UNIVERSITEIT UNIVERSITY YUNIBESITHI

High thermal mass, low embodied energy, thermal requaltion, fire resistance, strength and load bearing qualities and pest deterrence (Edmodns 2015).

The addition of Portland cement (adding to surface hardness), damp proof course and concreye or masonry footings and plinths and the addition of water based silicon water repellant, ads to the durability and low maintenance of rammed earth walls (Madebow. com).

Silane/ siloxane aquesous based waterproofling admixture (Techdry.com 2015) minimises water penetration and eliminates using external water-proofling coating and future surface maintenance the rammed earth walls to not need any finishes. Steel reinforcement is often used in the foundations and walls for extra strength. Plywood is uually used as

RAMMED EARTH WALLS APPROACH: GUT AND REGYCLE

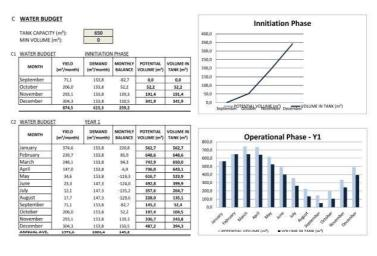


SOLAR PANEL

ENVIRONMENTAL









			121	-	DISTILL	ws.						A 3	OLAN DEMAND O	ALDICATION	
applierum	9987T-090	XW.	ULAGE INDAG	an	SMC	AREA	total MM-iday P-E	AMIN'S PROPER	Miniyaar	total RAITy	onler array (pts) (1)	Selar panel Wattage (M)	(M) NW color array (NV)	parent required (NANE/180E)	juresh tatul (890)
medigina (holoperdori (ghting)	30	663			30 SOLAR	parting admok	tr	7.2	BEA	413		s 10	180000	4,545454	8 39
Marine bylin		0,000		4	1711 Salar Solution 1001	unit building gover	- 12	п.м.	4.0	455		s 10	6,39896989	1,65454545	
gerier lights	30	0.03			BANK BANKON WE HAN DANGLIC ON FLUTTO 45 DATE: THE	ate Byte	10.0	72	50.4	308		ž 30	122727272	4.00000	6 5
computer	190	0,18		,	Commer (Continue & 2 months)	TT. studyama	1,00	16.2	194,4	360		p 20	6,0379727	6,4000000	
ruhiguatur	90	0,09	- 6	18	2 orangy asser 250 L	Of Kintue	3,40	51,3	615,6	1291,3	- 3	s 30	0.0000000	1,39949454	F 9
move	105			ë.	21	Of Richard	0.04	12.6	191.2	362.4		JF 30	089999	жини	0.30
water pump for possible water to polar heater	300	0.0		6	6			TE	354	304					10
purity withinst challetion	450	0.6		2	2	parig 100H	73	106	12%	2090			GRANEN	1,79727272	8 9
purip-dom witer to impelian tape	650	0.65		ï	4	2547E 1007	200	154	1672	246	1	a 30	2,36363630	3,27070000	
					Bundu Power 200 Wee, 50V Soler Panel						total salar p	etels seguinal			
TOTAL							26.5	14.2	41951	2 2814					




SUSTAINABLE BUILDING ASSESSMENT TOOL RESIDENTIAL 1,04



884 Environmental, Social and Economic Performance	Score	
invironmental	4,3	
Economic	4,3	
locial	4,8	
BAT Rating	4,5	
BS EF and HDI Factors	Score	
F Factor	4,7	
1DI Feutur	3,8	-
886 Targets	Percentage	
nvironmental	86	
Sconomic	86	
Social	97	
B7 Self Assessment. Information supplied and and confirmed by		
lame	Date	
Signature	3335	
BB Validation: Documentation validated by		
lame	Date	
Signature	19590	
BB9 Validation Report Version	IVR	



EAST ELEVATION
reals 11200




SOUTHELEVATION








FINAL MODEL


































239 / 239 /



8.2 LIST OF FIGURES

Figure 1.1: Mamelodi as study area (Author: 2018)

Figure 1.2: Historical Development (Walter & Van Der Waal, 1991)

Figure 1.3: Capturing ideas of the author's normative position (Author: 2018).

Figure 1.4: Site location with urban tension line encroaching the mountain (Author 2018).

Figure 1.5: Magalies Mountain conservation region and the gateways that separate Mamelodi from (Tuke 2018)

Figure 1.6: Site as threshold - undefined and in neglected condition (Author: 2018)

•••

Figure 2.1: Conceptual Illustration of State of Separation - Preliminal (Author: 2018)

Figure 2.2: Conceptual Illustration of State of Transition - Liminal (Author: 2018)

Figure 2.3: Conceptual Illustration of State of Integration - Postliminal (Author: 2018)

Figure 2.4: The extent of transformation of an existing building, including the three categories/strategies, four diagrams that illustrate the physical application, and a numeric scale that links the two measures (Gewirtzman, 2016)

Figure 2.5: Figure 2.5: Intervention types (Gewirtzman, 2016).

. . .

Figure 3.1: Neighborhoods in Mamelodi West (Author: 2018)

Figure 3.2: Neighborhoods in Mamelodi West (Author: 2018)

Figure 3.3. Blue Network in Mamelodi (Author: 2018)

Figure 3.4: Green Network in Mamelodi (Author: 2018)

Figure 3.5: Recreational Spaces in Mamelodi West (Author: 2018)

Figure 3.6: Meso Mapping: Showing (+) Threshold location - main streets in residential area marked out to show access routes to site (Levi: 2018)

Figure 3.7: Cultural and Recreational nodes in Mamelodi West (Levi 2018)

Figure 3.8 Illegal shack on the eastern ridge. There is an attempt to halt and manage the spread of illegal housing on the mountain; note the "remove" sign on the shack (Maree, 2012:30).

Figure 3.9: Cattle farming occupying just south of the Mothing project, intense cattle grazing (Maree, 2012:30)...

Figure 3.10 Encroaching up the ridge from formal and informal settlements (note the large Mamelodi cemetery in the Background (Maree, 2012:30).

Figure 3.11: Collage of site conditions (Author 2018)

Figure 3.12: Informal housing at entrance to site (Author 2018).

Figure 3.13: Collage of site conditions (Author 2018)

Figure 3.14: Historical Map Mamelodi showing location of water reservoir (Author 2018)

Figure: 3.15: Site Location (Author: 2018)

Figure: 3.16: Existing Structure of abandoned reservoir exploded (Author: 2018)

Figure: 3.17: Quartzridges of the Magaliesberg - avoid for construction [marked in red] (Author: 2018).

Figure 3.18: Development of the Magaliesberg in relation to Mamelodi (Author 2018).

Figure 3.19: Sensitivity areas - Mamelodi (Author 2018).

Figure 3.20: Land use by community for cattle kraals (Author 2018)

Figure 3.21: Pedestrian movement on site (Author 2018).

Figure 3.22: Existing road (Author 2018).

Figure 3.23: Dedicated area of Mothong African Hertiage site (Author 2018)

Figure 3.24: Pockets of residential houses (Author 2018).

Figure 3.15: Hydrology: Water infrastructure on site (Author 2018)

Figure 3.26: Hydrology: Wetland connecting urban and entrance of the site (Author 2018)

Figure 3.27: Doctor Ephriam Mabena and the Magalies Mountain (Author 2018)

Figure 3.28: Current conservation and indigenous fauna and flora at the Mothong Heritage site. (Author 2018)

Figure 3.29 Collage of photographs showing workers toil with the soil at the Mothong African Heritage Trust (Oupa Nkosi/ M&G) ((Ledwaba, 2018).

Figure 3.30: Hand drawing of the conservation area of the bird sanctuary (Author 2018)

Figure 3.31: (Left) Mamelodi Framework proposal. (GAPP 2010)

Figure 3.32: (Above) Collage of strategies depicting nodal development, vehicular movement, open space and housing density (GAPP 2010).

Figure 3.33: Access nodes to the Magaliesberg (Author 2018).

Figure 3.34: Site vision proposed urban upgrade diagram (Author 2018).

Figure 3.35: Amalgamation of instinctive social and natural conditions (Jansen van Vuuren 2018).

Figure 3.36: Urban vision diagram (Author 2018).

. . .

Figure 4.1: Conceptual Exploration though clay art of the site as intersection (Author 2018)

Figure 4.2: Collage of Indigenous Medicinal Herbs and Plants on site (Author 2018).

Figure 4.3: Collage of Vegetables and Indigenous Fruit on site (Author 2018). Figure 4.4: Collage of Essential oil Plant Palette (Author 2018).

Figure 4.5: Collage of Recreational Teas (Author 2018).

Figure 4.6: Phase 1: Separation Author 2018).

Figure 4.7: Phase 2: Transition (Author 2018).

Figure 4.8: Phase 3: Integration (Author 2018).

Table 4.9: Table of functionals and spatial requirements of distillation program (Author 2018).

Figure 4.10: Locality diagram of existing clients in relation to site (Author 2018).

Figure 4.11: Layering of informants (Author 2018)

...

Figure 5.1: The Public threshold of the Pavilion (Archdaily: 2015).

Fig. 5.2: (Left) Passage within the portico at the Pavilion (Archdaily: 2015).

Fig. 5.3: (Left) Dramatic change in scale between two thresholds are marked with the two different concrete constructions of the canopy and portico. The two are connected with light steel members to express the idea of separation (Archdaily: 2015).

Figure 5.4: Blurring of boundaries between landscape and architecture (Levete, 2009).

Figure: 5.5: The 'framed' threshold between inside and outside.

Figure: 5.6, 5.7: Collage of architecture works by Peter Zumthor. (top) The Therme Vals, Switzerland 1996 (Archdaily: 2009)

Figure 5.8: The gradual transition from inside to outside space through the spatial organization of the interior environment (Archdaily: 2017).

Figure 5.9: The interstitial space between inside and outside. The wall resembles qualities of the trees of the surrounding forest (Archdaily: 2017)...

Figure 5.10: The transitional moment between outside and inside is gradual (Archdaily: 2017)

Figure 5.11: The landscape and building merging into one another though manipulation of the typography onto the building (Archdaily: 2017).

. . .

Figure: 6. 1: Threshold concept (Author 2018)

Figure 6.2: Diagrams of the three categories/strategies of the understanding between old and new buildings (Gewirtzman, 2016).

Figure 6.3: Diagrams of different intervention types (Gewirtzman, 2016).

Figure 6.4: Harassing / connecting between opposing states (Author 2018).

Figure: 6.5: Photograph of Conceptual Model for March Crit: Series of smaller interventions along the route and within the landscape (Author 2018)

Figure: 6.6: Photograph of Conceptual Model for March Crit from above: Series of smaller interventions along the route and within the landscape (Author 2018)

Figure: 6.7: Collage of the Conceptual Model 1 development (Author 2018)

Figure: 6.8: (Below) Conceptual Exploration of different approached to the site and relationship between old and existing structure (Author 2018).

Figure: 6.9: (Below) Conceptual Exploration of different approached to the site and relationship between old and existing structure (Author 2018).

Figure: 6.10: (Below) Massing exploration of the 'threshold' (Author 2018). Figure: 6.11: Photograph Collage of Conceptual Model for (Author 2018)

Figure: 6.12: Conceptual Exploration of tectonic (new) to the stereotomic (existing) (Author 2018).

Figure: 6.13: Transition though thresholds (Author 2018)

Figure: 6.14: Collage of Iteration 3 - 3 dimensional Projection and Model in context (Author 2018)

Figure 6.15: Sketch plan development Insertion: Organic arrangement to contrast with existing geometry (Author 2018)

Figure 6.16: Sketch plan development Insertion: Rigid arrangement to synergise with existing geometry (Author 2018)

Figure: 6.17: Collage of Iteration 5.1 (Author 2018)

Figure: 6.18: Collage of Iteration 5.2 (Author 2018)

Figure 6.19: Conceptual Exploration though clay art of the site as intersection (Author 2018)

Figure: 6.20: Collage of Design developments (Author: 2018)

Figure: 6.21: Site Plan and spatial vignettes (Author 2018)

Figure: 6.22: Photograph of June Crit Model (Author 2018) Figure: 6.23: June Crit - Basement (ground) floor Plan (Author 2018)

Figure: 6.24: June Crit - First floor Plan (Author 2018)

Figure: 6.25: June Crit Conceptual sections expressing intention (Author 2018)

Figure: 6.26: Site Plan Design Iteration 5 (Author: 2018)

Figure: 6.27: Diagram illustrating the concept of change of the existing grid (right) to 15 degrees towards the east (mid) and eventually taking on a smaller gird (left)

Figure: 6.28: Diagram illustrating the concept of change for the existing concrete columns to a simpler column (Author: 2018).

Figure: 6.29: Ground Floor Plan Iteration 7 (not to scale) (Author: 2018).

Figure: 6:30: First Floor Plan Iteration 7 (not to scale) (Author: 2018).

Figure: 6.31: Axonometric and Plan of June Crit (Author: 2018).

Figure: 6.32: Detail Call-outs (Author: 2018).

Figure: 6.33: Section - Iteration 5 (not to scale) (Author: 2018).

 $Figure: 6.34: Detail\ Call-outs\ (Author: 2018).$

• • •

Figure: 7.1: Conceptual diagram of tectonic intention (Author: 2018).

Figure: 7.2: Photograph showing the stereotomic of the existing abandoned structure in natural context with tectonic urban fabric (Author: 2018).

Figure: 7.3: Structural Intention (Author: 2018).

Figure: 7.4: Material Palette (Author: 2018).

Figure 7.5: Essential oil distillation process (Author 2018).

Figure: 7.6: Parabolic Trough Collector Strategy (Author: 2018).

Figure: 7.7 Electricity Calculations (Author: 2018). Figure: 7.7 Parabolic Trough Collector Strategy (Author: 2018).

Figure: 7.8: Solar Panel location (Author: 2018).

Figure: 7.9: SBAT Rating (Author: 2018).



8.3 **REFERENCES**

A profile of the south african essential oils market value chain. (2018). 1st ed. City of Tshwane: Department of Agriculture, Forestry & Fisheries, pp.9-45.

Arnold Van Gennep, The Rites De Passage (Chicago, IL: The University of Chicago Press, 1960).

Bloomer, K. (1977). Body, Memory, and Architecture. 1st ed. United States: Yale University Press, p.147.

Brookner, G. and Stone, S. (2004). Re-readings. [ebook] London: Riba Enterprises., pp.78, 80,82, 102, 103, 127. Available at: http://www.spatialdesign.info/blog/wp-content/uploads/2007/12/reading_ass2_brookerstone.pdf [Accessed 13 Oct. 2018].

Brooker G, Rereadings SS (2004) Interior Architecture and the design principles of remodeling existing buildings. RIBA Enterprises Ltd London.

Chelkoff, G. (2009). For an ecological approach to architecture. [ebook] Grenoble, France: School of Architecture of Grenoble, pp.2-6. Available at: https://halshs.archives-ouvertes.fr/halshs-00378393/document [Accessed 17 May 2018].

PRECEDENT: Cilento, K. (2009). Whitworth Art Gallery / Amanda Levete Architects. [online] ArchDaily. Available at: https://www.archdaily.com/36979/whitworth-art-gallery-amanda-levete-architects [Accessed 14 Oct. 2018].

Dee, C. (2005). Form and Fabric In Architecture. 2nd ed. London: Taylor & Fransis e-Library, pp.17 -200.

Eshkol, D. (2005). Interweaving architecture and ecology – A theoretical perspective. [ebook] Bremen, Germany: Sixth International Conference of the European Academy of Design, pp.1–9. Available at: http://www.casa.ucl.ac.uk/cupumecid_site/download/Dinur.pdf [Accessed 17 May 2018].

English Oxford Living Dictionary. (2018). [online] Available at: https://en.oxforddictionaries.com/definition/liminal [Accessed 20 Nov. 2018].

Gewirtzman, D. (2016). Adaptive Reuse Architecture Documentation and Analysis. Journal of Architectural Engineering Technology, [online] o5(o3), pp.1-8. Available at: https://www.omicsonline.org/open-access/adaptive-reuse-architecture-documentation-and-analysis-2168-9717-1000172.pdf [Accessed 14 Oct. 2018].

Ledwaba, L. (2018). Healing resurrects blighted land above Mamelodi. [online] The M&G Online. Available at: https://mg.co.za/article/2018-03-29-00-healing-resurrects-blighted-land-above-mamelodi [Accessed 10 May 2018].

Manfredo, M., Bruskotter, J., Teel, T., Fulton, D., Schwartz, S., Arlinghaus, R., Oishi, S., Uskul, A., Redford, K., Kitayama, S. and Sullivan, L. (2017). Why social values cannot be changed for the sake of conservation. Conservation Biology, [online] 31(4), pp.772–780. Available at: https://onlinelibrary.wiley.com/doi/epdf/10.1111/cobi.12855 [Accessed 10 Oct. 2018].

Maree, G. (2012). A Project for SANBI and the City of Tshwane. FEASIBILITY STUDY FOR BIODIVERSITY PROTECTION OF THE MAGALIESBERG MOUNTAIN ABOVE MAMELODI. Tshwane: SSI Environmental, pp.1-40.

Oxford Dictionaries | English. (2018). limen | Definition of limen in English by Oxford Dictionaries. [online] Available at: https://en.oxforddictionaries.com/definition/limen [Accessed 9 Oct. 2018].

Portal.idc.ac.il. (2018). Dr. Batel Eshkol - IDC Herzliya. [online] Available at: http://portal.idc.ac.il/faculty/en/Pages/profile. aspx?username=beshkol [Accessed 17 May 2018].

Victor Turner, Betwixt and Between: The Liminal Period in Rites De Passage (American Ethnological Society, 1964).

Witter Turner, V. (1979). Process, Performance, and Pilgrimage: A Study in Comparative Symbology. 1st ed. [ebook] New Delphi, India: Concept Publishing Company, p.17. Available at: https://books.google.co.za/



8.3 APPENDIX 8.3.1 // ARTICLE



Marni van der Hoven



Representing *limen*

Spatial manifestation of liminality though architectural representation.



Marni van der Hoven



This theoretical article discusses modes of spatial manifestation of liminality though architectural representation though the lens of anthropology.

The architectural term of 'limen' or threshold has been adopted into the field of anthropology. It has been extended in thought and vocabulary, complexified in concept, and re-presented within the socio-cultural realm, although it has not found its way back into the architectural realm. Therefore, it is necessary to utilize this extension of the 'limen', back to its origin in order to derive an architectural vocabulary. This extended architectural vocabulary may expose insight and opportunity to derive modes of architectural representation of the abstract concept. From this viewpoint, a qualitative study of thematic data analysis though a descriptive double narrative method is used that analyses sets of data from of anthropology on liminality as well as its application in architectural examples. The contribution lies in providing a framework, consisting of a set of main themes, explanations and attributes though which liminality can be represented architecturally.

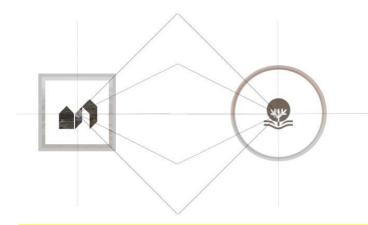


Figure 8.1: (Above) Conceptual composition of the in-between representation (Author:2018)

KEYWORDS

Liminality; incorporation; threshold: experience

transition; separation; transition;

INTRODUCTION

The etymology of liminal comes from the Latin root word "limen", which means threshold and or relating to a sensory threshold, or being an intermediate state, that has characteristic of being an in-between condition. The in-between condition is that is the *limen* as the "realm of conscious and unconscious speculation and questing - the 'zone' where things concrete and ideas are intermingled, taken apart and reassembled - where memory, values, and intentions collide" (Koetter 1969).

The threshold in is essentially an architectural element, which is substantially ambiguous, is temporary and located in the transitional zone between fixed conditions.

This concept, which has arguably been purchased by the discourse of anthropology from its origins as an architectural feature. The discussion of threshold or *limen* is fascinating through the way it has been extended in thought, complexified in and represented through anthropology in the social-cultural realms of ritual and rites. Liminality is a state of being that is fundamentally abstract as it is characterised by being on a threshold or boundary as Robert Venturi (1966) states in Complexity and Contradiction in Architecture the 'both-and' condition in which a space has multiple readings, meaning it is both one thing and at the same time another'. From this viewpoint, the limen has of these definitions and

very specific possibilities in the architectural realm.

It is the aim of this article to derive a vocabulary though which liminality can be interpreted architecturally and represented though modes of spatial and physical elements. Therefore the research question is posed: 'What are the modes of spatial and physical constructs of liminality in the discipline of architecture?'

The paper argues that it is possible to derive modes of architectural representation of the abstract condition of liminality though it's extension anthropology as well as expand the architectural vocabulary though repurchasing the concept back to its origins.

This article is synthesised though the lens of anthropology liminality theory. Additionally, by means of providing a background of historic constructs investigating concept of limina the rites though architectural precedents, a spatial and physical understanding is brought to light. Through the viewing of a set of selected historic architectural examples in which the notions of liminality have been experimented with, it can be taken into modern architectural examples. These will be analysed though thematic analysis process of photographs and illustrations to derive principles that will be able to illustrate the physical representation of liminality. In support of this study, literature regarding space and place of the in-between condition in architecture will be discussed. An unpacking and capturing architectural precedents provide a set of themes, attributes and characteristics that will assist in fabricating a concluding framework. A limitation of the framework is the inclusion of only a few selected buildings, and literature. Further study can be done to extend the framework though including more of the creative disciplines, such as music, sculpture and art. The contribution lies providing a framework, consisting of a set of main themes, explanations and attributes though which liminality can be consciously constructed though architectural representation.

METHOD

The interpretive paradigm is selected as framework for the article which is grounded in an understanding of reality though subjective experiences of the external world. Reeves and Hedberg (2003: 32) stresses that there is a need to put analysis in context within this type of paradigm. Thus, a descriptive double narrative method for data analysis is chosen by which background of a historic construct of liminality is analysed. As Mitchell and Egudo (2003) argue, the narrative approach is an interpretive approach that has a theoretical underpinning in order to ground and support the interpretation of the information. The double narrative is done through existing theory in anthropology as the lens though which the selected architecture precedents is analysed. In qualitative studies the data analysis supports in discovering and analysing patterns, main concepts and ideas of the qualitative data. Thematic analysis is used as the method for data analysis that offers a theoretically flexible approach for identifying, analysing and recording on main concepts and ideas within the data (Braun, Virginia & Clarke 2013: 4-5). The thematic analysis considers the double narrative method of analysis. The first narrative analyses existing theory within the discipline

of anthropology. In support of this research another layer of existing theory is analysed and discussed which forms part of the theoretical framework that anchors the analytic process with specific themes that will be focused on in the analysis process. This constructs the platform on which the second narrative is analysed. The second narrative utilizes real world cases of architecture related to history and modernism, where ideals of liminality have been explored by the architects.

The selected precedents are analysed according to the three main themes of liminality theory namely state of separation, state of transition and state of integration. The selection criteria for the precedents are limited to design projects that demonstrate notions of liminality that has been experimented with conceptually in the architecture. From this, the architecture should have great consideration for the design of threshold spaces, as this is the main element of limpidity theory. These threshold spaces can be positioned within or outside of the building, or between the building and the city or the building and its surrounding context. The threshold spaces are analysed according to scale, intimate or public, the choice of materiality for its historical use, symbolism, or what the material represents as well as the haptic qualities of the material. Furthermore, the relationship between interior to exterior space and exterior to interior space is analysed in conjunction to the natural light quality contributing to the spatial experience. The spatial experience of the movement and circulation routes are considered important to analyses as this is considered one of the most liminal spaces in architecture. Within these spaces moments of pause and physical objects are also considered. principalities formulate These the criteria of the main themes, established from the theoretical framework, used to analyse and

interpret four design projects. The understanding of liminality gained through the analysis can influence an approach to architectural design.

The insight though the analysis provide the findings of attributes and guidelines



act as catalyst to generate architectural design solutions that can create an appropriate design set within a liminal environment. The process of data analysis in this article is guided by an interpretation of Braun, Virginia & Clarke's six step guide (Braun, Virginia & Clarke: 2013: 4-5) to apply thematic analysis.

Rigorous data analysis is presented when the assumptions are congruent with the conceptualised manner (Reicher and Taylor 2005:549). The theoretical constructs is synthesised though looking at the first part of the double narrative methodology where liminality is discussed though anthropology. Arnold van Gennep's (1960) work in 'Rite de Passage' in 1908, serves as the lens though the socio-cultural realm which the theoretical data is explored, where after the work of Victor Turner (1960) provides further development and deeper insight into rites in liminality. This anthropological discussion creates the platform of knowledge for the selection criteria for precedents. The discussion forms the second part of the double narrative method where the selected precedents are analysed. From these findings, further analysis on modern examples of architecture is done. Through unpacking the analysed themes, a better understanding of the liminality theory and its relevance within the architectural discourse is provided. From this viewpoint, the results of this analysis directs toward common attributes and characteristic within the architectural realm that represent a liminal approach of form and space making.

LIMEN' ADAPTED INTO THE ANTHROPOLOGY

Arnold van Gennep: Rite de Passage (1690)

Van Gennep(1960) distinguishes amongst rites that mark the passage of a social group from one status to another which mark transition in the passage of time, whereupon he went on to explore "the basis of characteristic patterns in the order of ceremonies" (Gennep 1960:10). He discovered that during these cultural ceremonies, a person going through the transition process, he or she occupies a state of in-between-ness. Emphasizing the significance of transitions in any society, van Gennep favoured rite of passage as a distinct category, consisting of three sub-categories, namely rite of separation, rite of transition and rite of incorporation. He notes that the structure of rites of separation, transition and incorporation are not equal and often all the rite can be present in the transitional period. Thus, the liminality discussion implies that there is a distinct moment of transition within the state of flux which is Liminality in historical architecture, growth, transformation, and reformulation.

positioned within the in-between-ness of two clearly distinct and stable states.

The intermediate stage in a rite of passage a liminal period as stated by van Gennep (1960), what he calls 'transition rites' as liminal rites, and he calls 'rites of incorporation' as postliminal rites. He distinguishes a state as being a fixed or unwavering condition and transition as the process of transforming Victor W. Turner: Betwixt and Between and becoming; therefore implying that it has a time frame. The transition from one stage to the next, or from the profane to the sacred, is so great that there must be an intermediate stage – the liminal stage

Van Gennep (1960) calls rite of separation as

the pre-liminal rite, which metaphorically

the "death" of a person, thus he or she are obligated to strip themselves from all things of their bounding them to their former condition or routine and symbolically this rite signifies the initiation of individual to detach themselves from a former fixed point in their social structure, to be able to continue to the next rite being the liminal state. Secondly, van Gennep (1960) defines stable condition. He states that during the "liminal" stage the state of the individual is ambiguous, due to the absolute detachment from both its former and following positions, and an attachment to the nothingness in this realm of transition. In the ritual condition, less, therefore the power of the state to influence the perception of the individual is greater than any other state (Thomassen, 2006, p.22). The person in the liminal rite is disconnected and disassociated from anything he she knew and their future is uncertain. Tough this a person becomes much more aware of themselves and their actions as that are the only thing that can determine their future (van Gennep, 1960, p.20-21). Thirdly, the postliminal rite is as a state of integration back into society with a liminal period, the characteristic of the ritual new identity, as a "new being" (Gennep: 1960, p.21). Here the individual is "consummated in a stable state once more and by virtue of of the attributes of the past or coming state'. this gains rights and obligations of a clearly defined and structural type (personae), and is expected to behave in accordance with certain customary norms and ethical standards" (Gennep: 1967, p. 4-5).

It is important to note that liminality in bridges the two states of profane to sacred Rite of Passage not only relate to special or and it must be transformative on order for cultural rituals of transitioning its definition the rite to be complete" (Turner 1960, p. 1). has degrees which include physical The metaphor of dissolution or dissolution markings, such in the field of architecture is often applied in the liminal stage (Turner that will be discussed later in the article. 1967). as these stages are accompanied by

according to van Gennep (1960) is 'about differentiating between', what he calls, the 'profane and the sacred world' (Turner 1960: 94). Furthermore, in any rite of passage the 'incompatibility between the profane and sacred world is so great that man cannot pass tough one to the other without going through an intermediate stage'.

Van Gennep (1960) calls rite of Victor Turner is the one who re-discovered the importance of the liminality discussion and builds on van Gennep (1960) understands of rites of passage. He discovered van Gennep's work on Rite of Passage in the summer of 1963 that inspired him to write the essay "Betwixt and Between The Liminal Period in Rite of Passage", the famous chapter in his 1967 publication, The Forest of Symbols. He confirms Van Gennep's definition of society as a structure of positions of which each marks a change in an individual's status. Turner (1960) states that 'liminality refers to any betwixt and between situation and object', it is evident that this understanding opens up the discussion for possible uses of the 'liminal rite' as a state, which implies a the concept far beyond that Turner himself had suggested.

"We must regard the period of margin or 'liminality' as an inter-structural situation between states. By 'state' I mean here a relatively fixed or stable condition. I prefer the individual becomes nameless or identity- to regard transition as a process, a becoming or even a transformation" Victor Turner.

> Fundamentally, a liminal stage is transitional: it acts as a transition between two fixed states, while a state is a relatively fixed or stable condition" (Turner: 1967:93). Turner stresses that the scale or significance of status at which the transition occurs is not as important as the transition itself (Turner 196: 96). In his chapter 3 of his book Turner (1967) says that 'during the intervening subject is ambiguous, as he or she passes though cultural realm that has few or none The person's status is ambiguous, where he or she may feel confused, dislocated, lost and vulnerable, therefore this stage has the power to be destructive or constructive. This is the moment where the greatest potential for change can occur. This liminal stage

IDENTITY, SPACE AND PLACE

The elements of space that the in-between zone possess contributes to the making of place according to Yadin Pandva. These elements constitutes the basic identifiable parts of the built environment. The inherit attributes of 'spacemaking' elements such as floor, column, wall, door, window, roof, stairs (Pandya) possesses morphological constructs which provide them as particular spatial properties. Elements of space making as a bridging theory provides the potential for their use and design in architectural representation. The elements, therefore, form part of the criteria to analyse precedents later in the article.

In addition insight to the spatial characteristic of the *limen* is provided by philosophers, such as Michel Foucault(1984), Kent Bloomer (1977) and Yi-Fu Tuan (1977).

The French philosopher Michel Foucault (1984) introduces the idea of 'heterotopia, as the space that lives in-between other spaces' in his article "Of Other Spaces" (Foucault, 1984). Foucault describes heterotopia as a real, defined space that is completely different from all the spaces it reflects', yet it connects the spaces. It exists as its own defined experience, thus giving a tangible articulation to the in-between.

"We do not live in homogeneous and empty space...we live in a set of relations that delineates sites which are irreducible to one another and absolutely not super-imposable on one another' (Foucault, 1984). Through this it is seen that the space we live in is full of social; historical and cultural potential that architects can use as a guide to define the in-between space.

Kent Bloomer (1977) suggests is his book Body. Memory and Architecture, that architecture is "an incitement to action, a state for movement and interaction." An emphasis on the visual form of architecture and not so much the transitional space within the architecture, often leads to the disconnection of user experience (Bloomer 1977). A space that lacks identity and sense of place is when architecture discourages movement and interaction with the space, often experienced with monolithic or civic architecture. The movement becomes more of passing though than a defined experience or becoming part of. The shift in scale becomes more pedestrian oriented. The idea of path of travel and experience of the journey transmits to how the user experiences the liminal qualities of the given space. Bloomer (1977) acknowledges that when an individual have to make decisions about their route of travel they remain more acute to sense of their place and time. When the user partakes in the circulation and movement of the space, a greater

understanding and acknowledgement of the spatial experience is achieved, as Bloomer suggests. Although, the space should allow for a 'moment of pause' in order for attain a liminal spatial experience. Movement and transformation though space of place can be understood. The place of pause represents the liminal state or in-between state of the cultural ritual.

Yi-Fu Tuan (1977) explains that "space is experienced directly as having room in which to move. "Space" is more abstract than "place." Undifferentiated 'space' becomes 'place' as we familiarise ourselves with it and endow it with value. The ideas of "space" and "place" are dependant on one another for definition.

"Place is a type of object. Place and object define space" (Tuan: 1997, p.17).

"Moreover, by shifting from one place to another, a person acquires a sense of direction. Forward, backward, and sideways are experientially differentiated, that one, known subconsciously in the act of motion" (Tuan: 1997, p.12). He states that space is given by the ability to move, therefore, space constitutes movement. If we think of space as that which allows movement, then 'place' is pause; each pause in movement makes it possible for location to be transformed into 'place' (Tuan, 2018:6).

To conclude the elements of space making though the understanding of the characteristics of an in-between space guides the framework for architectural representation.

PRECEDENT ANALYSIS

The following section provides the historical paradigms of the concept through architecture.

Liminality in historical sacred architecture: The Acropolis

In order to comprehend how architecture can enable a contextually liminal understanding, the transition of an individual though the space is analysed. This is done though a study of the Acropolis where the concept of liminal rites has been applied to spatial knowledge. As mentioned before, a liminal state alters a user's perception of space though movement and transition from the profane to the sacred worlds. The word Acropolis, originates from Greek meaning 'acros', that denotes to 'high' or 'upper' and 'polis', meaning 'city', of Athens is a steepsided hill housing numerous temples, precincts, and other buildings (Sacred Spaces, n.d.).

"When guardians of the threshold take on monumental proportion, as in Egypt, they push the door and the threshold into the background, and prayers and sacrifices are addressed to the guardians alone. A rite of spatial passage has become a rite of spiritual passage."- Van Gennep (1960, p. 40).

The route leading to the Acropolis is in zigzag-shape ascension to sacred space though a series of thresholds. This space becomes transitional, as the pilgrim moves through a series of thresholds that creates a layered effect, while ascending to the sacred space. In addition, the change in elevation contributes to a heightened the awareness of this transition for the pilgrim. . The Propylaea (Figure 3) is the gateway to the sacred realm on the Acropolis (figure 4) which creates a transformative transition between the city and the temple precinct, or the profane and the sacred. The Propylaea marks the separation zone from the profane world as the two arms of the Propylaea reach out as if to pull the pilgrim into the space of separation. This zone of separation also becomes transitional as

		Themes in liminality								
	Liminality theory	[State of separation]	[State of separation]	Post liminal [State of integration]						
Definition:	Limen /	Preliminal	Liminal	Post liminal						
anthropology	threshold									
Primary data: Authors in										
anthropology										
Van Gennep	Profane and sacre	L ed world are two opposing	states and the liminal or i	l ntermediate state should						
(1960)	Profane and sacred world are two opposing states and the liminal or intermediate state should extend on the contrasting nature of the two opposing worlds. All three zones can also be found in the liminal zone.									
Sub-themes	7 III CIII GG EGIIGG GGI	Isolation	Ambiguous	Reintegration						
		Bareness	Disassociation							
		detachment	detachment							
Characteristics:		initiation stage 'death to	Disorientation	New identity or new						
		former self'	namelessness, identity-less	being						
		detachment from	detachment							
		previous situations	individual is unstable							
-			no rules and structure							
Turner Sub themes		Isolation	- Stage of dissolution	Accumulation						
Sub themes		Start point	- Stage of dissociation	End point						
		Start point	- state of transition	Life point						
			Mid-point							
characteristics		Own identity	Ambiguous atmosphere	Own identity						
		Student administration was the same and same and same	Odd space							
			Growth, transformation,							
			and reformulation.							
			Own identity							
			Take on characteristic of							
			neighbouring spaces,							
			therefore having hybrid							
			identity, while still							
			remaining separate the states.							
Secondary data:	Space, Place And Id	dentity of the limen-space	states.	I.						
Philosophers	12. 1. 12. 1	1.5								
Architectural			and elements that make-up							
thinking			egardless of program and fu can have as profound an impa	아이 아이에게 맛있었다면 살아 아니는 아이를 보고 하나 사용하다 하는 유명한 아이 아름다는 것을 하나 하다.						
	The state of the s		rsally, in a threshold space, a							
		-	is part of the space they have	· ·						
	40		they an individual is part of							
	ambiguous cor									
	2. Arnold van Ger	nnep and Victor Turner on li	minality concludes to liminalit	y as in-between condition						
			n each must be theatrical en	ough to recognise that a						
	transition has o									
Themes and	The second secon	etween two fixed states	D							
findings		ates: the social, cultural or	nistoricai potential							
CRITERIA	Materiality Light quality: a	hundance or lack								
	4. Light quality: abundance or lack5. Physical objects in space									
			jects in space – establish hiera	archy						
			cultural, imagined, civic or con							
		mic architecture		(v. 1975) (v. 1975) (v. 1975)						
	9. Static vs. dynar									
		a hybrid identity in the tran	sitional space.							
	11. Blurring inside		*							
	12. Volume: high o	or low interior volume								
	13. Start point, mid-point and terminating point in route/journey									

Figure. 02. Above; Table 1: Findings summary and criteria for analysis.

(Author: 2018)



pilgrim has to move through another series of columns and steps (figure 3) to reach the next stage (figure 4). As the pilgrim ascends through the Doric and Ionic colonnade of the Propylaea, they have entered another zone of transition, but still remain separated from the sacred realm, although now removed from the profane world. The threshold into the portico that leads to the Acropolis, the pilgrim has now entered a zone of incorporation, where one is within the sacred realm of the gods.

The change in elevation though steps between the zones of separation and transition and between the zones of transition and incorporation are used to accentuate the threshold from the profane to the sacred space (figure 5). The pediment of the Propylaea building is stepped (figure 6), which acts as a marker to the transitional space, where these elements portray the zones of separation, transition, and incorporation (figure 7) that are included in order to enrich the spatial experience and to change the perception of the pilgrim before they enter the sacred space.

The concept of blurring is created in the Parthenon on the Acropolis through the use of columns (figure 6). Both the Doric and Ionic orders are utilized that creates in an ambiguous reading of the building. The Doric order was mainly used on mainland Greece, furthermore, it was typically used on the exterior of the building to symbolize masculinity (activities performed on the outside, such as fighting and building. On the other hand, the Ionic order was used is Asia Minor, it was used to represent a femininity (activities performed inside such as philosophising, cooking or other luxuries regarded as feminine), it was typically placed on the interior of buildings. The Parthenon keeps the Doric order on the exterior peristyle, but also uses it at the two-story peristyle in the 'cella' and four Ionic columns in the rear 'cella'. The irregular spacing of the Doric columns takes on the character of the Ionic columns, a spacing usually reserved for the Ionic. The combination of the columns illustrates how perceived use of architectural representation and symbolism can be dissociated and re-purpose

"Elements are withdrawn from their usual settings and combined with one another in a totally unique configuration" (Turner 1986: 105).

In conclusion, the Doric and Ionic (figure 8) columns in the Propylaea: the concept of blurring is introduced to create an ambiguous space as the combination of the different columns results in an ambiguous reading building. Furthermore, the Acropolis depicts visual access and protracted procession into a threshold that separates the experience of an individual from the outside (profane) and the (inside (sacred) world. The concept of layering is created through the ascension in elevation together with moving tough a series of thresholds.

APPLICATION OF HISTORIC KNOWLEDGE TO MODERN ARCHITECTURE:

Mill Owners' Association Building (1954) Le Corbusier

The Mills Owners' Association Building (1954) architectural style combines the repetitive rigidity of Villa Savoye with the curvilinear forms of Ronchamp. 'The rectilinear plan and grid expressed on the building's exterior stand in contrast to the interior spaces, which are characterized by convex and concave volumes. As one moves through the interstitial space, the intersection of curvilinear and orthogonal planes creates an experience of compression and release' (Archdaily: 2014). Therefore, the building in its architectural expression becomes the metaphor for liminality that captures the moment of transitioning between two dominant realms.

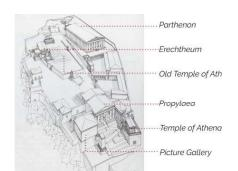


Fig. 03. Above; Entrance to the Acropolis though the winds of the



Fig. 04. Above; View of the Acropolis from the north west. The Clepsydra fountain is seen in the front.

Source: (Regueiro)

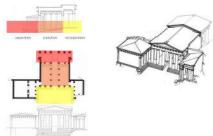
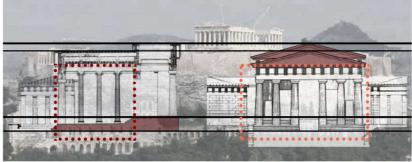
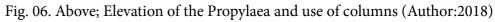


Fig. 05. Above; Liminal zones: Separation, Transition, incorporation in the plan of the Propylaea (Author:2018)







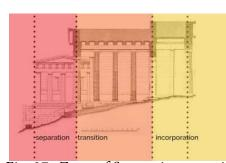


Fig. 07. Zone of Separation, transition and incorporation in the sec-




Fig. 08. Above; Doric and Ionic order in the Propylaea. (Author

20 b8 the building, similar to the route leading to the Propylaea. As a visitor to the building transitions between floors on the staircases, the visitor moves back and forth through the zone of separation (figure 10). The zone of transition or liminal state occurs once the individual have moved past the brieses-soleil façade into the next space. Within this space there is a blurring between the interior spaces of the office building and outside spaces of the city, including the main assembly room on the top floor. The blurring between the exterior and interior space in the Mills Owners' Association Building creates the experience in which the occupant might question whether they are inside or outside of the building, when in fact they are within both. This space read (figure 12) as neither inside nor outside, but becomes blurred though the spatial articulation. This is achieved through architectural elements such as wall, roof and volume. The use of natural elements such as vegetation (figure 11) further contributes to the blurring between inside and outside space.

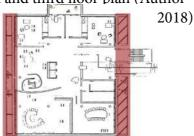
The postliminal state or zone of incorporation, are the thresholds that allow entry into the separate rooms (Figure 09 - blue), and have been designed as intimate

spaces (figure 12), as opposed to the zone of separation. In this building, the visitor is continually transitioning between these three zones, constantly blurring the threshold and occupation of the building. Through this use of threshold and transition, le Corbusier transforms a space of work and thus transforms the spatial experience of the worker. Through this understanding we see that the transition that takes place in the liminal stage is "not a mere acquisition of knowledge, but a change in being" (Turner 102). Correspondingly, in architectural space, the threshold functions to alter the consciousness of the occupant, so it is not merely an alteration of the space that is occurring.

Furthermore, though extending the atrium and seating walls (figure 13), the combination of a long seating space directly connected to the circulation space. There is a place of pause connected to a circulation route. The person sitting has its back to the atrium space, which also houses another movement route; therefore this creates a feeling of vulnerability for the person sitting. The movement route is accentuated with a series of frames that creates the idea of moving though thresholds. The east and the west facades (figure 10) of the building function as both enclosing and porous elements, depending on where the visitor is positioned, it can read as closed at times or open at times (figure 14). It is not until the assembly room The experience of Mill Owners' building never truly becomes separated or integrated, but these zones constantly occur within the transformative space of the building, due to the constant questioning whether they are inside or outside the building.



Fig. 09. Three liminal stages conceptually applied to the Mill Owner's building on ground, second and third floor plan (Author



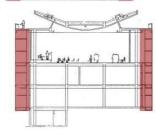


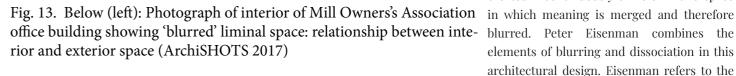
Fig. 10. Above: Mill Owners' Floor Plan and section, showing briese-soleil porous/enclosing elements (Author 2018).



Fig. 11 Above: Photograph of Briese-soleil facade of building



Fig. 12. Above: Photograph of interior of Mill Owner's Association office building, (Source: afasiaarchzine.com).







Memorial to the Murdered Jews of Europe completed in 2004

The Memorial to the Murdered Jews (figure 11) in Europe by Peter Eisenman is completed in 2004. The Holocaust Memorial is constructed of massive stone blocks (figure 12) arranged on a 19,000 square meter (204,440 square foot) plot of land between East and West Berlin. The 2,711 rectangular concrete slabs placed on a sloping stretch of land have similar lengths and widths, but various heights. Eisenman constructed the memorial though a layering of the three elements: the city grid, the typography op the site and a structured typography is memory of the deceased. He overlaid city grid to the open sites' typography and from the overlapping conditions, the monolithic concrete blocks was birthed, that created a continuously transformative space elements of blurring and dissociation in this architectural design. Eisenman refers to the slabs in the plural 'steale', which have been used as an ancient architectural tool to honour the dead. The use of material representation and symbolism contributes to the ambiguity of the liminal space. The pathway between the seas of concrete slabs creates a platform for the visitors to the memorial to voyage through the labyrinth. This is another tool used in Greek mythology to create a transformative experience for the visitor, which caused confusion and disorientation (Craven, 2018). "When designing physical spaces, we are also designing, or implicitly specifying distinct experiences, emotions and mental states. In fact, as architects we are operating in the human brain and nervous system as much as in the world of matter and physical construction. I dare to make this statement as science has established that environments change our brains, and those changes in turn alter our behaviour." (Pallasmaa)

To conclude this analysis it is found that the architect utilizes symbolism though materiality to create an ambiguous spatial



Fig. 15. Above: Photograph of Memorial to the Murdered Jews of Europe completed in 2004

experience constant uncertainty experience, furthermore, he of where they are within the uses Greek mythology of the process of transitioning though labyrinth to create a feeling of the building or object in the disorientation for the occupant liminal space.

The architect experimented with repetition of similar elements that has been articulated slightly different. This contributed to a state of blurring.

in the space.

It was the aim of the architect to create a sense of disorientation and loss for the user within the space. Eisenman also considered an alternative use of the material 'steale'. Typically it is used in memorial projects, and the material represents the dead, where the names of the deceased are engraved on the stone, but Eisenman, on the other hand, left the stones black, and placed the names underneath the stones. This alternative use amplifies the experience of disorientation and feeling lost in the concrete landscape.

space in each projects is of ambiguity, due to the "undefined" spatial quality. The individual moving though the transformative zone can




Fig. 16. Above: Photograph of 'Steale' - 2,711 rectangular concrete slabs placed on a sloping stretch of land.

dissolution and dissociation. The following section of the article assembles the discussion into table (figure 18) that guidelines for the practical application of the conceptual

theory on liminality in design as

well as selecting a site (figure 19).

CONTRIBUTION

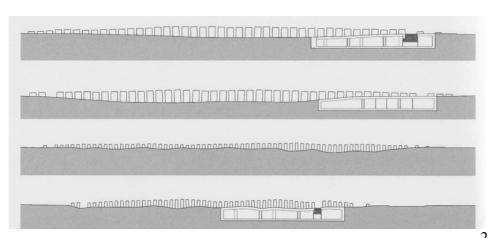
Application of liminal rites in the architectural discourse

In holistically combining the findings of the literature review, precedent studies the common themes that contribute to the spatial experience, the modes of architectural representation become evident. These common themes are has occurred. The character of developed into a set of design the in-between space between attributes placed into the main the two states is peculiar and categories of liminal rites, causes disorientation for the namely separation, transition integration and subcategories of blurring, layering,

CONCLUSION

Liminality is a state of a ritual process. In ritual liminality is an in-between condition that has a clear starting and terminating point that must be dramatic enough to mark that transition person experiencing that state. The in-between space has multiple readings, meaning it

Fig. 17. Left Memorial to the Murdered Jews, Sections (Source: Flickr)



CERSITEIT VAN PRETORIA VORE thing and at the same times another, therefore it is IBESITHI YA PRETORIA an ambiguous atmosphere. Anthropology gave deeper meaning to liminality by applying it to the understanding of cultural ceremonies and initiation of individuals in such communities. Therefore, liminality is seen as an approach to space making that has impact on the human experience and emotion towards a space in architecture. Sacred architecture has clear distinction between what is sacred and profane, as well as the combination of uncharacteristic elements into one space; prolonged procession into a threshold as well as creating build-up for the stages to come. Liminality in modern architecture expressed the power of materiality to express emotion of space, the alternative use of material, as well as contrasting geometry and lawyering of different grid types, allowing intangible to create the tangible elements in a liminal space. The design of a liminal space in architecture can be achieved through a series of processes applied at different scales, with different materials, and light quality.

> A critical element of state of liminality in architecture is that the product never has to be final, as it is hosts a state of flux and transition. The architecture can be ever-changing, it can become kinetic, it can become alive. Within this thinking of architecture to have the ability to represent a liminal experience, it gives power to the architect to create and express their own definition of something that previously has no definition. A liminal condition becomes much less of a static experience of spaces, and much more about the living, breathing movement of space, place and context.



which liminality occurs (Author: 2018) Fig 20: Below (left): Example of a liminal site

255 /

UNIVERSITEIT VAN PRETORIA UNIVERSITY OF PRETORIA YUNIBESITHI YA PRETORIA

LIST OF FIGURES:

- Fig. 01. Above; Conceptual composition of the in-between representation (Author, 2018).
- Fig. 02. Above; Table 1: Findings summary and criteria for analysis. (Author: 2018).
- Fig. 03. Above; Illustration of entrance to the Acropolis though the winds of the Propylaea (Rhodes)
- Fig. 04. Above; Illustration of the Acropolis from the north west. The Clepsydra fountain is seen in the front (Regueiro).
- Fig. 05. Above; Illustration of Zones of separation, transition, incorporation in the plan of the Propylaea (Author: 2018).
- Fig. 06. Above; Illustration of Emphasis on change in elevation in the Propylaea (Author:2018)
- Fig. 07. Zone of Separation, transition and incorporation in the section of the Propylaea (Author: 2018)
- Fig. 08. Above; Doric and Ionic order in the Propylaea (Author: 2018)
- Fig. 09. Three liminal stages conceptually applied to the Mill Owner's building on ground, second and third floor plan (Author 2018).
- Fig. 10. Above: Mill Owners' Floor Plan and section, showing briese-soleil porous/enclosing elements (Author 2018).
- Fig. 11 Above: Photograph of Briese-soleil facade of building capturing the porous quality of the facade (Flickr).
- Fig. 12. Above: Photograph of interior of Mill Owners's Association office building, (Source: afasiaarchzine.com).
- Fig. 13. Above (left): Photograph of interior of Mill Owners's Association office building showing 'blurred' liminal space: relationship between interior and exterior space (ArchisHOTS 2017)
- Fig. 14. Below (left): Photograph of interior of Mill Owners's Association office building showing reading of 'briese-soleil' of both open and closed quality (ArchiSHOTS 2017)
- Fig. 15. Above: Photograph of Memorial to the Murdered Jews of Europe completed in 2004
- Fig. 16. Above: Photograph of 'Steale' 2,711 rectangular concrete slabs placed on a sloping stretch of land.
- Fig. 17. Left Memorial to the Murdered Jews, Sections (Flickr)
- Fig. 18. Above: Table 2: Amalgamation of Liminal States, definition and architectural representation (Author: 2018)
- Fig. 19. Above (left): Table 3: Selecting a site in which liminality occurs (Author: 2018)
- Fig 20: Below (left): Example of a liminal site (Author: 2018)

REFERENCES

Arnold Van Gennep, The Rites De Passage (Chicago, IL: The University of Chicago Press, 1960)

Bloomer, K. (1977). Body, Memory, and Architecture. 1st ed. United States: Yale University Press, p.147.

Craven, J. (2018). A Look at Eisenman's Holocaust Memorial in Berlin. [online] ThoughtCo. Available at: https://www.thoughtco.com/the-berlin-holocaust-memorial-by-peter-eisenman-177928 [Accessed 24 Jul. 2018].

Foucault, M. (1984). "Des Espaces Autres" (Of Other Spaces: Utopias and Heterotopias). Architecture, Mouvement, Continuité, [online] 6(1), p.2. Available at: http://post.at.moma.org/sources/17/publications/210 [Accessed 19 Jul. 2018].

Victor Turner, Betwixt and Between: The Liminal Period in Rites De Passage (American Ethnological Society, 1964)

Reidelsheimer, T. (Director). (0). Andy Goldsworthy Rivers and Tides Working with Time 94 [Documentary]. United States of America: Mediopolis Films, Art and Design.

Sacred Places: Athenian Acropolis, Greece. (n.d.). Christopher L. C. E. Witcombe. Retrieved July, 2018, from http://witcombe.sbc.edu/sacredplaces/acropolis.html

Thomassen, B. (2006). Liminality. In A. Harrington, B. Marshall and H.-P. Müller (eds) Routledge Encyclopaedia of Social Theory (Vol. n/a, pp. 322-323). London: Routledge.

Thomassen, B. (2009). The Uses and Meanings of Liminality. International Political Anthropology . Retrieved January 10, 2012, from http://www.politicalanthropology.org

Thomassen, B. (2009). The Uses and Meanings of Liminality. International Political Anthropology, [online] 2(1), p.12. Available at: http://www.moodlevda.lt/moodle/pluginfile.php/2205/mod_resource/content/0/8%20Thomassen%20-%20 Uses%20and%20meanings%20of%20liminality.pdf [Accessed 18 Jul. 2018].

Thomas, P. (2010). Research Methodology and Design. 1st ed. [eBook] Tshwane: Unisa, p.297. Available at: http://uir.unisa.ac.za/.../05Chap%204 Research%20methodology%20and%20design.pdf [Accessed 27 Jul. 2018].

Tuan, Y. (2018). Space and Place The Perspective of Experience. 1st ed. London: University of Minnesota Press, p.6.

257 / 257 /

© University of Pretoria

•••

end